

FEMA Daily Operations Briefing Saturday, May 30, 2020 8:30 a.m. ET

National Current Operations & Monitoring



Significant Incidents or Threats:

- COVID-19
- Severe thunderstorms, heavy rain and flash flooding possible Pacific Northwest to Northern Intermountain
- Critical fire weather Central Great Basin & Southwest

Tropical Activity:

- Atlantic Disturbance 1 Medium (60%)
- Eastern Pacific Disturbance 1 High (70%)
- Central Pacific No new tropical cyclones are expected during the next five days

Declaration Activity:

- Amendment No. 1 to FEMA-4517-DR-WV
- Amendment No. 2 to FEMA-4538-DR-MS
- Amendment No. 3 to FEMA-4536-DR-MS
- Amendment No. 1 to FEMA-3525-EM-MI
- Amendment No. 2 to FEMA-3525-EM-MI

Tropical Outlook – Five Day





Central Pacific



Eastern Pacific

Disturbance 1 (as of 8:00 a.m. ET)

- Located just off the coasts of Guatemala and El Salvador
- Additional slow development is possible and it could still become a tropical depression during the next couple of days if it remains offshore
- Formation chance through 48 hours: Medium (60%)
- Formation chance through 5 days: High (70%)



Atlantic

Disturbance 1 (as of 8:10 a.m. ET)

- Located 500 miles ESE of Bermuda
- Some development is still possible through tonight, and it could become a short-lived subtropical depression while it moves NW over central Atlantic
- After that, further development is not expected Formation chance through 48 hours: Medium (60%)
- Formation chance through 5 days: Medium (60%)

Current Disturbances & 5 Day Cyclone Formation: 🗱 < 40% 🗱 40-60% 🗱 > 60% Tropical / Sub-Tropical Cyclone: Opepression | Storm | Hurricane | Storm | Hurricane | Remnants | Day 1-3 Current vind extent:

COVID-19 Update

<u>Situation:</u> FEMA and HHS continue leading the multiagency COVID-19 Response / Recovery efforts. 46,756 FEMA, DoD, HHS, VA, and CDC personnel deployed / activated; 2,949 (-12) FEMA employees deployed. Nationwide testing: 15,766,114 cumulative as of May 28.

Lifelines Impacts:

Health & Medical

AZ Salvation Army is partnering with AZ-based COVID-19 testing agencies for those experiencing homelessness

Safety and Security

 CA: San Diego County: 320 cruise ship members disembarked and returned to their country of origin; this is believed to be the last planned mass disembarkation of hospitality crew from cruise ships in the harbor

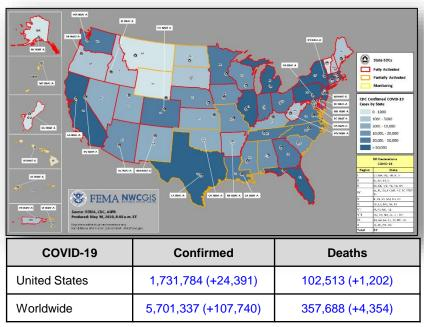
Food, Water, Shelter

- At least 18,500 COVID-19 positive cases have been connected to meatpacking facilities in at least 205 plants in 33 states
- PR: Emergency Food Assistance Program: 325,170 pounds of food boxes distributed; 404,431 pounds of food donated
- CA: approx. \$1.4 billion in benefits will be issued to approx. 3.8 million children who would have received school meals; Pandemic-Electronic Benefit Transfer cards were mailed to eligible children and approx. \$91 million in food purchased with these cards

<u>Response</u>

- NRCC Level I; Region IX RRCC Level I; Region III and VIII RRCCs at Level III; Region VII RRCC is rostered but the Region continues to support COVID-19 response from the JFO in Kansas City, MO; all remaining RRCCs at Level II
- 28 FEMA IMAT-A teams deployed (24 actual/ 4 virtual) to states/territories/tribal nations; LNOs deployed to 37 (21 actual / 16 virtual) states/territories/tribal nations
- 57 Major Disaster Declarations approved; All State / Territory EOCs activated

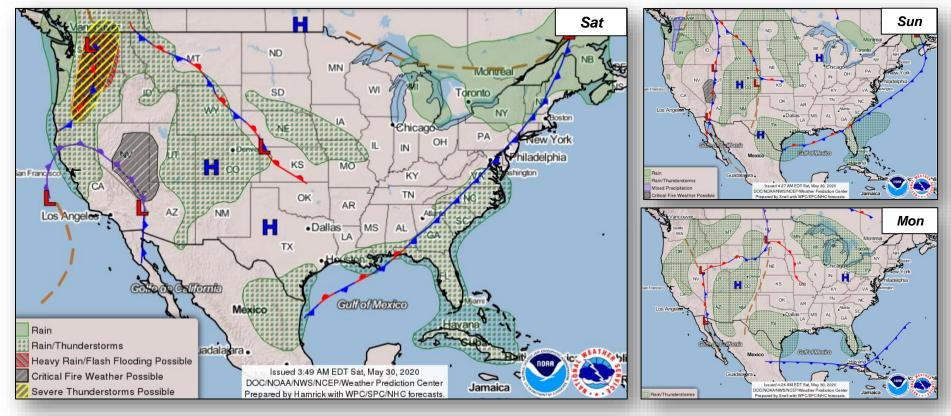




⁽FEMA SLB COVID-19, May 29)

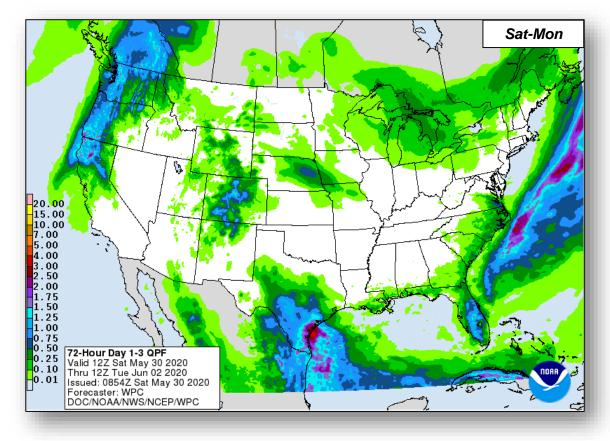
National Weather Forecast

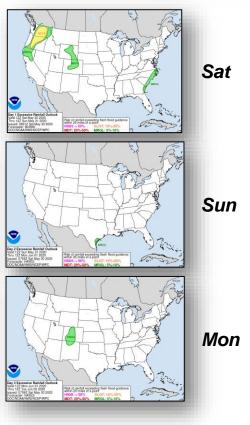




Precipitation & Excessive Rainfall

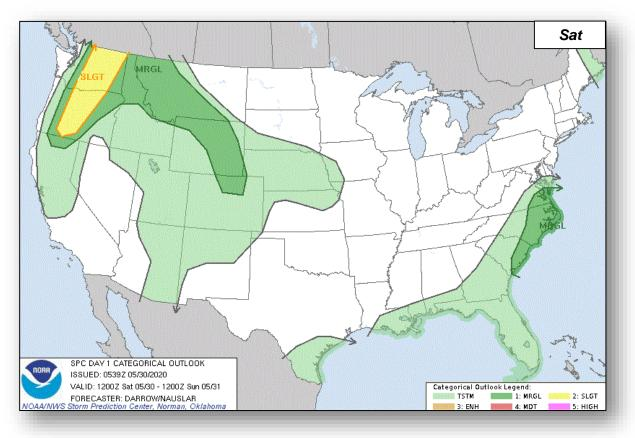


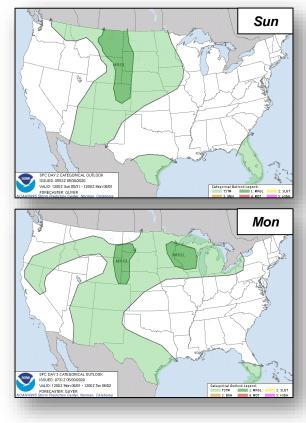




Severe Weather Outlook

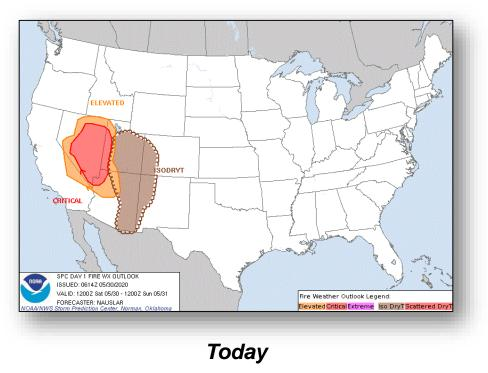


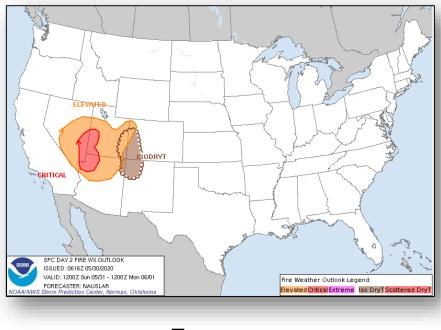




Fire Weather Outlook



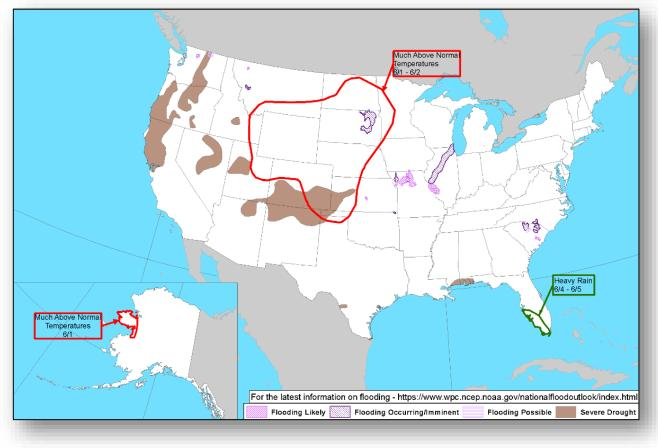




Tomorrow

Hazards Outlook – June 1 - 5

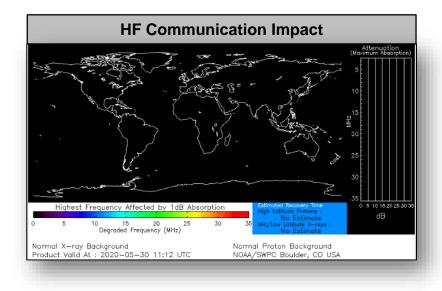




Space Weather



	Space Weather Activity	Geomagnetic Storms				
Past 24 Hours	None	None	None	None		
Next 24 Hours	None	None	None	None		
For further information on NOAA Space Weather Scales refer to: <u>http://www.swpc.noaa.gov/noaa-scales-explanation</u>						





Joint Preliminary Damage Assessments



Bagion State /	Front	IA/PA	Number of	Stort End			
Region	Location	Event	IAIFA	Requested	Complete	Start – End	
11/	IV AL	Severe Storms, Strong Winds, Tornadoes, and Hail Apr 19	IA	0	0	N/A	
IV			PA	10	0	5/15 – TBD	
N	V MI	MI Dam Breach, Severe Weather and Flooding May 16, and continuing	IA	5	0	5/26 – TBD	
V			PA	5	0	5/26 – TBD	
	VII MO	MO Severe Storms May 3-4	IA	0	0	N/A	
VII			PA	18	2	5/14 – TBD	

COVID-19 Declaration Requests in Process – 1



State / Tribe / Territory – Incident Description	Туре	IA	ΡΑ	НМ	Requested
Poarch Band of Creek Indians – COVID-19 Pandemic	DR	Х	Х		May 15

Declaration Requests in Process – 5

State / Tribe / Territory – Incident Description			PA	НМ	Requested
HI – Severe Storms and Flooding	DR		Х	Х	Apr 27
TX – Severe Storms, Straight-line Winds, and Tornadoes (Appeal)	DR		Х	Х	Apr 27
UT – Earthquake and Aftershocks	DR	Х	Х	X	May 15
ND – Flooding	DR		Х	Х	May 25
AL –Severe Storms, Tornadoes, Straight-line Winds and Flooding	DR		Х	Х	May 27

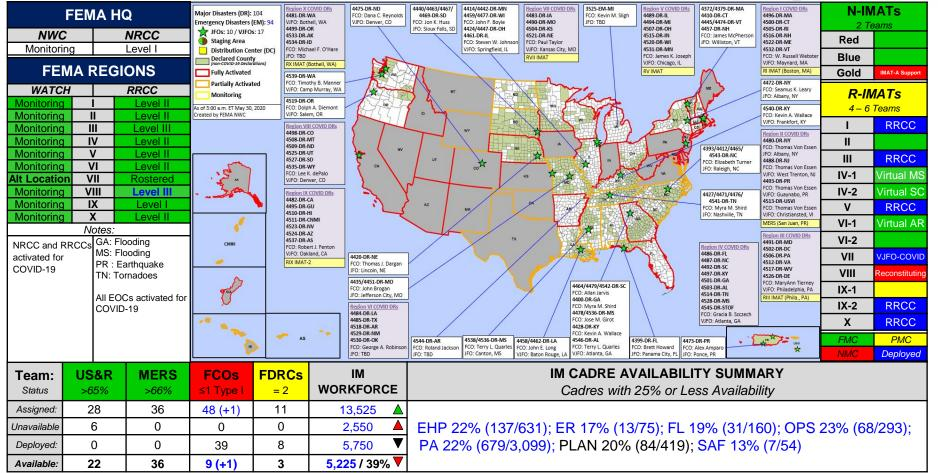
Declaration Amendments



Declaration	Number	Issued	Action
FEMA-4536-DR-MS	3	May 29	Adds 26 counties for Public Assistance
FEMA-4538-DR-MS	2	May 29	Adds one county for Public Assistance
FEMA-3525-EM-MI	1	May 27	FCO change
FEMA-3523-EM-MI	2	May 29	Adds one county for emergency protective measures (Category B), limited to direct Federal assistance under the Public Assistance program
FEMA-4517-DR-WV	1	May 29	Adds Individual Assistance limited to the Crisis Counseling Program statewide

FEMA Common Operating Picture







FEMA's mission is helping people before, during, and after disasters.

Click here to subscribe to this briefing.