

# **FEMA**

# **Daily Operations Briefing**

**Friday, July 3, 2020** 

8:30 a.m. ET

# National Current Operations & Monitoring



## **Significant Incidents or Threats:**

- Severe thunderstorms possible Northern Plains
- Heavy rain and flash flooding possible Mid-Atlantic to Northeast
- COVID-19

## **Tropical Activity:**

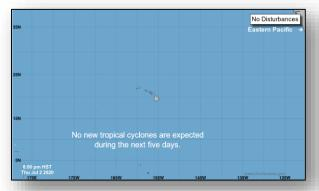
- Atlantic: No new tropical cyclones expected during the next five days
- Eastern Pacific: Disturbance 1 Low (30%); Disturbance 2 Medium (40%)
- Central Pacific: No new tropical cyclones expected during the next five days
- Western Pacific: No activity affecting U.S. interests

## **Declaration Activity:**

Major Disaster Declaration Request – Minnesota

# Tropical Outlook – Five Day









#### Central Pacific

## Eastern Pacific

## Atlantic

#### Disturbance 1 (as of 8:00 a.m. ET)

- · Located several hundred miles S of Manzanillo, Mexico
- Moving WNW at 10 mph
- Some gradual development possible through early next week
- Formation chance through 48 hours: Low (20%)
- Formation chance through 5 days: Low (30%)

#### Disturbance 2 (as of 8:00 a.m. ET)

- Forecast to form S of the coast of southern Mexico in a couple of days
- Moving WNW well south of the coast of southern Mexico
- Gradual development possible during the early and middle portions of next week
- Formation chance through 48 hrs.: Low ( near 0%)
- Formation chance through 5 days: Medium (40%)

# COVID-19 Update



<u>Situation:</u> FEMA and HHS continue to lead the COVID-19 Response / Recovery efforts. 31,908 (- 421) Federal employees deployed / activated; 2,346 (-26) FEMA employees deployed. Nationwide Testing: 35,457,589 cumulative (as of July 1).

Cases of COVID-19 continue to increase throughout the world

Confirmed Cases of COVID-19

United States: 2,679,230 (+54,357)

o Worldwide: 10,357,662 (+163,939)

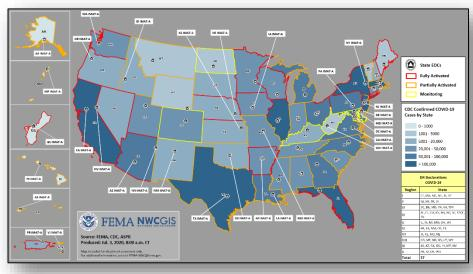
Deaths caused by COVID-19

United States: 128,024 (+725)

Worldwide: 508,055 (+4,188)

#### Response:

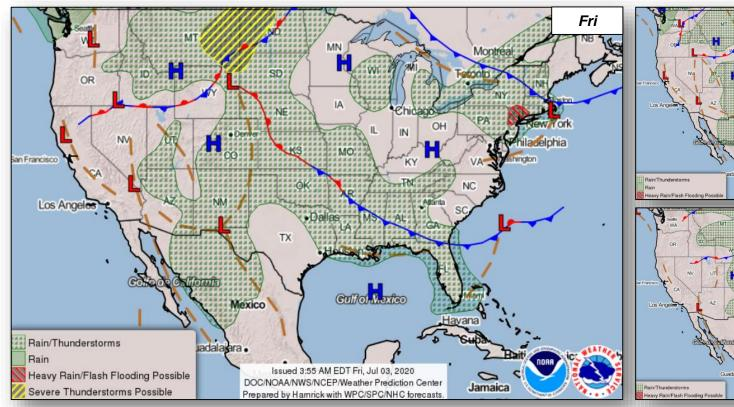
- NRCC at Level I
- · Regions II RRCC at Level II
- Regions I, III, VI, & X RRCCs at Level III
- Regions VII, VIII, & IX RRCCs are rostered
- Regions IV, VII, VIII, & IX COVID-19 response being worked from the Virtual JFO
- NWC, all RWCs, and MOCs are monitoring

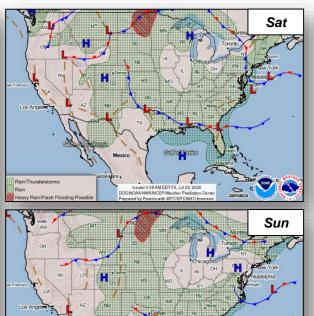


(FEMA COVID-19 SLB, July 2)

## National Weather Forecast







DOC/NOAA/NWS/NCEP/Weather Prediction Center

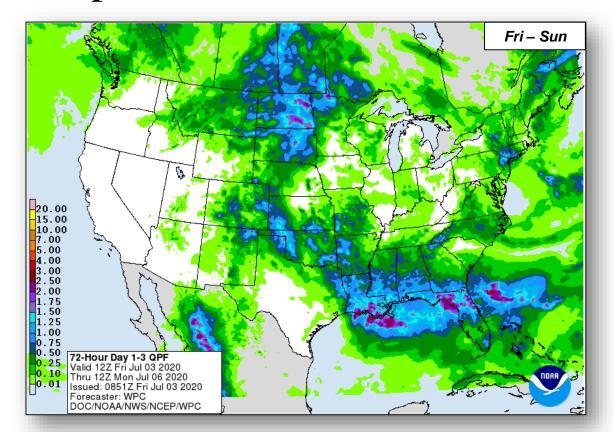
# Precipitation & Excessive Rainfall

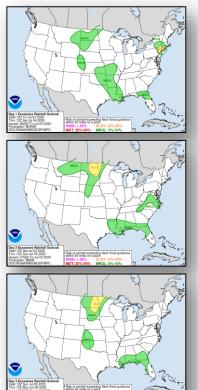


Fri

Sat

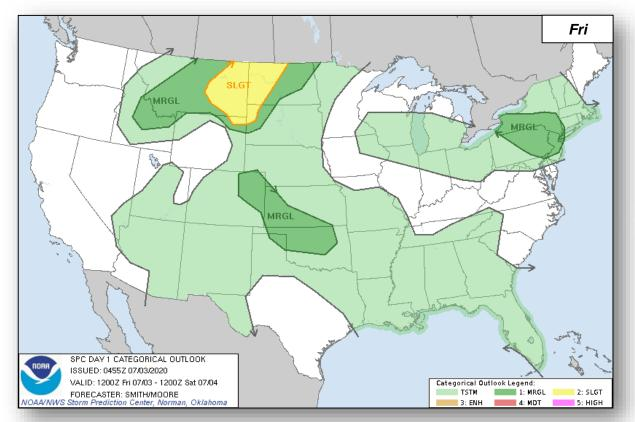
Sun

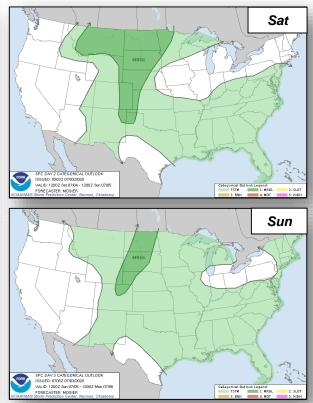




## Severe Weather Outlook

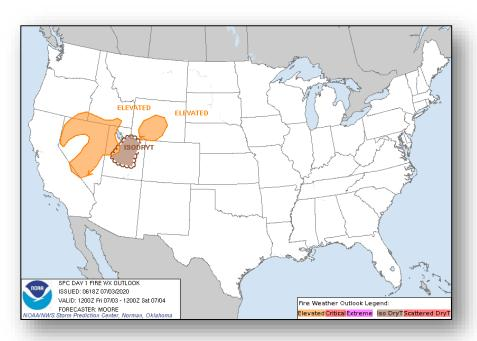


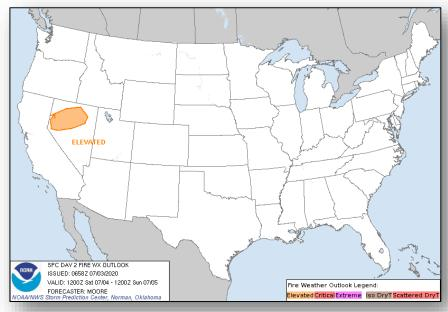




## Fire Weather Outlook



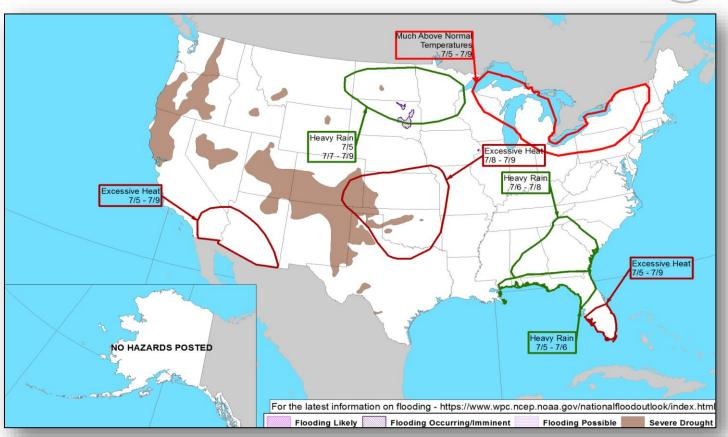




Today Tomorrow

## Hazards Outlook – Jul 5-9







# Space Weather



	Space Weather Activity	Geomagnetic Storms	Solar Radiation	Radio Blackouts	
Past 24 Hours	None	None	None	None	
Next 24 Hours	None	None	None	None	

For further information on NOAA Space Weather Scales refer to: http://www.swpc.noaa.gov/noaa-scales-explanation





# Wildfire Summary



Fire Name	FMAG#	Acres Burned	Percent Contained	Evacuations	Stru	Fatalities /			
(County, ST)	FWAG #			Evacuations	Threatened	Damaged	Destroyed	Injuries	
Big Horn Fire	5312-FM-AZ	118,710 (+340)	58%	<b>M</b> : 448 (-32)	<b>H:</b> 12,123	<b>H</b> : 0	<b>H</b> : 0	0/9	
(Pima County, AZ)	3312-1 WI-AZ			<b>V</b> : 0	<b>O</b> : 24	<b>O</b> : 0	<b>0</b> : 2		
Canal Fire	5317-FM-UT	69,178	20%	M: Lifted	<b>H</b> : 0	<b>H:</b> 2	<b>H:</b> 2	0/2	
(Millard County, UT)				<b>V</b> : 0	<b>O</b> : 0	<b>O</b> : 12	<b>O</b> : 32	0/3	

Evacuations: M = Mandatory / V = Voluntary

Structures: H = Homes and Mixed Commercial/Residential / O = Nonresidential Commercial/Other Minor Structures

# Joint Preliminary Damage Assessments



Dagian		State /	Front	IA/PA	Number of	Ctout Food		
	Region	Location	Event Event		Requested	Complete	Start – End	
	IV MS	Tropical Storm Cristobal	IA	0	0	N/A		
		IVIS	Jun 7-8	PA	3	3 (+2)	6/23 <b>– 7/2</b>	

## **Declaration Request**

**Declaration:** Major Disaster – Minnesota

Requested: July 2, 2020

**Incident:** Fire damage as a result of civil unrest

Incident Period: May 27 – June 3, 2020

Includes:

• **PA:** 1 county

Hazard Mitigation: Statewide







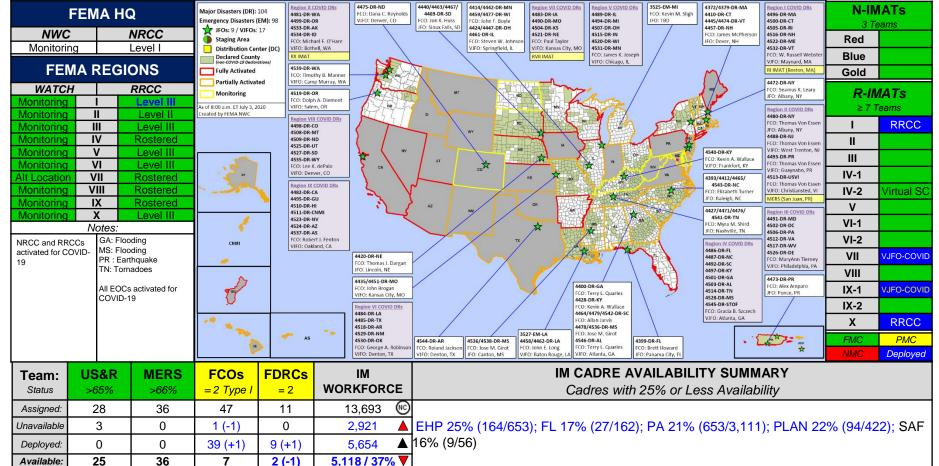
# Declaration Requests in Process – 12



State / Tribe / Territory – Incident Description	Туре	IA	PA	НМ	Requested
HI – Severe Storms and Flooding	DR		Х	Х	Apr 27
UT – Earthquake and Aftershocks	DR	Χ	Х	Х	May 15
Poarch Band of Creek Indians – COVID-19 Pandemic	DR	Х	Х		May 15
ND – Flooding	DR		Х	Х	May 25
AL – Severe Storms, Tornadoes, Straight-line Winds, and Flooding	DR		Х	Х	May 27
TN – Severe Storms, Straight-line Winds, and Flooding	DR		Х	Х	Jun 2
MS – Severe Storms, Tornadoes, Straight-line Winds, and Flooding	DR		Х	Х	Jun 4
AL – Severe Storms, Straight-line Winds, and Tornadoes	DR		Х	Х	Jun 8
AR – Severe Storm and Straight-line Winds	DR		Х	Х	Jun 10
MI – Severe Storms and Flooding	DR	Х	Х	Х	Jun 15
MO – Severe Storms, Tornadoes, Straight-line Winds, and Flooding	DR		Х	Х	Jun 16
MN – Fire Damage as a result of Civil Unrest	DR		X	X	Jul 2

# FEMA Common Operating Picture







# FEMA's mission is helping people before, during, and after disasters.