

## **FEMA**

## **Daily Operations Briefing**

Wednesday, July 22, 2020

8:30 a.m. ET

### National Current Operations & Monitoring



#### **Significant Incidents or Threats:**

- Earthquake/Tsunami Perryville, AK
- Severe Thunderstorms, Heavy Rain, Flash Flooding Ohio Valley, Central Appalachians, and Mid-Atlantic
- Critical Fire Weather and Isolated Dry Thunderstorms Central Great Basin
- COVID-19

#### **Tropical Activity:**

- Atlantic:
  - Disturbance 1: Medium (50%)
  - Tropical Depression Seven
- Eastern Pacific:
  - Disturbance 1: Low (20%)
  - Tropical Storm Douglas
- Central Pacific: Tropical cyclone activity is not expected during the next 48 hours
- Western Pacific: No activity affecting U.S. interests

**Declaration Activity:** FMAG – NV

### Earthquake/Tsunami— Alaska

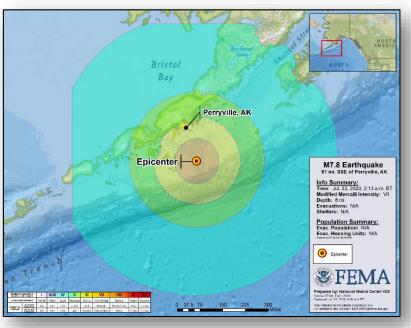


#### Earthquake - Alaska

- At 2:19 a.m. ET on July 22, a magnitude 7.8 earthquake occurred 61 miles SSE of Perryville, AK, (pop. 113) at a depth of 8 miles; felt as a MMI of VII
- Green PAGER was issued, indicating a low likelihood of casualties or damage
- Tsunami generated; a 0.8 foot wave was detected at Sand Point,
   AK. Tsunami Warning was cancelled at 4:23 a.m. ET
- 12 aftershocks reported; additional Green PAGERs were issued for M6.1 and M5.8 aftershocks
- No impacts reported

#### Response:

- AK EOC at Full Activation (COVID-19); monitoring and coordinating with local jurisdictions
- Region X RRCC activated to Level III for COVID-19
- NWC, Region IX, and Region X RWCs are monitoring
- No request for FEMA assistance



#### Rock Farm Fire – NV



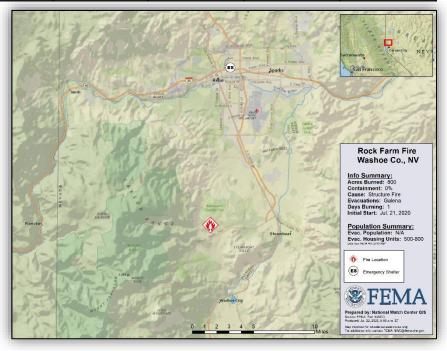
Fire Name	FMAG #	Acres Burned	Percent Contained	Evacuations	Struc	Fatalities /		
(County, ST)					Threatened	Damaged	Destroyed	Injuries
Rock Farm Fire (Washoe County, NV)	XXXX-FM-NV	800	0%	M: 500-800 V: 0	H: 1,000 O: 0	H: 0 O: 0	H: 0 O: 0	0/0

#### **Current Situation:**

Fire began July 21 and is burning on state and private land.
The fire is also threatening homes in and around Galena,
NV, 12 miles south of Reno, Highways 580/395/431, high
voltage powerlines, and Steamboat Creek Subdivision

#### Response:

- FMAG approved July 21
- NV EOC at Full Activation (COVID-19)
- NWC & Region IX continue to monitor



### Tropical Outlook – Atlantic

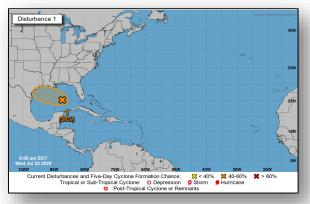
#### **Disturbance 1** (as of 8:00 a.m. ET)

- Located over the eastern Gulf of Mexico
- Expected to move WNW over the central Gulf today, and reach the northwestern Gulf on Thursday and Friday
- Formation chance through 48 hours: Medium (40%)
- Formation chance through 5 days: Medium (50%)

#### **Tropical Depression Seven** (Advisory #3 as of 5:00 a.m. ET)

- 1,285 miles E of the Southern Windward Islands
- Moving WNW at 12 mph
- Maximum sustained winds 35 mph
- Expected to become a tropical storm today







### Tropical Outlook – Eastern Pacific

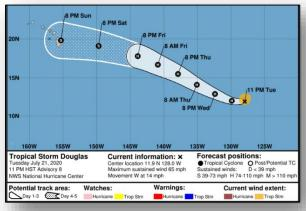
#### Tropical Storm Douglas (Advisory #8 as of 5:00 a.m. ET)

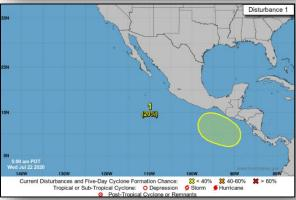
- 1,875 miles ESE of Hilo, HI
- Moving W at 14 mph
- · Maximum sustained winds 65 mph
- Strengthening is forecast during the next couple of days
- Expected to become a hurricane today

#### **Disturbance 1** (as of 8:00 a.m. ET)

- Located S of the southern coast of Mexico
- Gradual development will be possible over the weekend
- Formation chance through 48 hours: Low (near 0%)
- Formation chance through 5 days: Low (20%)

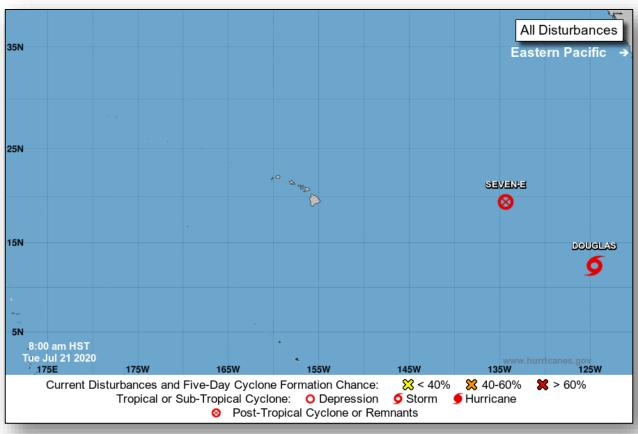






### Tropical Outlook – Central Pacific





### COVID-19 Update



**Situation:** Upward trajectory in COVID-19 case count continues across 34 (-4) states, with 11 (+4) states in a plateau status. 30,243 (+23) Federal employees deployed / activated; 2,239 (-39) FEMA employees deployed.

Nationwide Testing: 48,603,115 (+1,289,198) cumulative (as of July 21)

COVID-19 positive cases continue to increase globally (CDC COVID-19 Response Update as of July 21)

Confirmed Cases of COVID-19

United States: 3,819,139 (+57,777)

o Worldwide: 14,348,858 (+229,780)

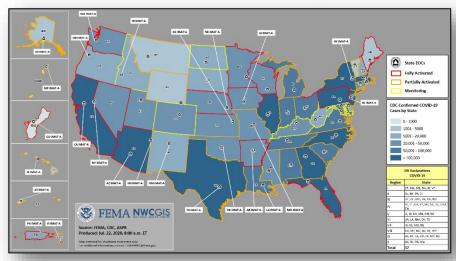
Deaths caused by COVID-19

United States: 140,630 (+473)

o Worldwide: 603,691 (+5,111)

#### Response:

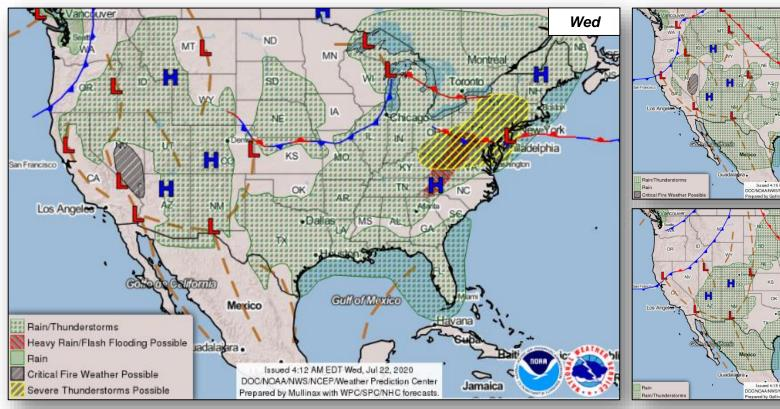
- NRCC at Level I
- Regions I, II, III, V, VI, & X RRCCs at Level III
- Regions IV, VII, VIII, & IX RRCCs are rostered
- Regions VII & IX COVID-19 response being worked from the Virtual JFO
- · NWC, all RWCs, and MOCs are monitoring

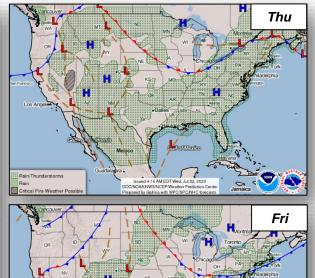


(COVID-19 SLB, July 21)

### National Weather Forecast



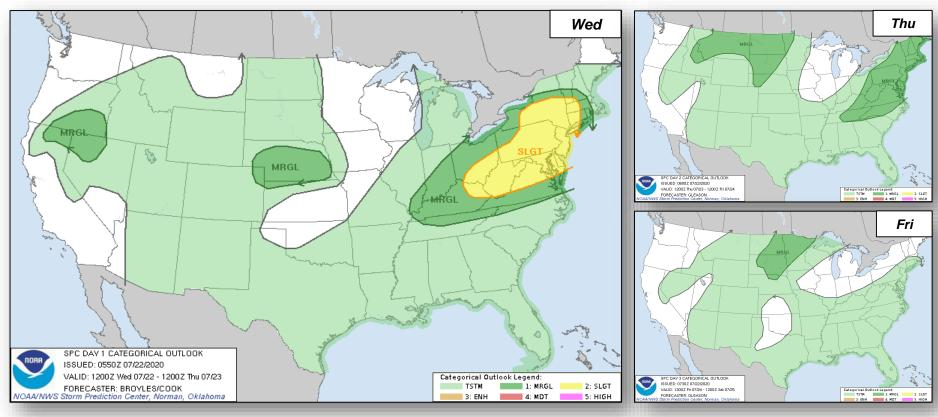






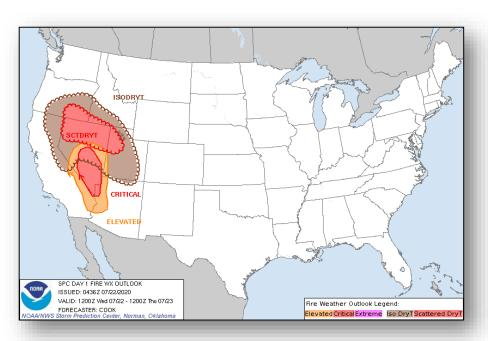
### Severe Weather Outlook

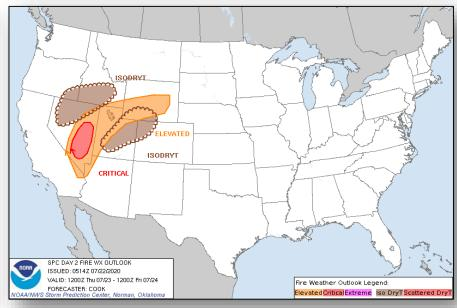




### Fire Weather Outlook







Today Tomorrow

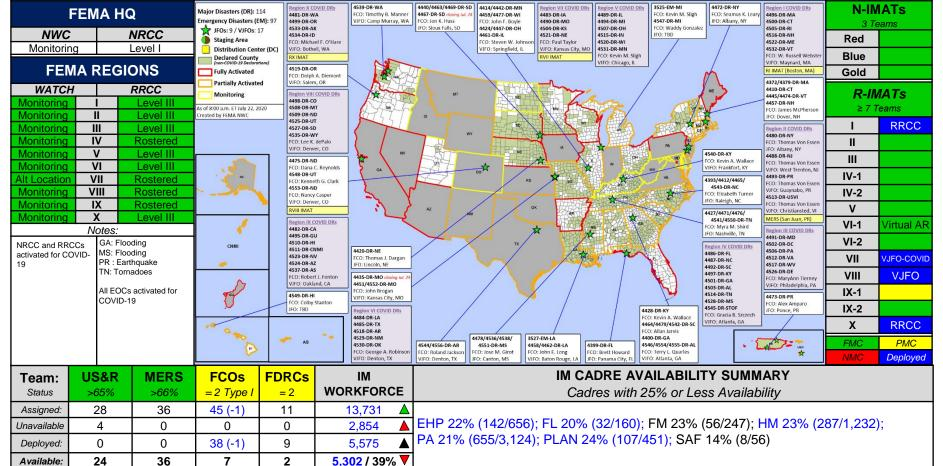
### Declaration Requests in Process – 3



State / Tribe / Territory – Incident Description	Туре	IA	РА	НМ	Requested
Poarch Band of Creek Indians – COVID-19 Pandemic	DR	Х	Х		May 15
MS – Tropical Storm Cristobal	DR		Х	Х	Jul 7
LA – Severe Storm and Tornadoes	DR		Х	Х	Jul 10

### FEMA Common Operating Picture







# FEMA's mission is helping people before, during, and after disasters.