

# FEMA Daily Operations Briefing Wednesday, August 12, 2020 8:30 a.m. ET

# National Current Operation



#### Significant Incidents or Threats:

- Derecho Midwest
- Severe thunderstorms possible Northern and Central Plains
- Heavy rain and flash flooding possible Southern/Central Appalachians to Mid-Atlantic; Lower Mississippi Valley
- Critical fire weather Central Great Basin
- COVID-19

#### **Tropical Activity:**

- Atlantic: Tropical Depression Eleven
- Eastern Pacific:
  - Tropical Cyclone Elida (CAT 1)
  - Disturbance 1: High (90%)
  - Disturbance 2: High (90%)
  - Disturbance 3: Medium (60%)
  - Disturbance 4: Low (30%)
- Central Pacific: see Disturbances 1 and 4 in the Eastern Pacific Basin
- Western Pacific: No activity affecting U.S. interests

#### Declaration Activity: None

# Derecho – Midwest



<u>Situation:</u> On August 10, severe thunderstorms with long track damaging winds (derecho) impacted the Midwest, causing widespread power outages across FEMA Regions V and VII. Power restoration & damage assessments continue.

#### Lifeline Impacts:

#### Safety and Security

- Fatalities: IA 2, MO -1 (Region VII Incident Report as of Aug 12)
- Injuries: IA 50; IL 5 unconfirmed

*Food, Water, Shelter*: IA: at least 65 occupants in local shelters (hotels and shelters) across multiple counties

<u>Heath and Medical</u>: Patients & residents of some long-term care facilities are being moved due to power outages & shortages of transportation assets; several facilities running on back-up power

#### <u>Energy</u>

- Customers without power (as of 6:30 a.m. ET, DOE Eagle-I)
  - Region V: IL: 256k (4%) (peak 757k); IN: 21k (<1%) (peak 147k); MI: 10k (<1%) (peak 51k)</li>
  - Region VII: IA: 339k (23%) (peak 491k); MO: 7.5k (0.3%) (peak 87k)
- Duane Arnold Energy Center in Palo, IA: off site power restored, returned to normal operations

<u>Communications</u>: IA: State has COWs/COLTs support; widespread damage to emergency communications system across all storm-affected counties; over 22 transmission towers were impacted

Transportation: IA: 5 US highways closed due to debris; no major interstate closures

#### State / Local Response:

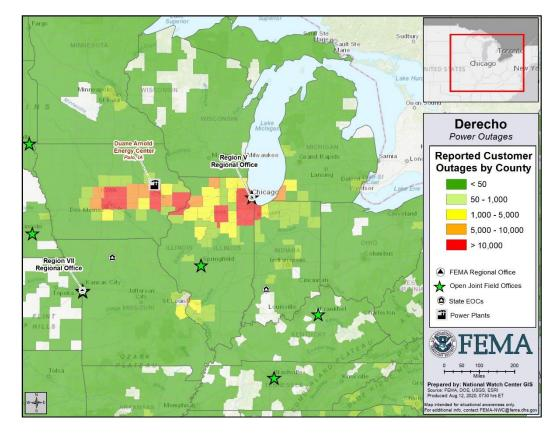
- Region V
  - IL EOC: Normal Operations
  - IN, MI EOCs: Partial Activation (COVID-19)
  - OH, WI EOCs: Full Activation (COVID-19)
- Region VII
  - IA and MO EOCs: Partial Activation (COVID-19)
  - NE EOC: Full Activation (COVID-19)
  - IA Governor declared a state of emergency

#### Federal Response:

- Region V RRCC Level III (COVID-19); RWC is monitoring
- Region VII RWC Enhanced Watch (day shift) w/ ESFs 2, 12, 14 & 15
- FEMA NWC is monitoring
- No requests for FEMA assistance

### Derecho – Midwest



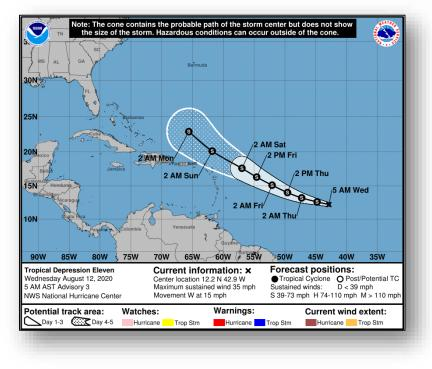


# Tropical Outlook – Atlantic



#### Tropical Depression Eleven (Advisory #3 as of 5:00 a.m. ET)

- 1,405 miles ESE of the northern Leeward Islands
- Moving W at 15 mph
- Maximum sustained winds 35 mph
- · Expected to become a tropical storm later today




# Tropical Outlook – Eastern Pacific



#### Hurricane Elida (CAT 1) (Advisory #14 as of 5:00 a.m. ET)

- 495 miles W of the southern tip of Baja California, Mexico
- Moving WNW at 13 mph
- Maximum sustained winds 75 mph
- Rapid weakening is expected during the next day or so; expected to weaken to a tropical storm today and degenerate to a remnant low on Thursday
- Hurricane force winds extend 15 miles; tropical storm force winds extend 60 miles



# Tropical Outlook – Eastern Pacific



#### Disturbance 1 (as of 8:00 a.m. ET)

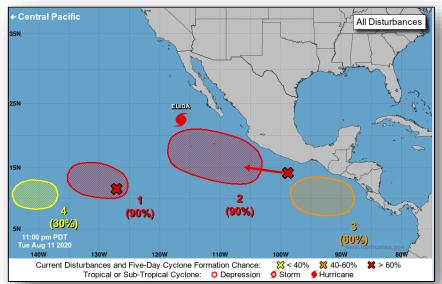
- 1,400 miles SW of the southern tip of the Baja California peninsula, Mexico
- Tropical depression is likely to form within the next couple of days
- Formation chance through 48 hours: High (70%)
- Formation chance through 5 days: High (90%)

#### Disturbance 2 (as of 8:00 a.m. ET)

- Extends from just west of the Gulf of Tehuantepec southwest for several hundred miles
- Likely to become a tropical depression by late this week
- Formation chance through 48 hours: Medium (60%)
- Formation chance through 5 days: High (90%)

#### Disturbance 3 (as of 8:00 a.m. ET)

- Expected to form in a few days over the far eastern portion of the basin to the south of the coast of Central America
- Tropical depression could form this weekend
- Formation chance through 48 hours: Low (near 0%)
- Formation chance through 5 days: Medium (60%)



#### Disturbance 4 (as of 8:00 a.m. ET)

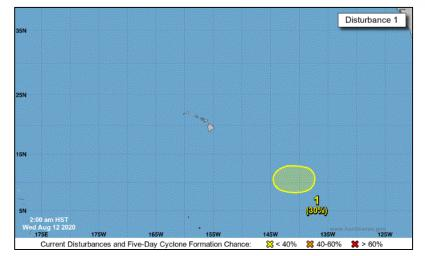
- Forecast to form over the far western portions of the Eastern Pacific basin within the next couple of days
- Moving slowly west toward the Central Pacific basin
- Formation chance through 48 hours: Low (near 0%)
- Formation chance through 5 days: Low (30%)

# Tropical Outlook – Central Pacific



**Disturbance 1** (as of 8:00 a.m. ET) See Disturbance 4 in the Eastern Pacific Basin

- Forecast to form 1,300 miles ESE of Hilo, HI
- Moving slowly west toward the Central Pacific basin during the next several days



# COVID-19 Update



Situation: Upward trajectory in COVID-19 case count continues across 5 (-1) states, with 2 (+1) states in a plateau status, and 49 states on a downward trajectory. 24,916 (-1,015) Federal employees deployed / activated; 2,074 (-10) FEMA employees deployed.

Nationwide Testing: 66,824,014 (+1,067,707) cumulative as of Aug 11

COVID-19 positive cases continue to increase globally

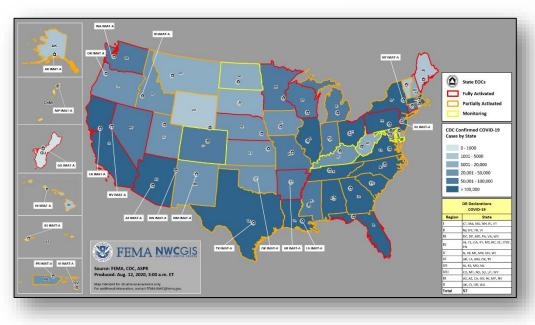
(CDC COVID-19 update as of Aug 11)

Confirmed Cases of COVID-19

- United States: 5,064,171 (+40,522)
- Worldwide: 19,936,210 (+216,033)
- Deaths caused by COVID-19
  - o United States: 162,407 (+565)
  - o Worldwide: 733,499 (+4,268)

#### Response:

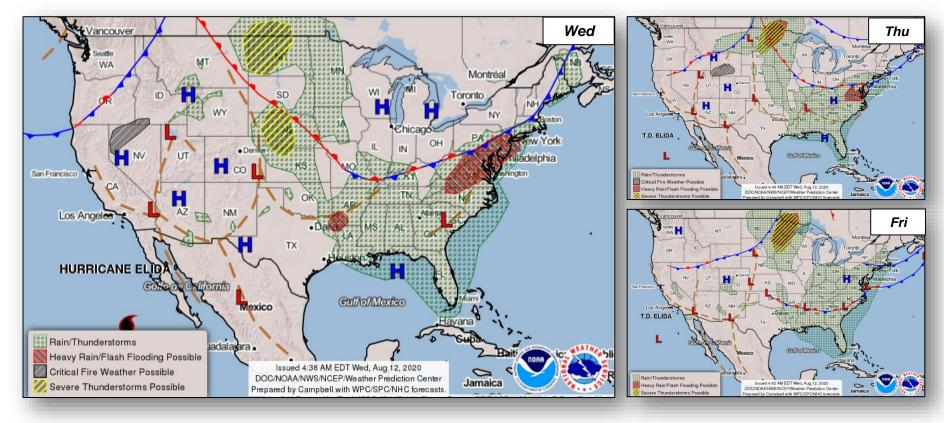
- NRCC at Level I
- Regions I, II, III, V, VI, & X RRCCs at Level III
- Regions IV, VII, VIII, & IX RRCCs are rostered
- Regions VII, VIII & IX COVID-19 response being worked from the Virtual JFO
- NWC, all RWCs, and MOCs are monitoring



(COVID-19 SLB, Aug 11)

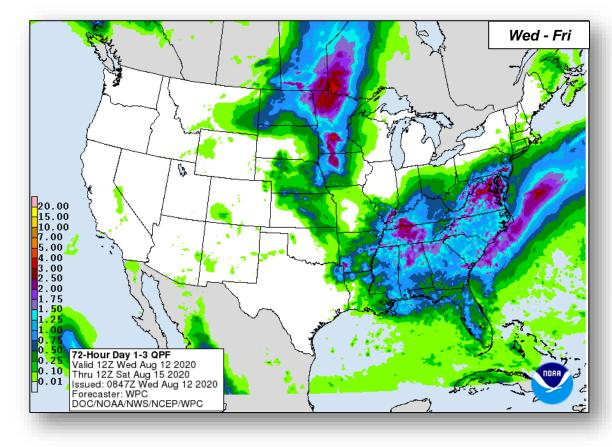
# National Weather Forecast

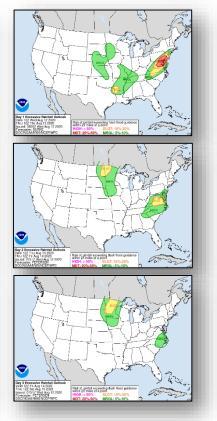




# Precipitation & Excessive Rainfall







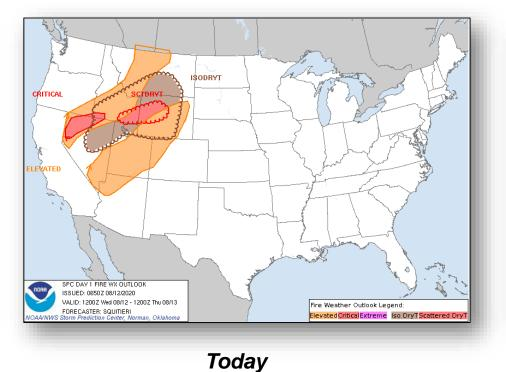
#### Wed

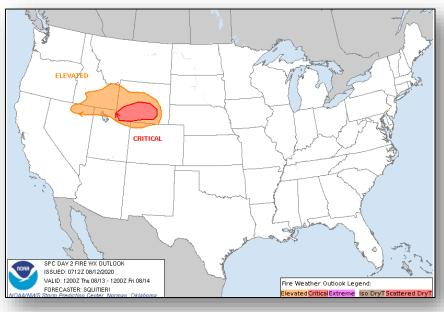
Thu

Fri

# Fire Weather Outlook



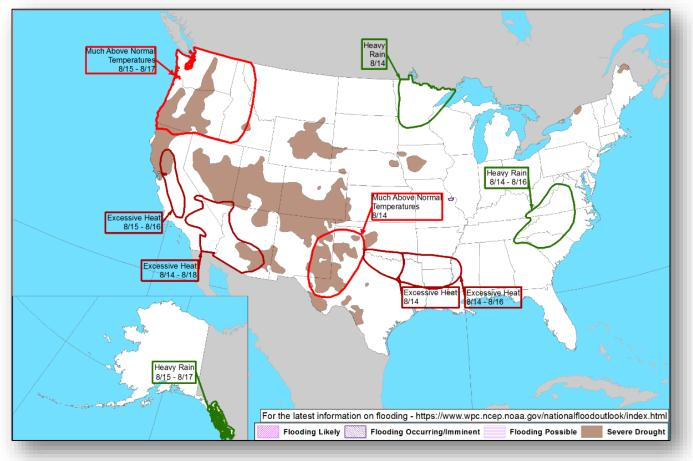




**Tomorrow** 

# Hazards Outlook – Aug 14-18





# Joint Preliminary Damage Assessments



Region	State / Location	Event	IA/PA	Number o	Stort End	
				Requested	Complete	Start – End
Ш	PR	Tropical Storm Isaias July 27, 2020 and continuing	IA	5	1	8/5 – TBD
			PA	3	2	8/5 – TBD
VI	тх	Hurricane Hanna July 25, 2020 and continuing	IA	6	0	7/29 – TBD
			PA	6	0	7/29 – TBD

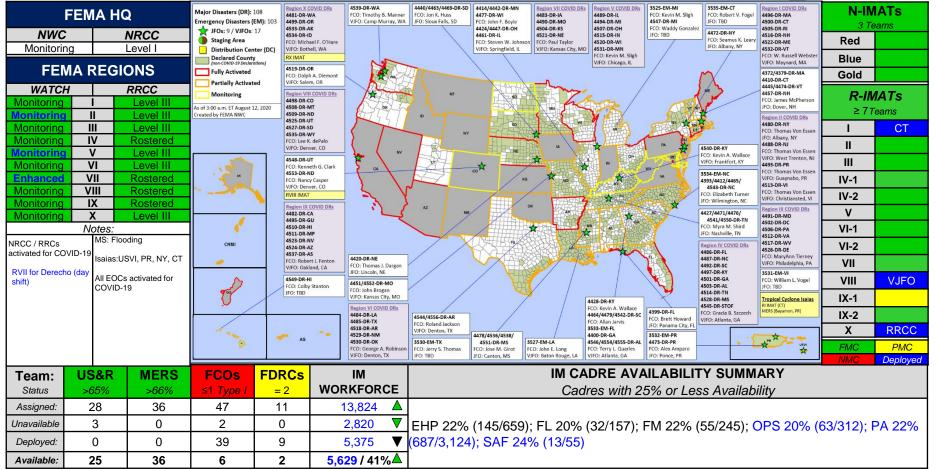
# Declaration Requests in Process – 3



State / Tribe / Territory – Incident Description	Туре	IA	ΡΑ	НМ	Requested
Poarch Band of Creek Indians – COVID-19 Pandemic		Х	Х		May 15
LA – Severe Storm and Tornadoes	DR		Х	Х	Jul 10
MN – Fire due to civil unrest (Appeal)	DR		Х	Х	Aug 7

# FEMA Common Operating Picture









# FEMA's mission is helping people before, during, and after disasters.

Click <u>here</u> to subscribe to this briefing <u>FEMA.GOV</u>