

FEMA Daily Operations Briefing Wednesday, August 19, 2020 8:30 a.m. ET

National Current Operations and Monitoring **W** FEMA

Significant Incidents or Threats:

- Isolated to Scattered Dry Thunderstorms Central Great Basin to Northern Plains
- Critical Fire Weather Northern California and Central Great Basin
- Industrial Fire TX
- Earthquake CA
- COVID-19

Tropical Activity:

- Atlantic:
 - Disturbance 1: High (80%)
 - Disturbance 2: High (90%)
 - Disturbance 3: Low (20%)
- Eastern Pacific:
 - Tropical Cyclone Genevieve (CAT 3)
 - Disturbance 1: Medium (50%)
- Central Pacific:
 - Disturbance 1: Low (10%)
- Western Pacific: No activity affecting U.S. interests

Declaration Activity: FMAG approved - CA

Tropical Outlook – Atlantic



Disturbance 1 (as of 8:00 a.m. ET)

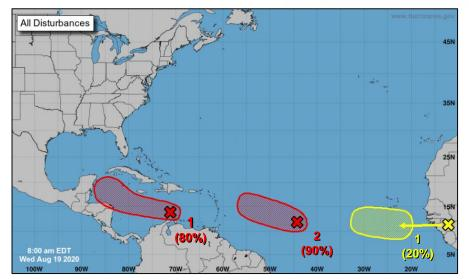
- Located over the eastern Caribbean Sea
- Moving W at 20 mph
- Conditions could become more conducive for the development of a tropical depression later this week
- Formation chance through 48 hours: Medium (40%)
- Formation chance through 5 days: High (80%)

Disturbance 2 (as of 8:00 a.m. ET)

- 1,000 miles E of the Lesser Antilles
- Moving W to WNW at 15-20 mph
- Tropical depression likely to form within the next two days
- Formation chance through 48 hours: High (90%)
- Formation chance through 5 days: High (90%)

Disturbance 3 (as of 8:00 a.m. ET)

- Large area of showers located over Guinea, Africa
- Moving W to WNW at 15-20 mph
- Conditions marginally conducive for development
- Formation chance through 48 hours: Low (near 0%)
- Formation chance through 5 days: Low (20%)



Tropical Outlook – Eastern Pacific



<u>Tropical Cyclone Genevieve</u> (CAT 3) (Advisory #12 as of 5:00 a.m. ET)

- 190 miles S of the southern tip of Baja, California
- Moving NNW at 10 mph
- Maximum sustained winds 115 mph
- Little change of strength is expected today followed by some weakening
- Hurricane force winds extend 35 miles
- Tropical-storm-force winds extend outward up to 140 miles

Disturbance 1 (as of 8:00 a.m. ET)

- Expected to form later this week several hundred miles W of the southwestern coast of Mexico
- Conditions appear favorable for some development over the weekend
- Formation chance through 48 hours: Low (near 0%)
- Formation chance through 5 days: Medium (50%)





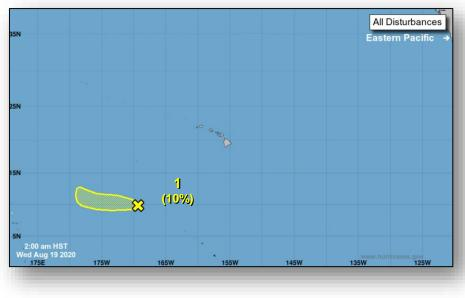
Current Disturbances & 5 Day Cyclone Formation: 💸 < 40% 🗱 40-60% 🗱 > 60% Tropical / Sub-Tropical Cyclone: Opepression | Storm | Hurricane | Potential track area: | Watches: | Warnings: | Current wind extent: | Current wind ex

Tropical Outlook – Central Pacific



Disturbance 1 (as of 8:00 a.m. ET)

- 1,120 miles SW of Honolulu, HI
- Conditions are not expected to be conducive for development
- Formation chance through 48 hours: Low (near 0%)
- Formation chance through 5 days: Low (10%)



	Potential track area:	Watches:	Warnings:	Current wind extent:
Tropical / Sub-Tropical Cyclone: 🔿 Depression ダ Storm 🝠 Hurricane 🗞 Post-Tropical Cyclone / Remnants	Day 1-3 💽 Day 4-5	Hurricane Trop Stm	Hurricane Trop Stm	Hurricane Trop Stm

Industrial Warehouse Fire – Grand Prairie, TX

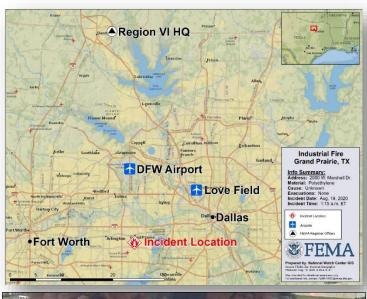


Current Situation:

- Industrial fire at the Poly-America Building reported at Aug 19, 2:00 a.m. ET near Grand Prairie, TX (pop.195k)
- Facility burning polyethylene which is used to produce plastic bags
- The Emergency Manager from Grand Prairie County Fire Dept. requested an IMAAC activation
- Media reporting voluntary evacuations in effect for vicinity of Grand Prairie, TX
- Primary hazard of plume is inhalation of soot and particulates causing general irritations
- Grand Prairie County Fire Dept. is on scene and handled at the local county level
- Though the fire was reported to be threatening utility poles that may affect power to surrounding areas
- Currently there no reports of injuries

Response:

- Region VI RRCC at Level III
- TX EOC at Partial Activation (COVID-19)
- FEMA NWC requested IMAAC Activation on behalf of Grand Prairie County Fire Dept.
- Region VI RWC and NWC continue to monitor





COVID-19 Update



Situation: Upward trajectory in COVID-19 case count continues across 8 (+1) states, with 2 (-2) states in a plateau status, and 46 (+1) states on a downward trajectory. 22,614 (-1,185) Federal employees deployed / activated; 1,986 FEMA employees deployed.

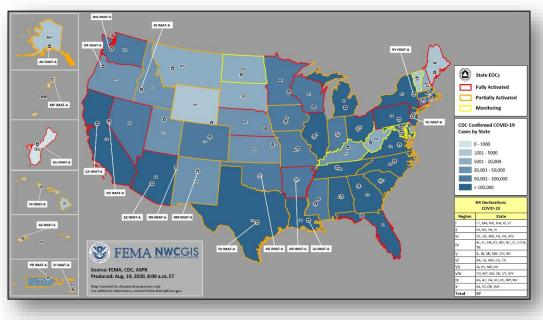
Nationwide Testing: 73,563,539 (+753,161) cumulative as of Aug 18

COVID-19 positive cases continue to increase globally (CDC COVID-19 update as of Aug 18)

- Confirmed Cases of COVID-19
 - o United States: 5,422,242 (+40,117)
 - o Worldwide: 21,549,917
- Deaths caused by COVID-19
 - o United States: 169,870 (+520)
 - o Worldwide: 767,158

Response:

- NRCC at Level I
- Regions I, II, III, V, VI, VII, & X RRCCs at Level III
- Regions IV, VIII, & IX RRCCs are rostered
- Regions VII, VIII & IX COVID-19 response being worked from the Virtual JFO
- NWC, all RWCs, and MOCs are monitoring



Carmel Fire– CA



Fire Name	FMAG #	Acres	Percent	Evacuations	Structures (Homes / Other)			Fatalities /
(County, ST)	FIMAG #	Burned	Contained	Evacuations	Threatened	Damaged	Destroyed	Injuries
Carmel Fire (Monterey County, CA)	XXXX-FM-CA	1,200	0%	M: 300 V: 680	H: 180 O: 0	H: 0 O: 0	H: 10 O: 0	0/0

Current Situation:

- Fires began August 18 and is burning on state and private land
- Fire is threating homes in the Carmel Valley area, Monterey County, California (pop. 980)
- Mandatory and Voluntary evacuations are in progress
- Evacuation centers established in Carmel Valley and Salinas
- Threatening agricultural areas and high voltage transmission lines serving Big Sur

Response:

- FMAG approved Aug 19
- Region IX LNO to Cal EOC today at 10 am ET
- CA EOC at Full Activation (Civil Unrest and COVID-19)
- Region IX RWC and NWC continue to monitor



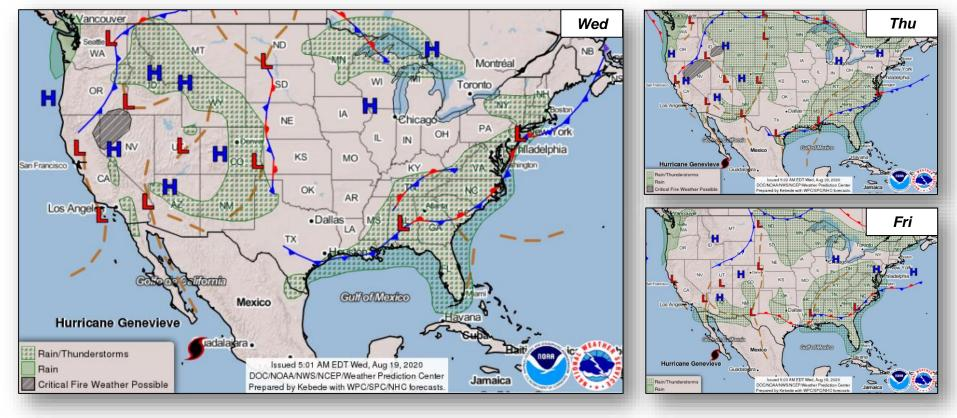
Wildfire Summary



Fire Name	FMAG #	Acres	Percent	Evacuations	Structures (Homes / Other)			Fatalities /	
(County, ST)	FMAG #	Burned	Contained	Contained T		Damaged	Destroyed	Injuries	
Loyalton Fire (Washoe County, NV;	5328-FM-NV	44,147 (+4,422)	30% (+20%)	M: 250 (+50)	H: 200	H: 0	H: 5	0/2	
Sierra, Plumas & Lassen counties, CA)	0020 1 10 100	44,147 (+4,422)	30 % (+20 %)	V: 0	O: 0	O: 0	O: 6	072	
River Fire	5329-FM-CA	4,509 (+439)	7% (-3)	M: 5,039 (+4,869)	H: 1,527 (+27)	H: 2	H: 5 (-3)	0/0	
(Monterey County, CA)	5528-1 W-CA	4,009 (1409)	7% (-3)	V: 0	O: 0	O: 0	O: 1	070	
North Brownstone Fire	5330-FM-WA	5,981 (+2,981)	40% (+30)	M: 0	H: 0	H: 0	H: 0	0/0	
(Yakima County, WA)	5550-FIVI-VVA	5,901 (+2,901)	40% (+30)	V: 0	O: 0	O: 0	O: 0	0/0	
LNU Lightning Complex	5331-FM-CA	3,311 (+11)	0%	M: 400 (+200)	H: 200 (-5)	H: 0	H: 0 (-1)	0/0	
(Napa County, CA)	5331-FIVI-CA	5551-FIVI-CA	3,311 (+11)	078	V: 0	O: 10 (+10)	O: 0	O: 0	070
Jones Fire	5332-FM-CA	675 (+125)	5% (+5)	M: 3,891	H: 0	H: 0	H: 5 (+1)	0/0	
(Nevada County, CA)	5552-1 WFCA	075 (+125)	378 (+3)	V: 0	O: 0	O: 1 (+1)	O: 0	070	
Carmel Fire	XXXX-FM-CA	1,200	0%	M: 300	H: 180	H: 0	H: 10	0/0	
(Monterey County, CA)		1,200		V: 680	O: 0	O: 0	O: 0	070	

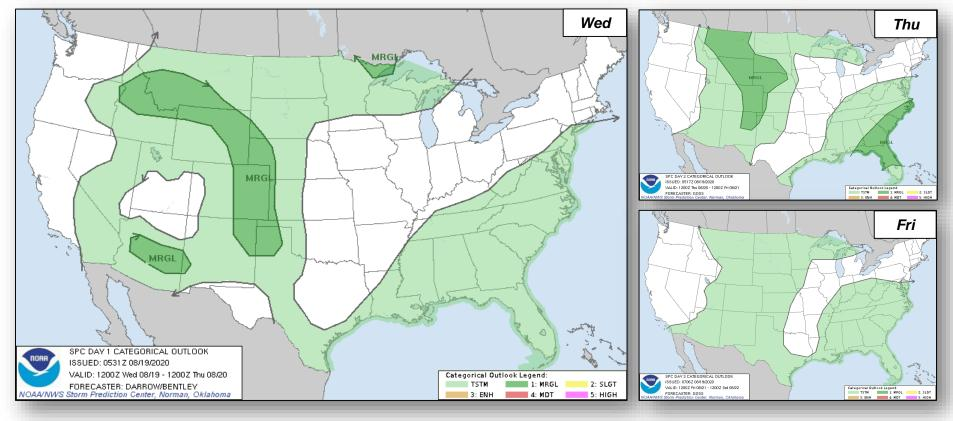
National Weather Forecast





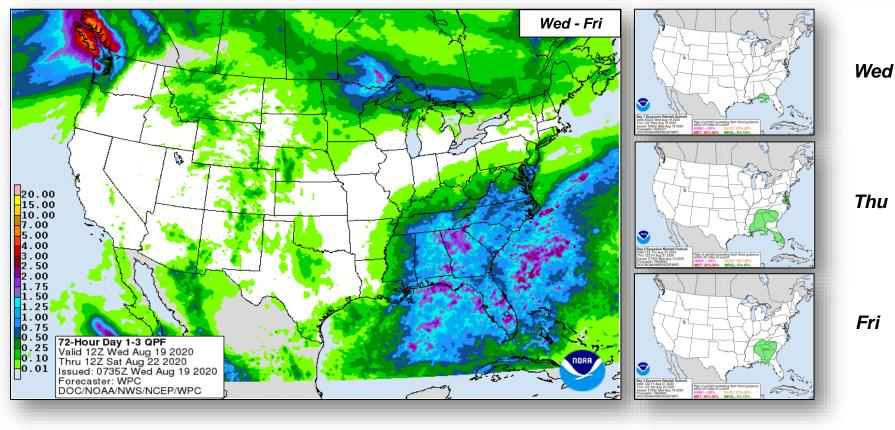
Severe Weather Outlook





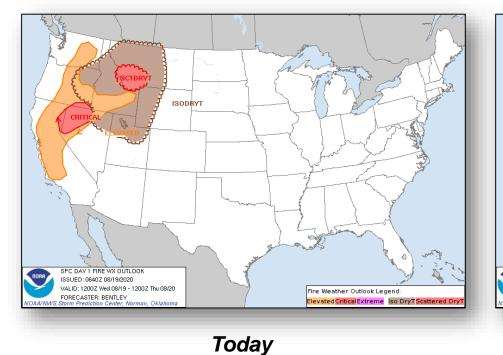
Precipitation & Excessive Rainfall

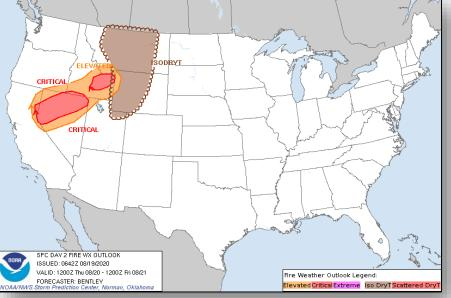




Fire Weather Outlook



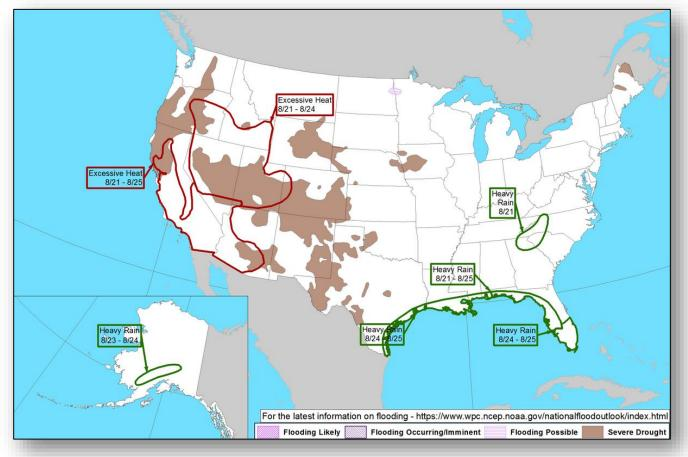




Tomorrow

Hazards Outlook – Aug 21-25

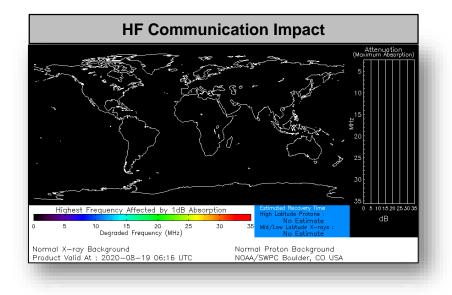





Space Weather



	Space Weather Activity	Geomagnetic Storms	Solar Radiation	Radio Blackouts			
Past 24 Hours	None	None	None	None			
Next 24 Hours	None	None	None	None			
For further information on NOAA Space Weather Scales refer to: <u>http://www.swpc.noaa.gov/noaa-scales-explanation</u> For further information on Sun Spot Activity refer to: <u>https://www.swpc.noaa.gov/phenomena/sunspotssolar-cycle</u>							





Joint Preliminary Damage Assessments



Bagion State /		Event		Number o	Ctort End	
Region	Location	Event	IA/PA	Requested	Complete	Start – End
	DE	T.S Isaias and Tornadic Thunderstorms, Straight Line Winds		2	0	TBD
111	III DE	Aug 4 - 7	PA	3	0	TBD
IV	NC	Hurricane Isaias August 3, 2020	IA	0	0	N/A
IV	NC		PA	14	0	8/18 – TBD
N/I	TV	Hurricane Hanna		6	0	7/29 – TBD
VI	VI TX	TX Jul 25 and continuing	PA	6	0	7/29 – TBD
VII IA	Severe Storms and Straight-Line Winds	IA	27	0	8/15 – TBD	
	IA	Aug 10 and continuing	PA	16	0	8/15 – TBD

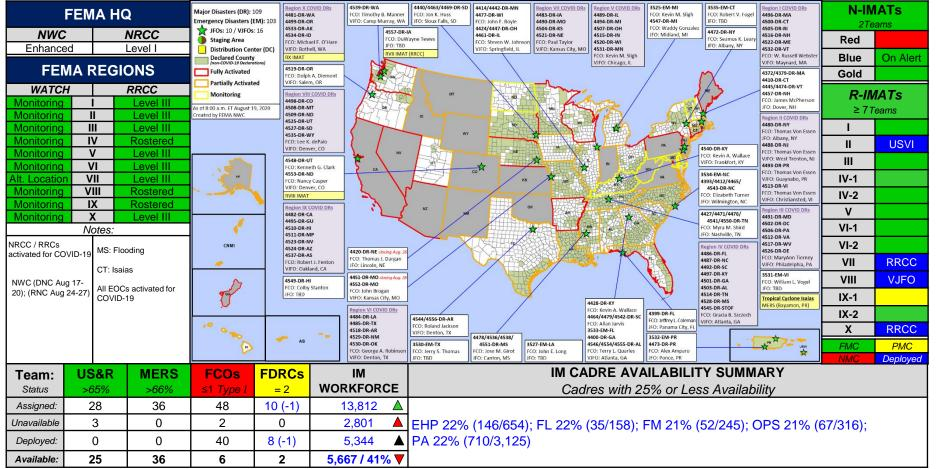
Declaration Requests in Process – 3



State / Tribe / Territory – Incident Description	Туре	IA	ΡΑ	НМ	Requested
Poarch Band of Creek Indians – COVID-19 Pandemic	DR	Х	Х		May 15
LA – Severe Storm and Tornadoes	DR		Х	Х	Jul 10
MN – Fire due to Civil Unrest (Appeal)	DR		Х	Х	Aug 7

FEMA Common Operating Picture









FEMA's mission is helping people before, during, and after disasters.

Click <u>here</u> to subscribe to this briefing <u>FEMA.GOV</u>