

FEMA

Daily Operations Briefing

Friday, August 21, 2020

8:30 a.m. ET

National Current Operations and Monitoring FEMA

Significant Incidents or Threats:

- Wildland Fire Activity CA & CO
- COVID-19

Tropical Activity:

- Atlantic:
 - Tropical Depression Thirteen
 - Tropical Depression Fourteen
 - Disturbance 1: Medium (50%)
- Eastern Pacific:
 - Tropical Cyclone Genevieve
 - Disturbance 1: Medium (50%)
 - o Disturbance 2: Low (20%)
- Central Pacific:
 - Disturbance 1: Low (10%)
 - Disturbance 2: Low (20%)
- Western Pacific: No activity affecting U.S. interests

Declaration Activity:

- 3 FMAG's Approved CA & WA
- Amendment 1 FEMA-4557-DR-IA
- Request: Major Disaster California and Iowa

SCU Lightning Complex Fire – CA

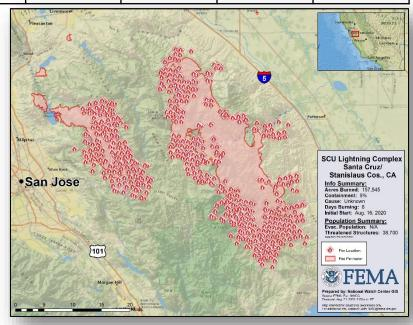


Fire Name	FMAG #	Acres	Percent	Evacuations	Struc	tures (Homes /	Other)	Fatalities /	
(County, ST)	FINIAG #	Burned	Contained	Evacuations	Threatened	Damaged	Destroyed	Injuries	
SCU Lightning Complex Fire (Santa Clara and Sanislaus Counties, CA)	XXXX-FM-CA	157,475	5%	M: 17,150 V: 0	H: 38,700 O: 0	H: 0 O: 0	H: 0 O: 0	0/0	

Current Situation:

- The fire began Aug 16, burning in in multiple locations across the Diablo Mountain Range in California
- Mandatory evacuations are in progress
- Threatening: Communications, Transportation, Power and Gas Distribution Infrastructure, Schools, Vineyards, parks and watersheds

- Region IX RWC and NWC continue to monitor
- CA EOC at Full Activation (Wildfires and COVID-19)
- FMAG approved Aug 20



CZU Lightning Complex Fire – CA



Fire Name	EMAC # Acres		FMAG # Acres Percent Evacuations			Struc	Fatalities /		
(County, ST)	FINIAG #	Burned	Contained	Evacuations	Threatened	Damaged	Destroyed	Injuries	
CZU Lightning Complex Fire (Santa Cruz and San Mateo Counties, CA)	XXXX-FM-CA	48,000	0%	M: 48,429 V: 0	H: 20,952 O: 0	H: 0 O: 0	H: 20 O: 0	0/2	

Current Situation:

- The fire began Aug 16, burning on land in Santa Cruz and San Mateo Counties, CA (population 18,197)
- Threatening the communities of San Lorenzo Valley, China Creek, Boulder Creek, Bonny Doon, Selton, Zayante, and Scotts Valley (population 30K)
- Threats include: Communications, Transportation, Power and Gas Distribution Infrastructure, Schools, detention centers, and fire stations
- No shelters open

- Region IX RWC and NWC continue to monitor
- CA EOC at Full Activation (Wildfires and COVID-19)
- FMAG approved Aug 20



Palmer Fire—WA

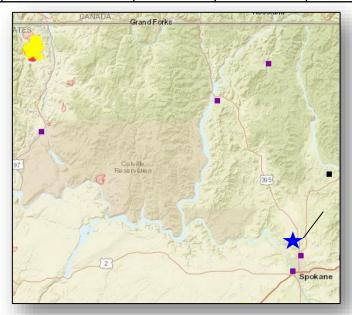


Fire Name	FMAG#	Acres	Percent	Evacuations	Structures	(Homes / Ot	her)	Fatalities /
(County, ST)	FINIAG #	Burned	Contained	Evacuations	Threatened	Damaged	Destroyed	Injuries
Palmer Fie (Okanogan County, WA)	XXXX-FM-WA	13,000+	0%	M: V: 0	H: 375 O:	H: O:	H: 30 O:	0/0

Current Situation:

- Fires began August 18; Burning on federal, state and private land
- Fire threating homes in Loomis, Nighthawk and Oroville, WA
- Estimated 19,368 people threatened by this event
- 6 other large fires burning uncontrolled within the State
- · Mandatory and voluntary evacuation notices have been issued
- The fire is threatening electrical utilities, agricultural resources, recreational area, historical sites, communications infrastructure, and the Enloe Dam

- Region X RWC and NWC continue to monitor
- WA EOC at Full Activation (Wildfires and COVID-19)
- FMAG approved August 20



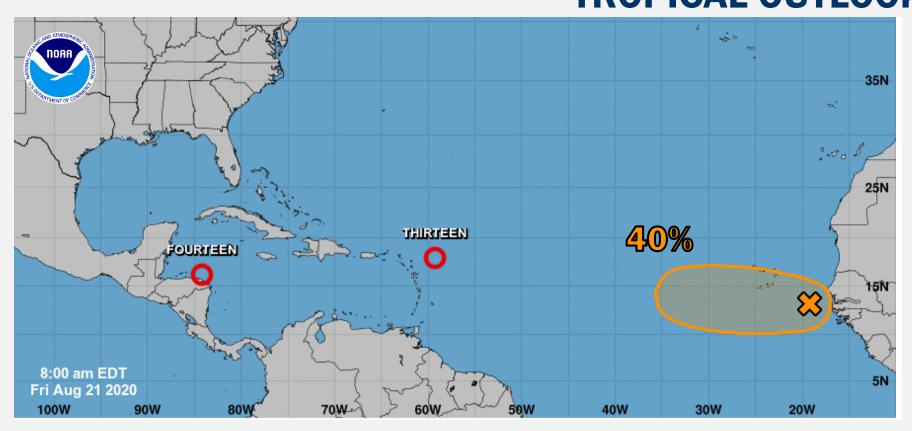
Wildfire Summary



Fire Name	Acres		Percent	Formations	Structi	ıres (Homes	/ Other)	Fatalities /	
(County, ST)	FMAG #	Burned	Contained	Evacuations	Threatened	Threatened Damaged		Injuries	
Loyalton Fire (Washoe County, NV;	5000 FM NIV	40 500 (+400)	000((+05)	M: 50	H: 200	H: 0	H: 5	0.40	
Sierra, Plumas & Lassen counties, CA) (FINAL)	5328-FM-NV	46,582 (+196)	60% (+25)	V: 0	O: 0	O: 0	O: 6	0/2	
River Fire	5220 FM CA	22.074 (+224)	00((+0)	M: 9,917 (+842)	H: 3,005 (+255)	H: 2	H: 8 (+3)		
(Monterey County, CA)	5329-FM-CA	33,974 (+321)	9% (+2)	V: 0	O: 0	O: 0	O: 2 (+1)	0/0	
LNU Lightning Complex	5004 FM 0A	215,000 (+84,000)	0%	M: 70,600	H: 30,000	H: 105 (+55)	H: 475 (+300)	4 (+4) (4 (+4)	
(Napa County, CA) 5331-FM-C	5331-FM-CA			V: 0	O: 500	O: 20	O: 5	4 (+4) / 4 (+4)	
Jones Fire	Jones Fire	705	15% (+5%)	M: 4,100	H: 0	H: 0	H: 6 (+1)	0/0	
(Nevada County, CA)	5332-FM-CA			V: 0	O: 0	O: 1	O: 15 (+15)		
Carmel Fire	5333-FM-CA	4.420 (+4.42)	0%	M: 1,525 (+499)	H: 462 (+151)	H: 1 (+1)	H: 23 (+20)	0/0	
(Monterey County, CA)	5333-FIVI-CA	4,428 (+143)		V: 680	O: 0	O:1 (+1)	O:5 (+5)		
Grizzly Creek Fire	Grizzly Creek Fire		440((=)	M: 231	H: 4,258	H: 0	H: 0		
(Garfield & Eagle County, CO) 5334	5334-FM-CO	29,732 (+1,702)	11% (+7)	V: 0	O: 8,332 (+7,279)	O: 0	O: 3	0 / 7 (+5)	
Pine Gulch Fire	5005 FM 00	400 550 (0.000)) 17% (+3)	M: 37	H: 50	H: 0	H: 0	0.40	
(Garfield & Mesa County, CO)	5335-FM-CO	122,550 (-3,002)		V: 0	O: 5	O: 0	O: 1	0/0	

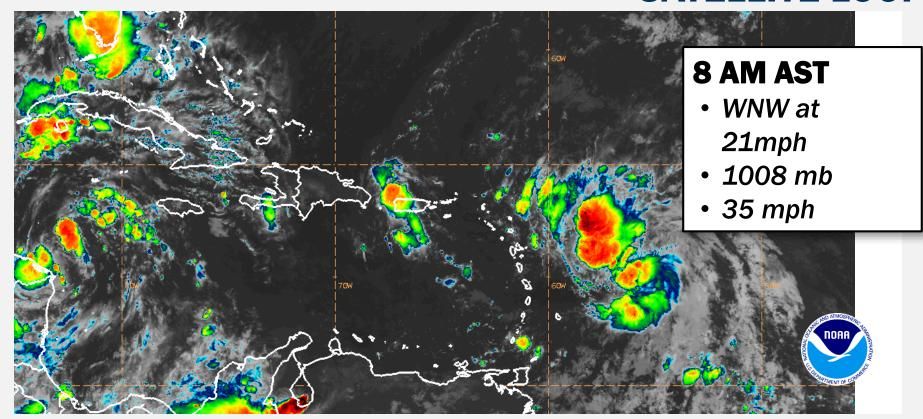
(Evacuations: M = Mandatory / V = Voluntary

Atlantic Overview TROPICAL OUTLOOK



Tropical Depression 13

SATELLITE LOOP

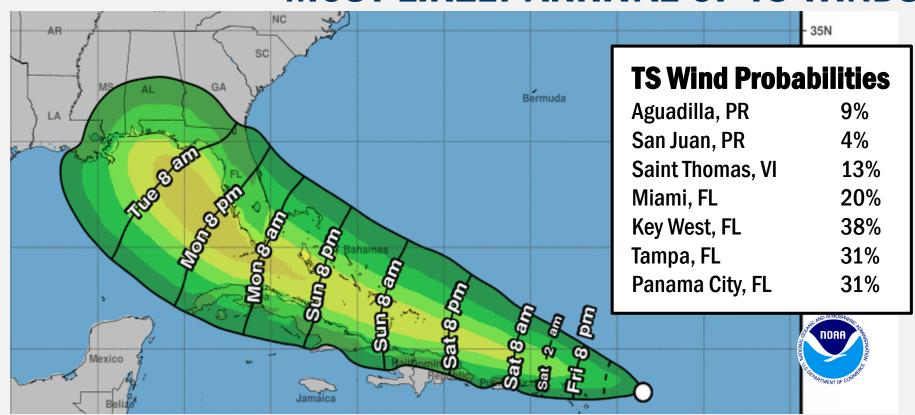


Tropical Depression 13

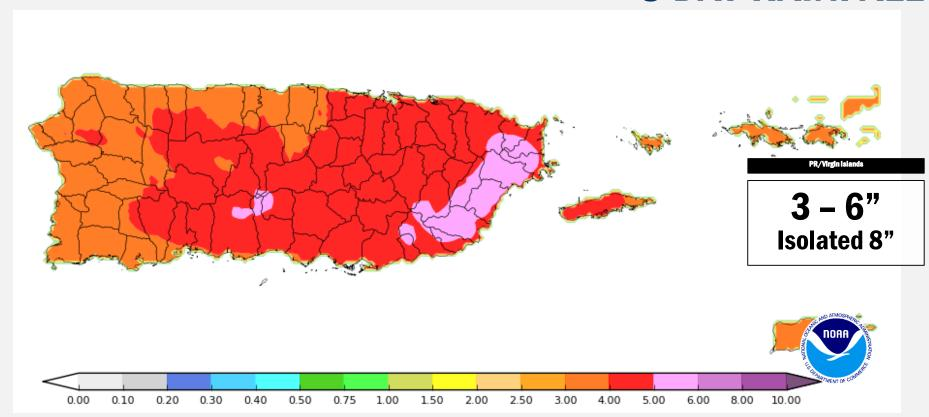
FORECAST TRACK



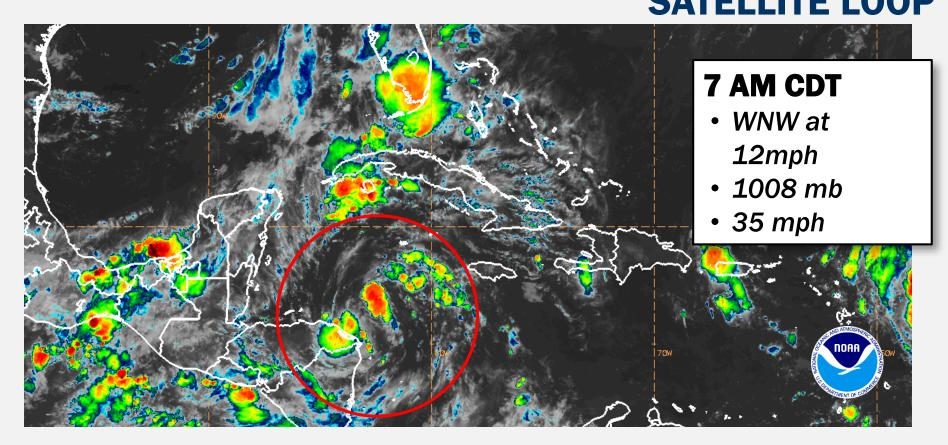
Tropical Depression 13 MOST LIKELY ARRIVAL OF TS WINDS



Tropical Depression 13 3 DAY RAINFALL



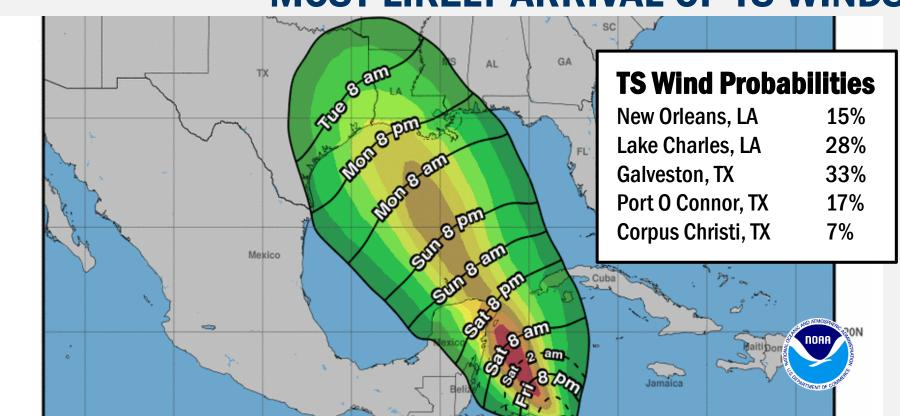
Tropical Depression 14 SATELLITE LOOP



Tropical Depression 14 FORECAST TRACK

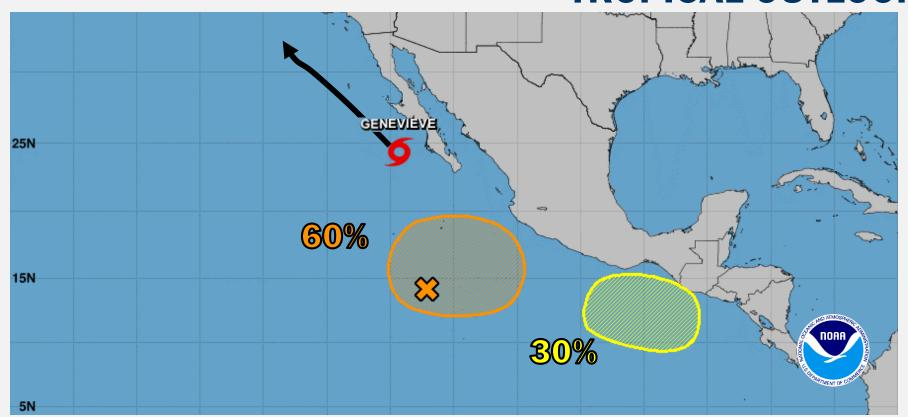


Tropical Depression 14 MOST LIKELY ARRIVAL OF TS WINDS



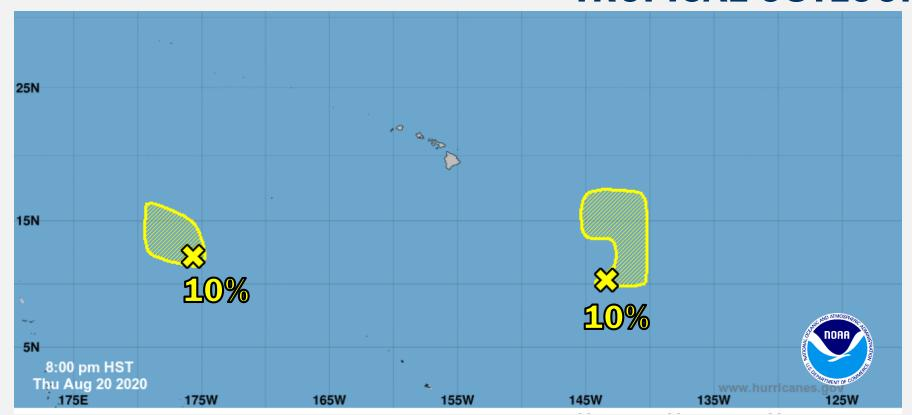
East Pacific Overview

TROPICAL OUTLOOK



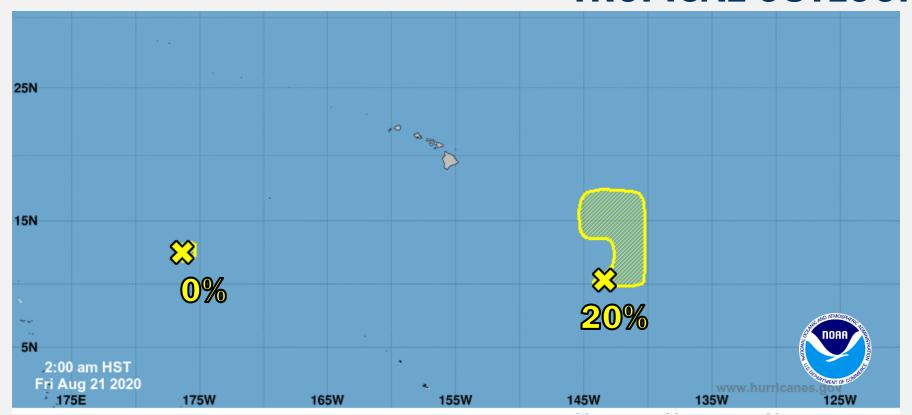
Central Pacific Overview

TROPICAL OUTLOOK



Central Pacific Overview

TROPICAL OUTLOOK



Tropical Depression Thirteen & Fourteen – Preparations/Response



Situation:

TD 13: Located 305 miles E of the Northern Leeward Islands moving WNW at 21 mph toward Puerto Rico and USVI. Gradual strengthening is forecast. TD Thirteen is forecast to impact PR/USVI with 3-6 inches of rain through Sunday.

TD 14: Located 30 miles NNE of the Cabo Gracias a Dios moving WNW at 12 mph. On the forecast track, the system will move near the coasts of northern Nicaragua and northeastern Honduras and approach the east coast of the Yucatan Peninsula tomorrow.

Preparations:

FEMA Region II:

- RRCC at Level II; with select ESFs, MERS, and air operations
- Region II IMAT deployed to USVI
- USVI:
 - USVI EOC at Partial Activation (COVID-19); LNO on standby
 - Region X DCE available to deploy to USVI if needed
- · Puerto Rico:
 - o PR EOC at Partial Activation (Earthquake & COVID-19)
 - o Command and General Staff Structure established
 - DCE deploying virtually to PR

FEMA Region IV

 Region IV RRCC is rostered; IMAT-2 and LNO deployed to FL EOC



FEMA HQ:

- NRCC remains activated to Level 1 (COVID-19)
- NWC at Enhanced Watch (DNC/RNC)
- MERS deploying to USVI and PR
- · Logistics personnel are deployed to USVI and PR
- IA and PA Cadres are on alert
- US&R Equipment Cache pre-positioned in PR

COVID-19 Update



<u>Situation:</u> Upward trajectory in COVID-19 case count continues across 4 (-1) states, with 7 (+1) states in a plateau status, and 45 states on a downward trajectory.

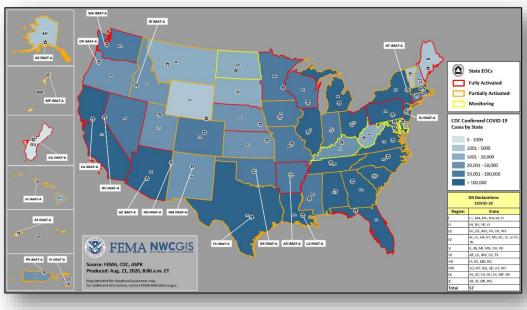
22,969 (-329) Federal employees deployed / activated; 1,963 FEMA employees deployed.

Nationwide Testing: 75,679,842 (+849,378) cumulative as of Aug 20

COVID-19 positive cases continue to increase globally (CDC COVID-19 update as of Aug 20)

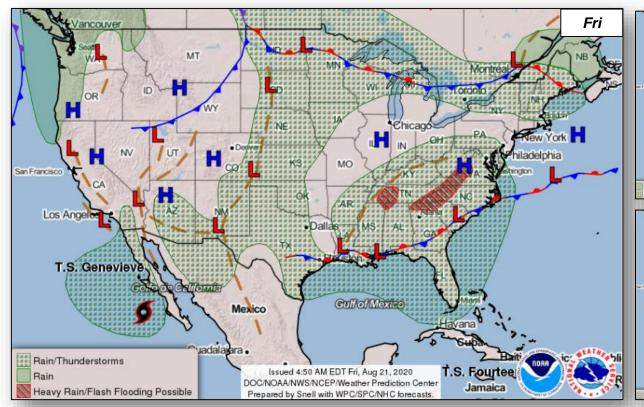
- Confirmed Cases of COVID-19
 - United States: 5,506,929 (+46,500)
 - o Worldwide: 21,989,366
- Deaths caused by COVID-19
 - United States: 172,416 (+1,404)
 - o Worldwide: 775,893

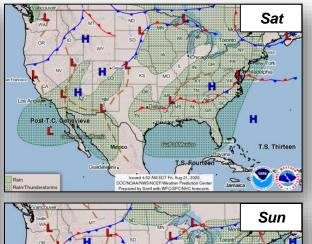
- NRCC at Level I
- Region II RRCC at Level II
- Regions I, III, V, VI, & X RRCCs at Level III
- Regions IV, VII, VIII, & IX RRCCs are rostered
- Regions VII, VIII & IX COVID-19 response being worked from the Virtual JFO
- NWC, all RWCs, and MOCs are monitoring



National Weather Forecast



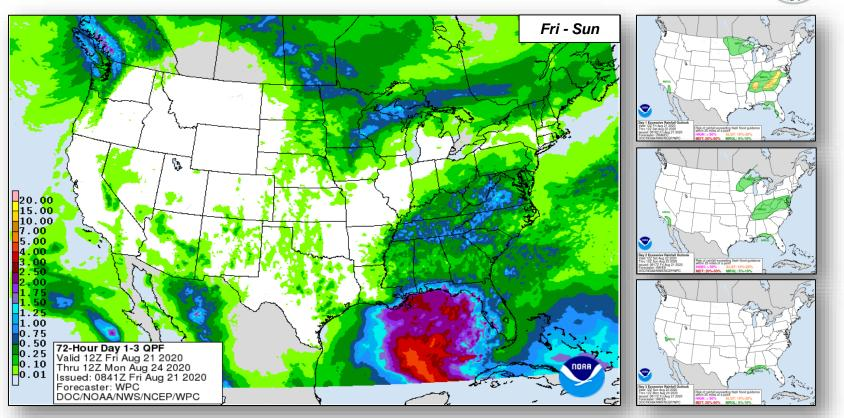






Precipitation & Excessive Rainfall





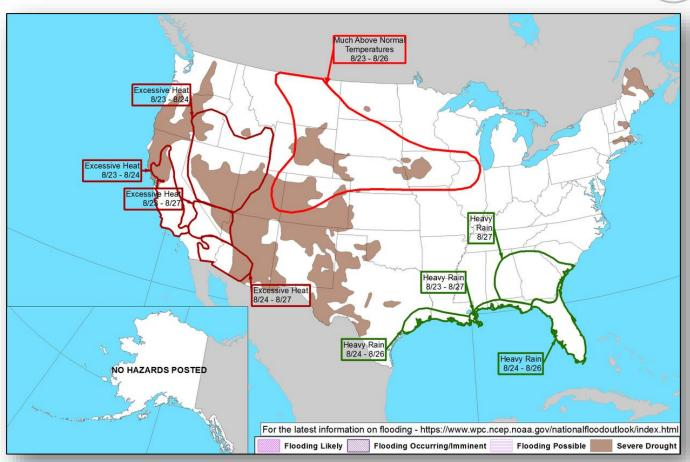
Fri

Sat

Sun

Hazards Outlook – Aug 23-27





Joint Preliminary Damage Assessments



Davies	State /	Event		Number o	Ctout Food	
Region	Location			Requested	Complete	Start – End
III	DE	T.S Isaias and Tornadic Thunderstorms, Straight Line Winds	IA	2	0	8/21 - TBD
""	DE	Aug 4 - 7	PA	3	0	8/21 - TBD
III	MD	T.S Isaias Aug 4 - 5		0	0	N/A
111	טואו			5	0	TBD
1\/	IV NC	Hurricane Isaias		0	0	N/A
IV		Aug 3	PA	14	0	8/18 – TBD
\/I	T >	TX Hurricane Hanna Jul 25 and continuing	IA	6	6 (+6)	7/29 – 8/20
VI	VI TX		PA	6	0	7/29 – TBD
1/11	1.0	Severe Storms and Straight-Line Winds Aug 10 and continuing		27	0	8/15 – TBD
VII	VII IA			16	0	8/15 – TBD

Declaration Request

Declaration: Major Disaster – Sac & Fox Tribe of the Mississippi in Iowa (Meskwaki Nation)

Requested: Aug 14

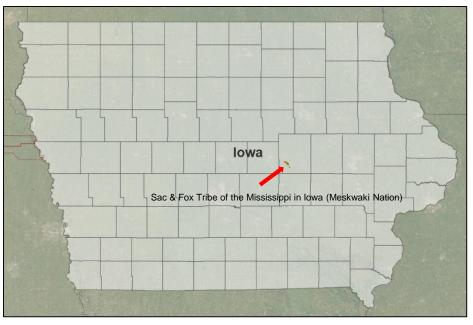
Incident: Severe Weather Incident Period: Aug 10

Includes:

IA and PA: Entire Tribe

Hazard Mitigation: Entire Tribe





IA & PA

Declaration Request

Declaration: Major Disaster – California

Requested: Aug 21

Incident: Wildfires

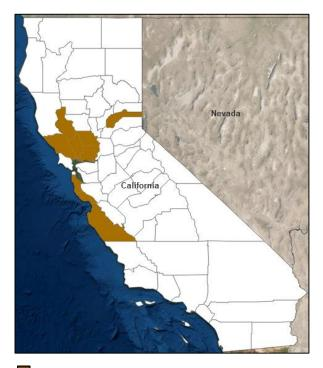
Incident Period: Aug 14 and continuing

Includes:

IA and PA: 9 counties

Hazard Mitigation: Statewide





📕 IA & PA

Declaration Requests in Process – 4



State / Tribe / Territory – Incident Description	Туре	IA	РА	НМ	Requested
Poarch Band of Creek Indians – COVID-19 Pandemic	DR	Х	Χ		May 15
LA – Severe Storm and Tornadoes	DR		Х	Х	Jul 10
MN – Fire due to Civil Unrest (Appeal) DENIED (18 AUG)	DR		Х	Х	Aug 7
Sac & Fox Tribe of the Mississippi of Iowa – Severe Weather	DR	X	X	X	Aug 14
CA – Wildfires	DR	Х	X	X	Aug 20

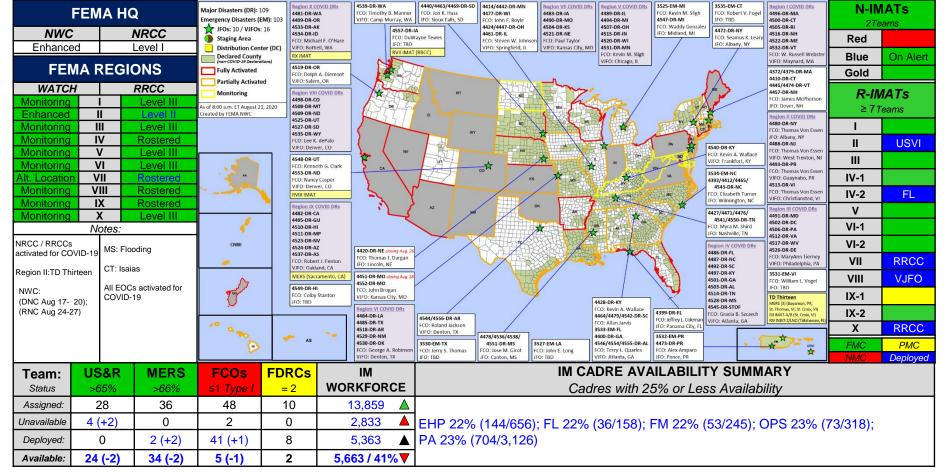
Declaration Amendments



Declaration	Number	Issued	Action
FEMA-4557-DR-IA	1	Aug 20	Adds Linn County for IA (already designated for PA)

FEMA Common Operating Picture







FEMA's mission is helping people before, during, and after disasters.

Click <u>here</u> to subscribe to this briefing FEMA.GOV