

FEMA

Daily Operations Briefing

Thursday, August 27, 2020

8:30 a.m. ET

National Current Operations and Monitoring FEMA

Significant Incidents or Threats:

- Heavy Rain and Flash Flooding possible Texas, Louisiana, and Lower Mississippi Valley
- Severe Thunderstorms Northern Plains, Great Lakes, Mid-Atlantic, and Northeast
- California Wildfires
- COVID-19

Tropical Activity:

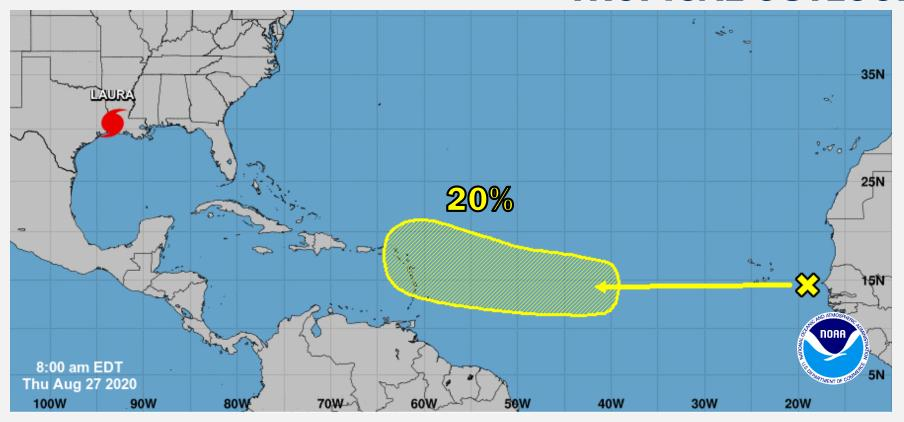
- Atlantic:
 - Hurricane Laura (CAT 2)
 - Disturbance 1: Low (20%)
- Eastern Pacific:
 - Tropical Cyclone Hernan
 - Tropical Cyclone Iselle
- Central Pacific: No activity affecting U.S. interests
- Western Pacific: No activity affecting U.S. interests

Declaration Activity:


- Request: Emergency Declaration Arkansas
- 5 Amendments issued

Atlantic Overview

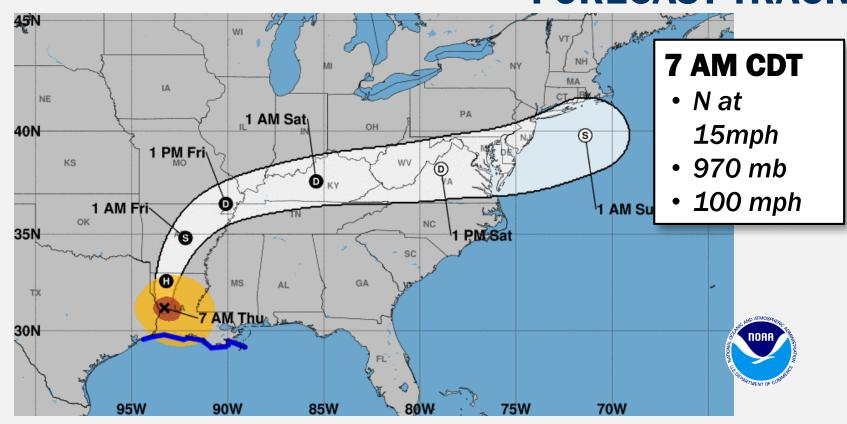
TROPICAL OUTLOOK



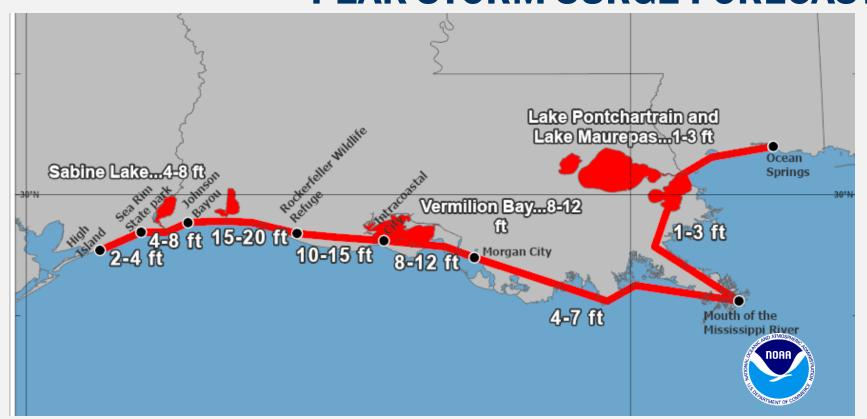
Hurricane Laura SATELLITE LOOP



Hurricane Laura FORECAST TRACK

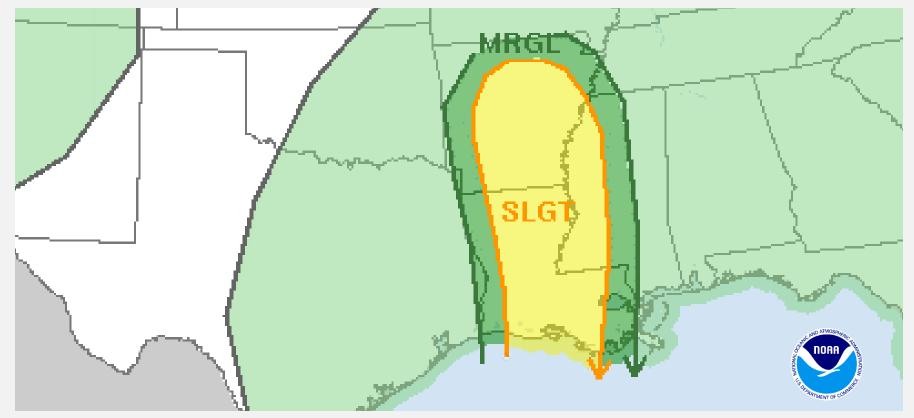


Hurricane Laura PEAK STORM SURGE FORECAST

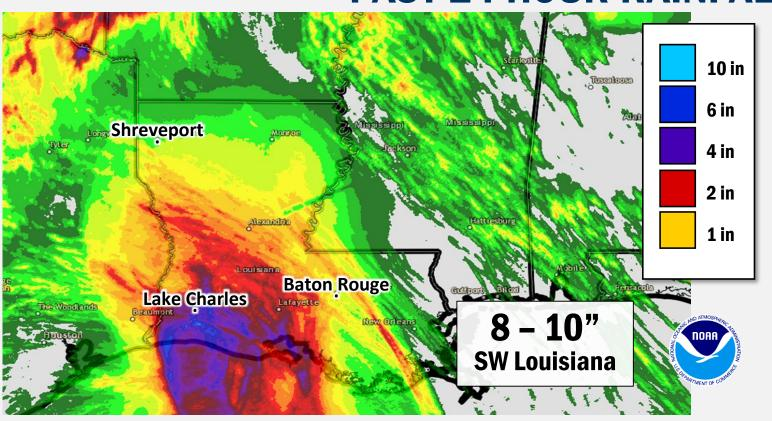


Hurricane Laura

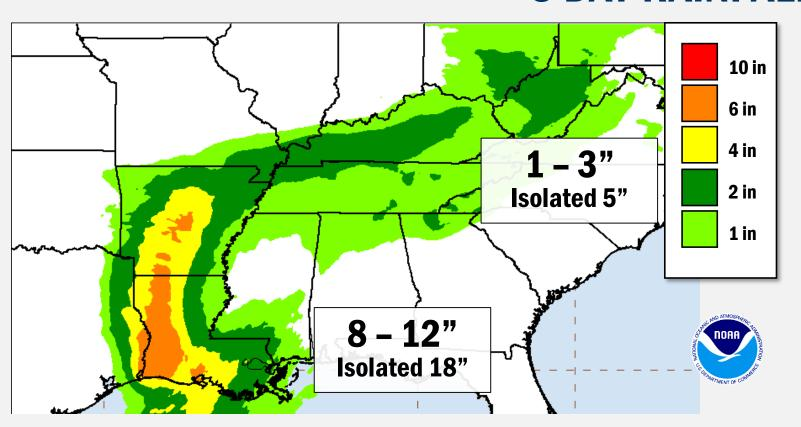
DAY 1 CONVECTIVE OUTLOOK



Hurricane Laura PAST 24-HOUR RAINFALL

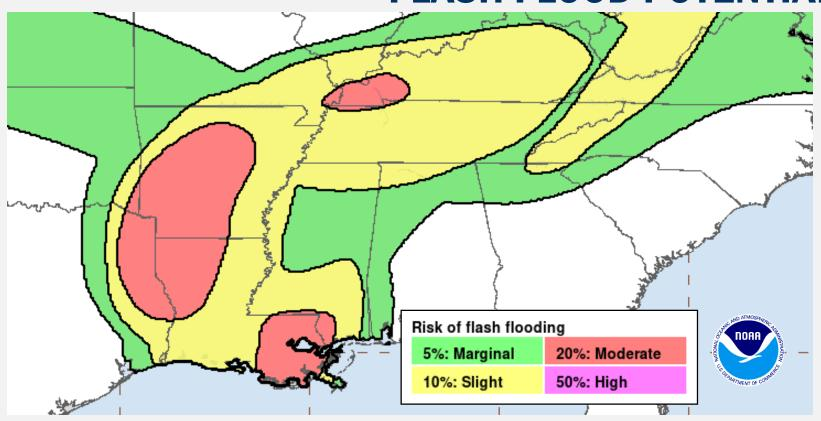


Hurricane Laura 3 DAY RAINFALL



Hurricane Laura

FLASH FLOOD POTENTIAL



East Pacific Overview

TROPICAL OUTLOOK



Central Pacific Overview

TROPICAL OUTLOOK



Tropical Cyclone Laura – Preparations/Response



Situation:

Laura is a Category 2 Hurricane that made landfall near Cameron, LA at 2:00 a.m. ET. Rapid weakening is forecast, and Laura is expected to become a Tropical Storm later today.

Lifeline Impacts

Safety and Security (FEMA NRCC SLB, as of 6:00 a.m. ET, Aug 27 & Region VI incident report as of Aug 26)

- Mandatory and voluntary evacuations in effect for 21 LA parishes and 11 TX counties
- LA Department of Corrections evacuated 3k offenders; TX Department of Justice evacuated 6 facilities

Food, Water, Shelter

- FEMA Region VI Requests:
 - o 2.2 million water bottles by 8/29; 843k received, 800k enroute
 - o 1.2 million meals by 8/27; 507k received, 500k enroute
 - o 2 Generator packs by 8/30; 0 received, 0 enroute
- TX: Salvation Army to serve 12.5k meals per day starting Friday
- Non-Congregate shelters open; 966 occupants
- Congregate Shelters
 - o LA: 5 shelters; 105 occupants
 - o TX: 6 shelters; 167 occupants

Health and Medical

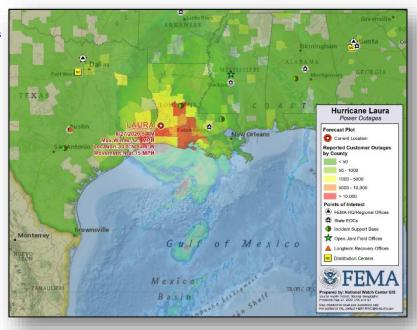
- 12 nursing homes evacuated in LA; 65 evacuated in TX
- LA: COVID testing sites inoperable; preparing to conduct COVID testing in shelters
- 1 LA hospital evacuated, 4 TX hospitals evacuated; Several hospitals sheltering in place in both states Energy
- Power Outages: (Eagle I as of 8:00 a.m. ET Aug 27)
 - o LA: 396k (18.5%) customers without power
 - o TX: 103k (0.85%) customers without power
- Personnel evacuated from 299 oil/gas production platforms in the Gulf of Mexico

Communications

- LA: Activated 911 rollover plans
- TX: AT&T/FIRSTNET staged deployable network to provide cell service to first responders

Transportation

- Commercial ports from New Orleans to Freeport TX are closed
- TX: 2 bridges between Bridge City and Port Arthur are closed
- · LA: All airports open



Tropical Cyclone Laura – Preparations/Response

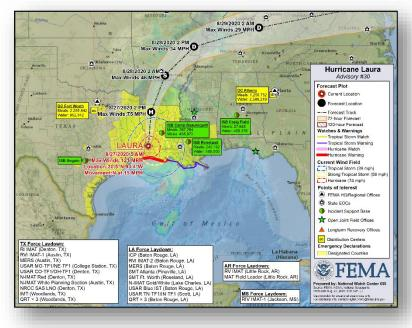


State/Local Preparations/Response:

- MS, LA, & TX EOCs at Partial Activation; State of Emergency declared
- TX: Governor mobilized National Guard

Federal Preparations / Response:

- NRCC at Level I, 24/7 / NWC at Enhanced Watch (RNC Aug 24-27)
 - N-IMAT Gold deployed to Lake Charles, LA; N-IMAT Red deployed to Denton, TX
- Region I IMAT deployed to TX
- · Region II RRCC at Level III
 - o IMAT deployed to USVI
- Region IV RRCC Available
 - IMAT-1 deployed to MS; IMAT-2 on standby for AL
 - LNO providing virtual support to MS; LNO providing support to Tribal Nations
- Region V IMAT deployed to AR
- · Region VI RRCC at Level II with select ESFs
 - IMAT-1 deployed to Austin, TX
 - o IMAT-2 deployed to Baton Rouge, LA
- Logistics HQ: SMT Atlanta deployed to Camp Beauregard, LA, SMT Fort Worth deployed to Roseland, LA, and National ISB Team deployed to Craig Field, AL
- MERS deployed to USVI, PR, Baton Rouge, LA, and Austin, TX
 - Additional MERS assets pre-staged for post storm support in LA
- US&R Staged in LA and TX
 - o TN TF1 & IN TF1 staging in Scott, LA
 - o MO TF1 & NE TF1 staged in College Station, TX;
 - Two type 1 US&R task forces activated and enroute to Denton, TX
 - o Two type 1 and four type 3 US&R task forces activated and enroute to Baton Rouge, LA
 - Four type 3 US&R task forces on Alert Orders
- USCG staged air and watercrafts in AL and LA
- USACE deploying teams to LA & TX
- · Emergency Declarations approved for PR, LA, MS, and TX



California Wildfires – Response



Situation:

There are 367 fires currently burning across CA, 24 are classified as Major Fires. 6 have FMAGS approved and are reporting a combined 1.4 millions acres burned, 80k homes threatened and 1k homes destroyed. Air Quality Alerts in effect for 11 counties.

Lifeline Impacts: (FEMA Region IX Tri-Fold #7, as of Aug 27)

Safety and Security

- Evacuations: Mandatory and Voluntary in effect for 19 counties
- 30 NG arrived in Napa County to escort evacuees

Food, Water, Shelter

- Shelters:
 - o Congregated: 16 (+1) open shelters; 840 (-489) occupants
 - o Non-Congregated: 3,041 (+987) occupants in 807 rooms (+219)

Health and Medical

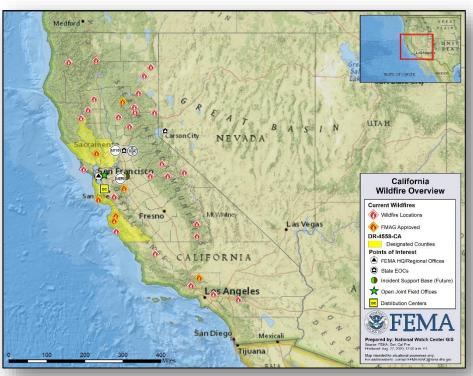
· 6 confirmed fatalities

State / Local Response:

- State of Emergency declared Aug 19th
- CA EOC at Full Activation (Wildfires & COVID-19)

FEMA Response:

- FEMA-4558-DR-CA approved on Aug 22nd
- Region IX IMAT-1 deployed to CA (Wildfires)
- · MERS assets deployed to Tracy, CA and enroute to Mather, CA
- NWC and Region IX RWC continue to monitor



Wildfire Summary



Fire Name	EMAC #	Acres	Percent	Fuccions	Structi	Fatalities /			
(County, ST)	FMAG #	Burned	Contained	Evacuations	Threatened	Damaged	Destroyed	Injuries	
Grizzly Creek Fire	5224 FM CO	22 202 (+242)	C40/	M: 0	H: 4,258	H: 0	H: 0	0 /44 (+0)	
(Garfield & Eagle counties, CO)	5334-FM-CO	32,302 (+242)	61%	V: 0	O: 1,053	O: 0	O: 3	0 / 14 (+2)	
River Fire	5329-FM-CA	48,424	58% (+15%)	M: 596 (+17)	H: 181	H: 11 (+1)	H: 13	0/0	
(Monterey County, CA)				V: 0	O: 0	O: 2	O: 17		
LNU Lightning Fire Complex	5331-FM-CA	260 969 (+4 542)	33% (+16%)	M: 79,917	H: 30,000	H: 210	H: 716	5/4	
(Napa County, CA)		360,868 (+4,542)		V: 0	O: 500	O: 62 (+16)	O: 364 (+102)		
Carmel Fire	5333-FM-CA	6,695	55% (+15%)	M: 1,152 (-373)	H: 349 (-113)	H: 6	H: 50	0/0	
(Monterey County, CA)				V: 0	O: 0	O: 1	O: 23		
CZU Lightning Fire Complex	5226 FM CA	81,137 (+1,497)	19%	M: 77,833 (+1)	H: 24,323	H: 39 (+9)	H: 409 (+90)	1/0	
(Santa Cruz and San Mateo counties, CA)			19%	V: 0	O: 0	O: 22 (+9)	O: 181 (+57)	170	
SCU Lightning Fire Complex			200/ (+400/)	M: 7,000 (+677)	H: 20,000	H: 6	H: 20 (+2)	0.75	
(Santa Clara and Stanislaus counties, CA)	5338-FM-CA	367,371 (+1,599)	30% (+10%)	V: 0	O: 65	O: 0	O: 17 (+4)	0/5	
Sheep Fire	5339-FM-CA	28,980 (+1,569)	16%% (+13%)	M: 1,000	H: 2,040	H: 1	H: 9		
(Lassen County, CA)				V: 0	O: 155	O: 0	O: 17	0/0	
Griffin Fire	5340-FM-AZ	-FM-AZ 60,075 (+22,006)	28% (-4%)	M: 20 (-380)	H: 189 (-61)	H: 0	H: 0	0/0	
(Gila County, AZ)				V: 0	O: 4 (+4)	O: 0	O: 0	0/0	

COVID-19 Update



<u>Situation:</u> Upward trajectory in COVID-19 case count continues across 4 states, with 2 (-1) states in a plateau status, and 50 (+1) states on a downward trajectory. 22,624 (-59) Federal employees deployed / activated; 1,982 (-1) FEMA employees deployed.

Nationwide Testing: 79,611,982 (+1,606,085) cumulative as of Aug 26

COVID-19 positive cases continue to increase globally (CDC COVID-19 update as of Aug 26)

Confirmed Cases of COVID-19

o United States: 5,752,653 (+37,086)

o Worldwide: 23,752,965 (+210,183)

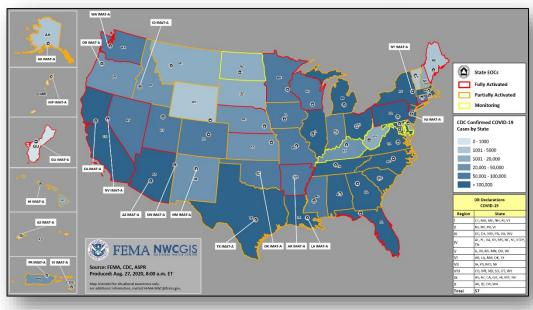
Deaths caused by COVID-19

United States: 177,759 (+1,142)

Worldwide: 815,038 (+4,588)

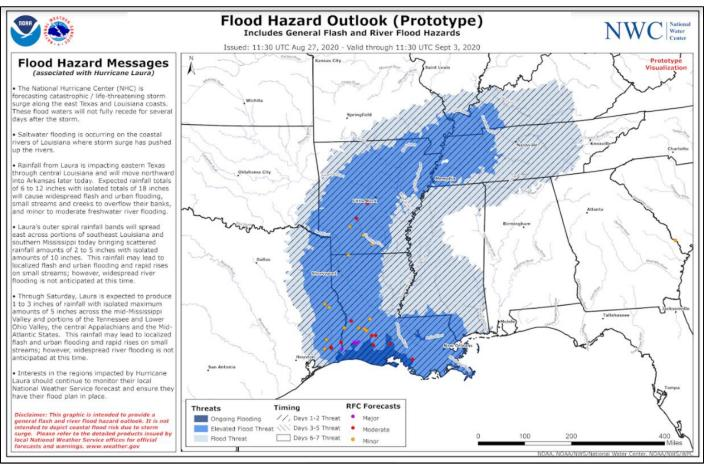
Response:

- NRCC at Level I
- Region VI RRCC is at Level II
- Regions I, II, III, V, & X RRCCs at Level III
- Regions IV, VII, VIII, & IX RRCCs are rostered
- Regions VII, VIII & IX COVID-19 response being worked from the Virtual JFO
- NWC, all RWCs, and MOCs are monitoring



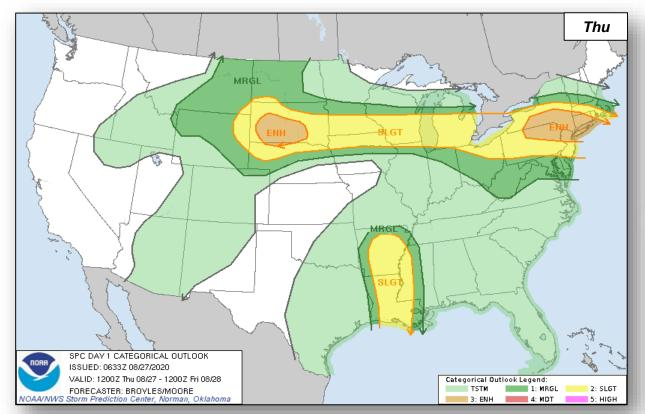
Flood Hazard Outlook

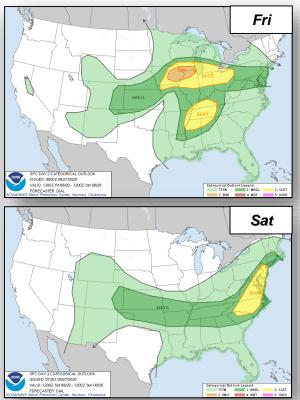




Severe Weather Outlook









Space Weather



	Space Weather Geomagnetic Solar Activity Storms Radiatio		Solar Radiation	Radio Blackouts	
Past 24 Hours	None None		None	None	
Next 24 Hours	None	None	None	None	

For further information on NOAA Space Weather Scales refer to: http://www.swpc.noaa.gov/noaa-scales-explanation
For further information on Sun Spot Activity refer to: https://www.swpc.noaa.gov/phenomena/sunspotssolar-cycle





Joint Preliminary Damage Assessments



Deview	State /	Event	LA/DA	Number o	Ctout Fuel	
Region	Location		IA/PA	Requested	Complete	Start – End
	СТ	Tropical Storm Isaias		8	0	TBD
'	Ci	Aug 4, 2020	PA	8	0	TBD
II	NY	Tropical Storm Isaias		0	0	TBD
	INT	Aug 4, 2020	PA	8	0	8/25 – TBD
III	III DE	Tropical Storm Isaias	IA	2	0	8/20 – TBD
""	DE	Aug 4-5, 2020	PA	3	0	8/20 – TBD
III	III MD	Tropical Storm Isaias Aug 4-5, 2020	IA	0	0	N/A
""			PA	5	0	8/21 – TBD
l IV	IV NC	Hurricane Isaias Aug 3, 2020	IA	0	0	N/A
I V	INC		PA	14	0	8/18 – TBD
\ \ \ \ \ \ \ \ \ \ \ \ \ \ \ \ \ \ \		Hurricane Hanna Jul 25, 2020 and continuing	IA	6	6	7/29 – 8/20
VI	TX		PA	6	0	7/29 – TBD
VII	IA	Derecho	IA	27	0	8/15 – TBD
VII	IA	Aug 10, 2020 and continuing	PA	16	0	8/15 – TBD

Declaration Request

Declaration: Emergency Declaration – Arkansas

Requested: August 26, 2020

Incident: Hurricane Laura

Incident Period: August 26, 2020 and continuing

Includes:

PA Only: Statewide







Declaration Requests in Process – 6



State / Tribe / Territory – Incident Description	Туре	IA	РА	НМ	Requested
Poarch Band of Creek Indians – COVID-19 Pandemic	DR	Х	Х		May 15
LA – Severe Storm and Tornadoes	DR		Х	Х	Jul 10
Sac & Fox Tribe of the Mississippi of Iowa – Severe Weather			Х	Х	Aug 14
Puerto Rico – Tropical Storm Isaias	DR	Х			Aug 21
Florida – Tropical Storm Laura	EM		Х		Aug 21
Arkansas – Hurricane Laura	EM		Х		Aug 26

Declaration Amendments



Declaration	Number	Issued	Action
FEMA-3538-EM-LA	2	26 Aug	Adds 29 parishes for reimbursement for eligible emergency protective measures
FEMA-3533-EM-FL	1	26 Aug	Closes the incident period effective 4 Aug 2020
FEMA-3534-EM-NC	1	26 Aug	Closes the incident period effective 4 Aug 2020
FEMA-3537-EM-PR	1	26 Aug	Closes the incident period effective 23 Aug 2020
FEMA-3540-EM-TX	3	26 Aug	Provides emergency protective measures (Cat B), including direct Federal assistance, under the Public Assistance program for 3 counties

FEMA Common Operating Picture

12 (+8)

7 (-7)

Deployed:

Available:

9(+3)

27 (-5)

40

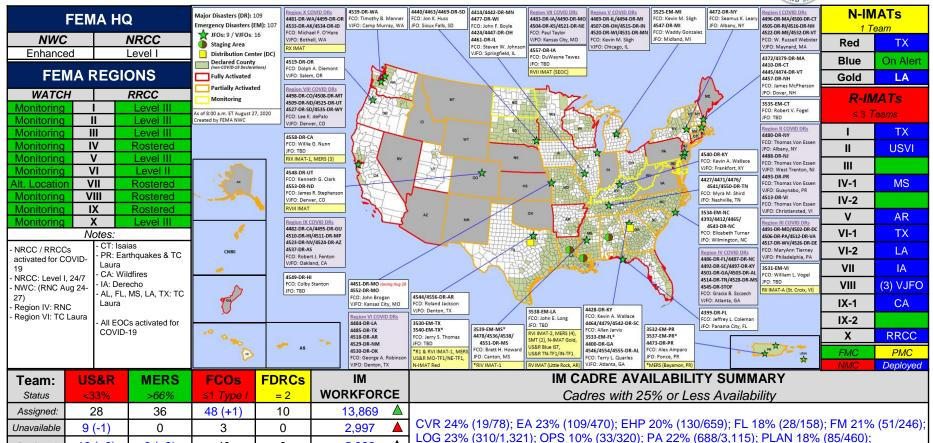
5(+1)

8

5,922

4,950 / 36%





SAF 13% (7/55)



FEMA's mission is helping people before, during, and after disasters.

Click <u>here</u> to subscribe to this briefing FEMA.GOV