

FEMA

Daily Operations Briefing

Monday, September 7, 2020

8:30 a.m. ET

National Current Operations and Monitoring FEMA

Significant Incidents or Threats:

- Critical fire weather Pacific Northwest and Northern Intermountain; Central Great Basin to Central Rockies
- Wildfires
- Tropical Cyclone Laura Response and recovery
- COVID-19

Tropical Activity:

- Atlantic:
 - Tropical Depression Seventeen
 - Tropical Depression Eighteen
 - Disturbance 1: Low (30%)
 - o Disturbance 2: Medium (40%)
- Eastern Pacific:
 - Tropical Storm Julio FINAL
- Central Pacific: No new tropical cyclones expected during the next five days
- Western Pacific: No activity affecting U.S. interests

Declaration Activity:

- FMAG approved Creek Fire, CA
- FMAG approved El Dorado Fire, CA
- FMAG approved Cameron Park, CO

Tropical Outlook – Atlantic

Tropical Depression Seventeen (Advisory #2 as of 5:00 a.m. ET)

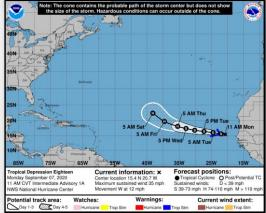
- 1,200 miles W of the Cabo Verde Islands
- Moving WNW at 6 mph
- Maximum sustained winds 35 mph
- Some slow strengthening is forecast over the next few days
- Expected to become a tropical storm later today

Tropical Depression Eighteen (Advisory #1A as of 8:00 a.m. ET)

- 225 miles E of Cabo Verde Islands
- Maximum sustained winds 35 mph
- Moving W at 12 mph
- Gradual strengthening is forecast during the next few days
- Forecast to become a tropical storm later today or tonight







Tropical Outlook – Atlantic

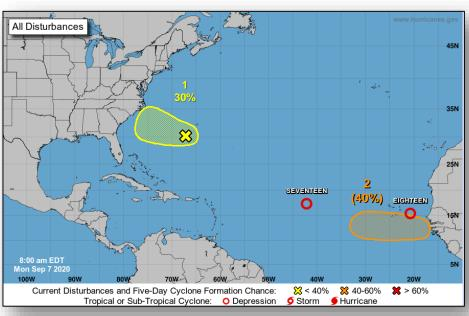


Disturbance 1 (as of 8:00 a.m. ET)

- Located just SW of Bermuda
- Moving W to WNW
- Some slow development possible during next several days
- Formation chance through 48 hours: Low (10%)
- Formation chance through 5 days: Low (30%)

Disturbance 2 (as of 8:00 a.m. ET)

- Forecast to emerge off the west coast of Africa in a few days
- Some gradual development is anticipated once it moves over water
- · Moving W across the eastern Atlantic
- A tropical depression could form late this week or over the weekend
- Formation chance through 48 hours: Low (near 0%)
- Formation chance through 5 days: Medium (40%)

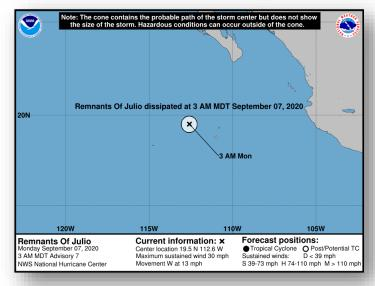


Tropical Outlook – Eastern Pacific



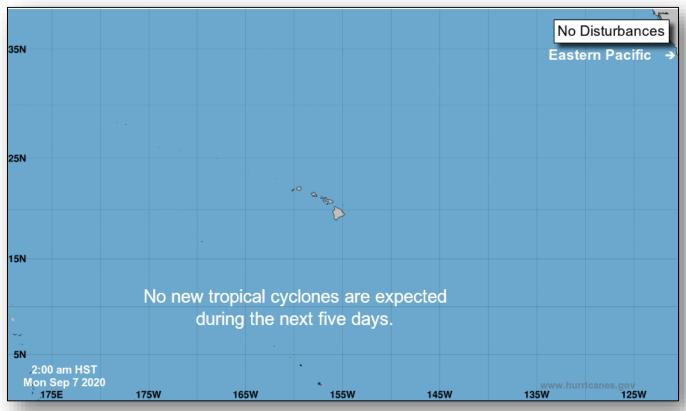
Remnants of Julio (Advisory #7 as of 5:00 a.m. ET) - FINAL

- 290 miles SW of the southern tip of Baja California, Mexico
- Moving W at 13 mph
- Maximum sustained winds 30 mph
- Continued weakening is forecast and the remnants are expected to be absorbed by a broad area of low pressure located to the south of the system



Tropical Outlook – Central Pacific





COVID-19 Update



<u>Situation:</u> Upward trajectory in COVID-19 case count continues across 21 states/territories, with 11 states/territories in a plateau status, and 24 states/territories on a downward trajectory. 20,528 (+2,951) Federal employees deployed / activated; 1,728 FEMA employees deployed. (COVID-19 SLB, as of Sep 4)

Nationwide Testing: 89,362,165 cumulative (as of Sep 4)

COVID-19 positive cases continue to increase globally (CDC COVID-19 update as of Sep 6)

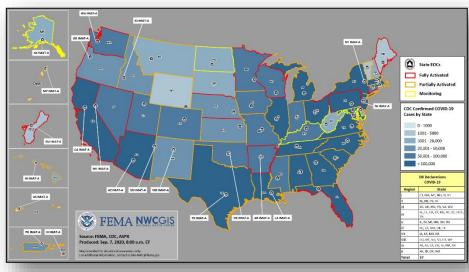
Confirmed Cases of COVID-19

United States: 6,226,879 (+45,405)Worldwide: 26,763,217 (+295,186)

Deaths caused by COVID-19
 United States: 188 051 (1888)

United States: 188,051 (+888)Worldwide: 876,616 (+5,450)

- NRCC conducting COVID response operations
- Regions I, II, III, V, VI, & X RRCCs at Level III
- Regions IV, VII, VIII, & IX RRCCs are rostered
- Regions VII, VIII, & IX COVID-19 working from the Virtual JFO
- NWC, all RWCs, and MOCs are monitoring



Tropical Cyclone Laura – Response / Recovery





<u>Situation</u>: Power outages are decreasing but at a slower rate. Systems that require repairs (not re-builds) are coming online. No additional requests for generators from the state. (FEMA-4559-DR-LA SLB as of 11:00 a.m. ET, Sep 6)

Safety and Security

- Mandatory evacuations for 2 parishes; voluntary evacuations for 5 parishes Food, Water, Shelter.
- 12,460 (+224) occupants in congregate and non-congregate shelters
- 57 (-1) public water system outages affecting 41k customers; boil water advisories for 91 (-22) systems affecting 327k (-84k) customers

Health and Medical:

- Fatalities: 25 (+3) confirmed storm-related
- 11 hospitals evacuated, 6 remain on generators; 6 (-2) nursing homes evacuated, 5 remain on generators

Energy: (EAGLE-I as of 7:30 a.m. ET, Sep 7)

- Customers without power: 136k (-16k)
- State removed generators from operations; additional requests stopped
- No new FEMA generators; 84 delivered to USACE, 6 are on-hand

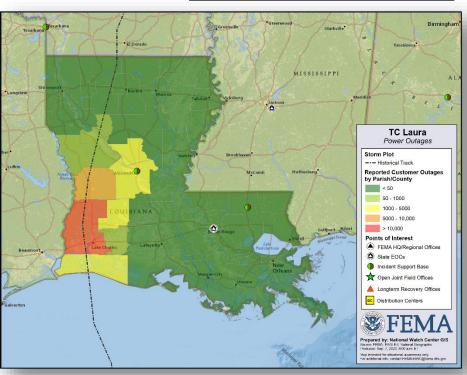
Communications:

 Cell sites: 74.45% operational (only 411 sites reporting on Sep 5; 1,994 were reporting on Sep 4)

Federal Response:

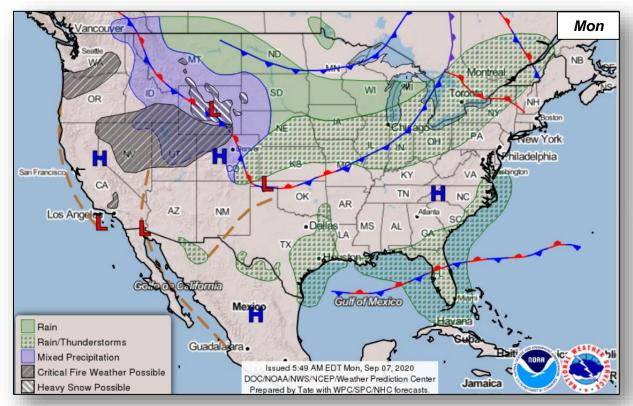
- NRCC remains activated for COVID-19 response operations
- N-IMATs Red & White, and Regions I, V, and VI-2 IMATs deployed to LA
- SMTs (2) & N-ISB Team deployed to LA
- MERS deployed to Baton Rouge, Pineville, and Lake Charles, LA

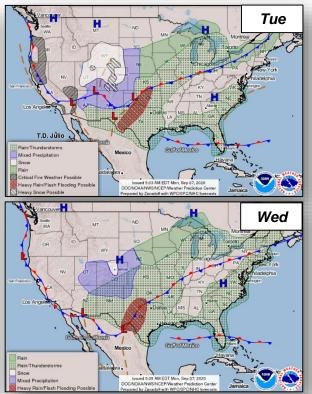




National Weather Forecast

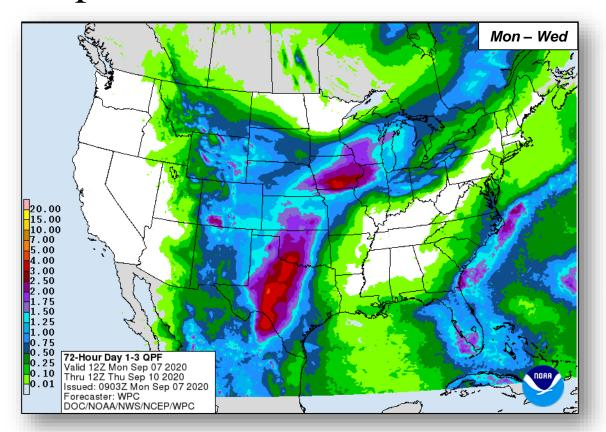


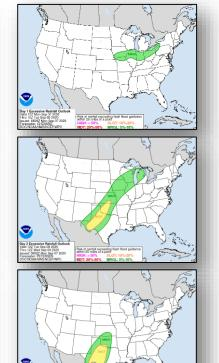




Precipitation & Excessive Rainfall







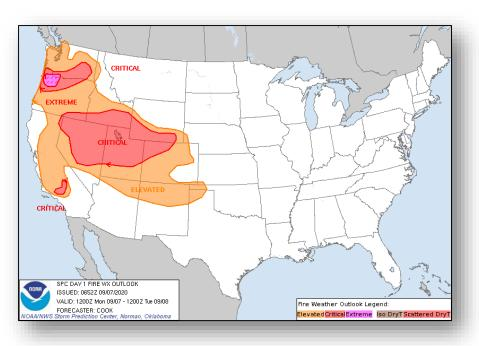
Mon

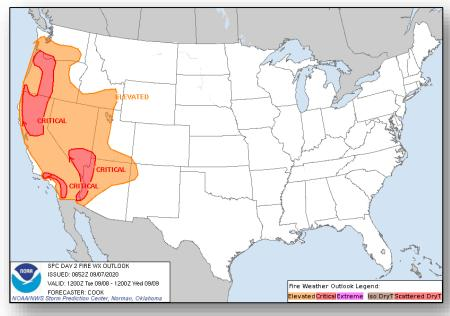
Tue

Wed

Fire Weather Outlook



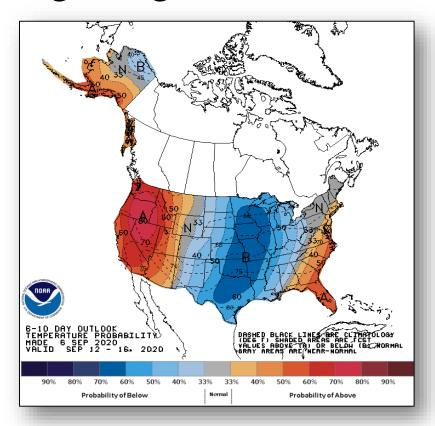




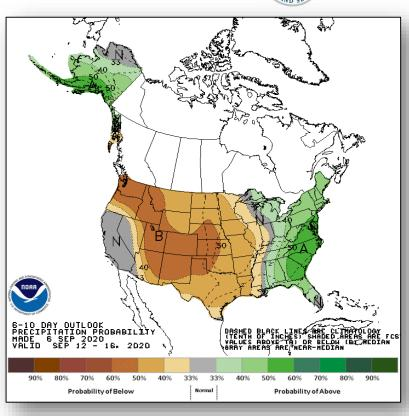
Today Tomorrow

Long Range Outlooks – Sep 12-16





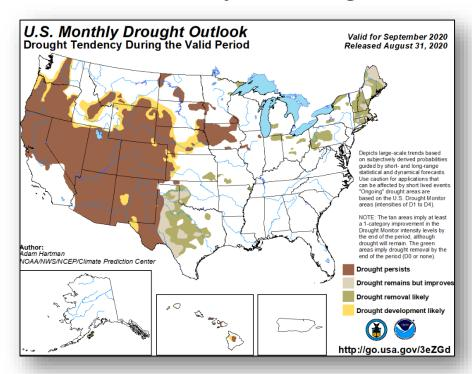
6-10 Day Temperature Probability

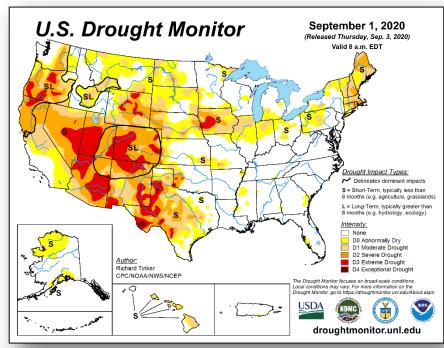


6-10 Day Precipitation Probability

U.S. Monthly Drought Outlook





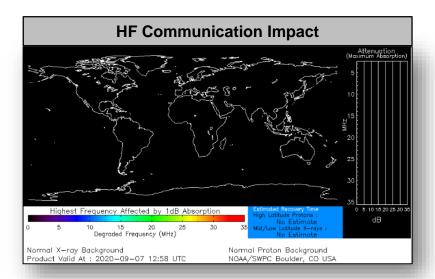



Space Weather



	Space Weather Activity	Geomagnetic Storms	Solar Radiation	Radio Blackouts	
Past 24 Hours	None	None	None	None	
Next 24 Hours	None	None	None	None	

For further information on NOAA Space Weather Scales refer to: http://www.swpc.noaa.gov/noaa-scales-explanation
For further information on Sunspot Activity refer to: https://www.swpc.noaa.gov/phenomena/sunspotssolar-cycle





Creek Fire – CA

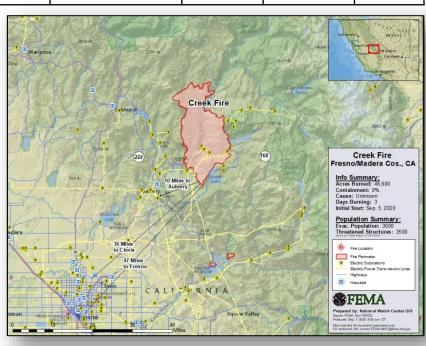


Fire Name	FMAG#	Acres	Percent	Evacuations	Structures	uctures (Homes / Other)		
(County, ST)	FINIAG #	Burned	Contained Evacuations		Threatened	Damaged	Destroyed	Injuries
Creek (Fresno & Madera, CA)	XXXX-FM-CA	46,600	0%	M: 3,000 V: 0	H: 3,500 O: 0	H: 0 O: 0	H: 0 O: 0	0/0

Current Situation:

- Fire began September 5 and is threatening the communities of Camp Sierra, Big Creek, Shaver Lake, Huntington Lake, Auberry, Meadow Lakes, Mammoth Pools, Cascadel Woods, North Fork, Arnold Meadows, Bass Lake, Kinsman Flat, Beasore Meadows (combined pop. 5,600)
- Also threatening the San Joaquin River Watershed, Southern California Edison hydro-electric substation supplying high voltage transmission and distribution lines, Musick Mountain and Meadow Lake repeater sites, and Ponderosa telephone company lines
- Mandatory evacuations in effect
- ARC has established 2 evacuation shelters
- Sections of Hwy 168 closed and there is no access to Shaver Lake area

- CA EOC at Full Activation (COVID-19 and wildfires)
- Region IX RWC and NWC continue to monitor
- FMAG approved September 6



Cameron Peak – CO

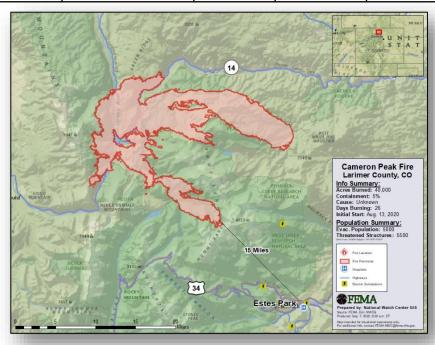


ı	Fire Name	FMAG #	Acres	Percent	Evacuations	Structures	(Homes / Ot	Fatalities /		
	(County, ST)	FINIAG #	Burned	Contained	Evacuations	Threatened	Damaged	Destroyed	Injuries	
	Cameron Peak (Larimer, CO)	XXXX-FM-CO	40,000	5%	M: 5,500 V: 0	H: 5,000 O: 0	H: 0 O: 0	H: 0 O: 0	0/0	

Current Situation:

- Fire began August 13 and is burning on state and private land 20 miles west of Fort Collins (pop 167,830), CO
- Threatening 4,000 primary homes, 1,000 secondary homes, buildings, infrastructure, and multiple watersheds
- · Mandatory evacuations in effect

- CO EOC at Partial Activation (COVID-19)
- Region VIII and Denver MOC continue to monitor
- NWC continues to monitor
- FMAG approved September 6



EL Dorado – CA

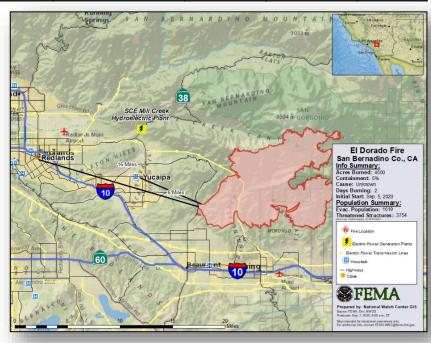


Fire Name	FMAG#	Acres	Percent	Evacuations	Structures	(Homes / Ot	Fatalities /		
(County, ST)	FINIAG #	Burned	Contained	Evacuations	Threatened	Damaged	Destroyed	Injuries	
El Dorado (San Bernardino, CA)	XXXX-FM-CA	4,500	5%	M: 1,619 V: 2,135	H: 3,754 O: 0	H: 0 O: 0	H: 0 O: 0	0/0	

Current Situation:

- Fire began September 5 and is burning on federal, state and private land
- Threatening homes in Yucaipa (pop. 51,367), Oak Glen (pop 638),
 Mountain Home (pop 170), and Forest Falls (pop 1,102)
- Also threatening a Southern California Edison hydro-electric power plant and associated transmission lines
- Mandatory and voluntary evacuations are in effect

- CA EOC at Full Activation (COVID-19 and wildfires)
- Region IX RWC and NWC continue to monitor
- FMAG approved September 6



Wildfire Summary



Fire Name	EMAC #	Acres	Percent	Evenuations	Struct	ures (Homes /	Other)	Fatalities /				
(County, ST)	FMAG #	Burned	Contained	Evacuations	Threatened	Damaged	Destroyed	Injuries				
LNU Lightning Complex				M: Lifted	H: 0 (-1,250)	H: 112	H: 788					
(Napa, CA) FINAL	5331-FM-CA	375,209	90% (+1%)	V: 0	O: 0 (-100)	O: 101	O: 691	5 / 5 (+1)				
CZU Lightning Complex	5336-FM-CA	86,509	72% (+8%)	M: 4,858 (+3,019)	H: 7,647	H: 90	H: 931	1/1				
(Santa Cruz/San Mateo, CA)			Ì	V: 0	O: 0	O: 50	O: 559					
White River	5341-FM-OR	17,507	EE0/ (E0/)	M: 244 (+162)	H: 82	H: 0	H: 0	1/2				
(Wasco, OR)	534 1-FIVI-UK	(+128)	55% (5%)	V: 0	O: 0	O: 0	O: 0	1/2				
Evans Canyon	5242 EM MA	75.047	75.047	75.047	7F 017	75 047	COO((200()	M: Unknown	H: 924	H: 0	H: 6	0/0
(Yakima, WA)	5342-FM-WA	75,817	60% (20%)	V: 0	O: 0	O: 0	O: 6					
Bobcat	FOAA EM MT	26,463	26,463	26,463	26,463	0%	M: 400	H: 400	H: 0	H: 5 (+1)	0 /4 /14)	
(Musselshell/Yellowstone, MT)	5344-FM-MT	(+10,697)	0%	V: 0	O: 425	O: 0	O: 5 (+1)	0/1(+1)				
Snider/Rice Complex		34,446		M: 0	H: 100	H: 0	H: 0					
(Rosebud/Custer/Powder River, MT) - FINAL	ebud/Custer/Powder River, 5345-Fivi-ivi i (+2)		95% (+35%)	V: 0	O: 200	O: 0	O: 2	0/0				
Bridger Foothills		7,000	00/	M: Unknown	H: 100	H: 0 (-10)	H: 0 (-5)	0 / 4 / (2)				
(Gallatin, MT)	XXXX-FM-MT	(+5,500)	0%	V: 0	O: 0	O: 0	O: 0	0/0 0/1 (+1) 0/0 0/4 (+3) 0/0				
316	8,000		8,000		XXXXX EM MAX 8,000		M: 0 (-1,000)	H: 0 (-200)	H: 0	H: 0		
(Carbon, WY)	XXXX-FM-WY	(+6,500)	20% (+20%)	V: 0	O: 0 (-50)	O: 0	O: 0	0/0				

(Evacuations: M = Mandatory / V = Voluntary

Joint Preliminary Damage Assessments



Donien	State /	Front	IA	Number o	f Counties	Ctort Fred
Region	Location	Event		Requested	Complete	Start – End
	СТ	Tropical Storm Isaias	IA	8	6	8/27 – TBD
'	Ci	Aug 4	PA	8	0	8/27 – TBD
	NIX	Tropical Storm Isaias	IA	0	0	N/A
l II	NY	Aug 4	PA	8	2	8/25 – TBD
	DE	Tornado	IA	0	0	N/A
	DE	Aug 7	PA	1	0	8/29 – TBD
III	MD Tropical Storm Isaias Aug 4-5	Tropical Storm Isaias	IA	0	0	N/A
		Aug 4-5	PA	3	0	8/21 – TBD
	DΛ	Tropical Storm Isaias	IA	9	0	8/26 – TBD
	PA	Aug 4-5	PA	11	0	8/26 – TBD
13.7	NO	Hurricane Isaias Aug 3	IA	0	0	N/A
IV	NC		PA	16	2	8/18 – TBD
		Hurricane Hanna	IA	6	6	7/29 – 8/20
	T.V.	Jul 25 and continuing	PA	6	0	7/29 – TBD
.,,	TX	Hurricane Laura	IA	0	0	N/A
VI		Aug 23 and continuing	PA	6	0	9/2 – TBD
	Hurricane Laura		IA	0	0	N/A
	LA	Aug 23-27	PA	25	6	9/2 – TBD

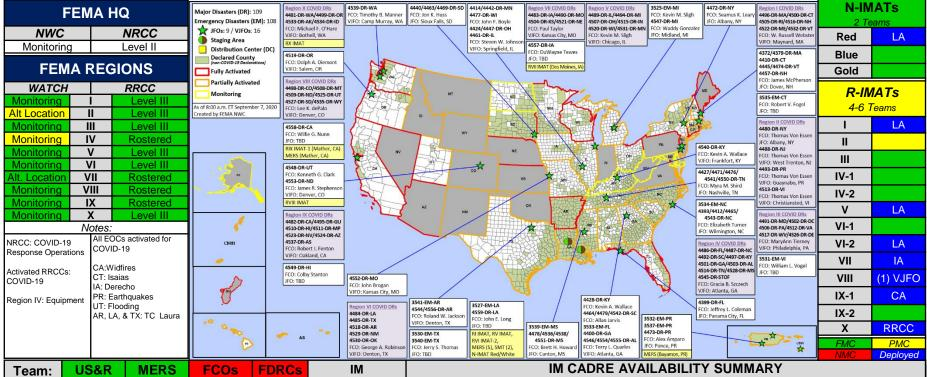
Declaration Requests in Process – 8



State / Tribe / Territory – Incident Description	Туре	IA	PA	НМ	Requested
Poarch Band of Creek Indians – COVID-19 Pandemic	DR	Х	Х		5/15
LA – Severe Storm and Tornadoes	DR		Х	Х	7/10
Sac & Fox Tribe of the Mississippi of Iowa – Severe Weather	DR	Х	Х	Х	8/14
PR – Tropical Storm Isaias	DR	Х			8/21
DE – Tropical Storm Isaias	DR	Х	Х	Х	8/31
ND – Severe Storms and Flooding	DR		Х	Х	8/31
NY – Tropical Storm Isaias	DR		Х	Х	9/3
MD – Tropical Storm Isaias	DR		Х	Х	9/3

FEMA Common Operating Picture





Team:	US&R	MERS	FCOs	FDRCs	IM
Status	>66%	>66%	≤1 Type I	= 1	WORKFORCE
Assigned:	28	36	46	10	13,888 🔞
Unavailable	7	0	2	0	3,145
Deployed:	0	5 (-1)	39	9	6,423 ▼
Available:	21	31 (+1)	5	1	4,320 / 31% ▼

IM CADRE AVAILABILITY SUMMARY

Cadres with 25% or Less Availability

CVR 22% (17/79); DI 24% (16/67); EA 21% (100/468); EHP 19% (123/656); FL 15% (24/156); FM 23% (57/247); HM 21% (259/1,233); LOG 22% (291/1,335); OPS 12% (40/325); PA 23% (713/3,115); SAF 16% (9/55)



FEMA's mission is helping people before, during, and after disasters.

Click <u>here</u> to subscribe to this briefing FEMA.GOV