

## FEMA

# Daily Operations Briefing Thursday, September 17, 2020

8:30 a.m. ET

### National Current Operations and Monitoring FEMA

#### **Significant Incidents or Threats:**

- Tropical Depression Sally
- Severe Thunderstorms possible OR and Eastern U.S.
- · Western Wildfires
- COVID-19

#### **Tropical Activity:**

- Atlantic:
  - Tropical Depression Sally FINAL; Heavy Rain and Flash Flood Southeast
  - o Post-Tropical Cyclone Paulette FINAL
  - Hurricane Teddy
  - Tropical Storm Vicky
  - Disturbance 1: High (90%)
  - Disturbance 2: Medium (50%)
  - Disturbance 3: Low (30%)
- Eastern Pacific:
  - Post-Tropical Cyclone Karina
- Central Pacific:
  - Disturbance 1: Medium (40%)
- Western Pacific: No activity affecting U.S. interests

**Declaration Activity:** Amendment No. 10 to FEMA-4559-DR-LA

### **Tropical Storm Sally**

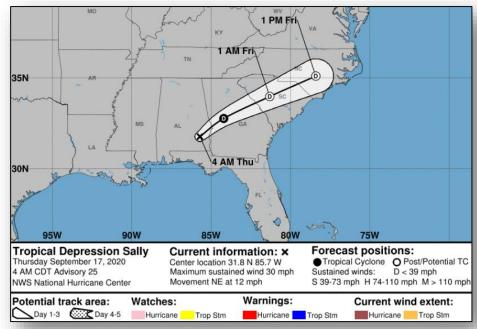
#### **Tropical Depression Sally - FINAL** (Advisory #25 as of 5:00 a.m. ET)

- 50 miles SE of Montgomery, AL
- Moving NE at 12 mph
- Maximum sustained winds 30 mph
- Continued weakening expected; expected to become a remnant low on tonight
- This is the last public advisory for Sally

#### Watches and Warnings

- There are no coastal watches or warnings in effect Hazards Affecting Land
- Rainfall: Central GA 3-6 inches; Central to upstate SC 3-6 isolated amount of 10 inches; Western to central NC and southeast VA 4-6 isolated amount of 8 inches
- Storm Surge: Water levels will continue to recede today
- Tornadoes: Tornados may occur across southern GA and northern FL this morning and into eastern GA and the Carolinas this afternoon and evening



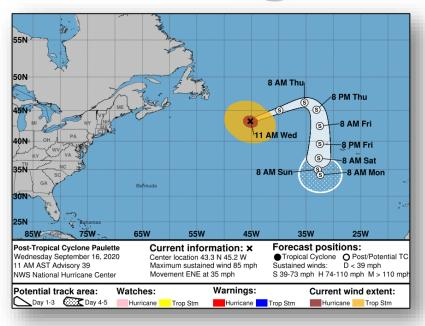


### Tropical Cyclone Paulette

### FEM

#### Post-Tropical Cyclone Paulette – FINAL (Advisory #39 as of 11:00 a.m. ET)

- 450 miles ESE of Cape Race, Newfoundland
- Moving ENE at 35 mph
- Maximum sustained winds 85 mph
- Becomes extratropical cyclone over North Atlantic
- Weakening is forecast during the next couple of days
- Last advisory on Post-Tropical Cyclone Paulette
- Hurricane force winds extend 80 miles
- Tropical storm force winds extend 255 miles



### Tropical Outlook – Atlantic

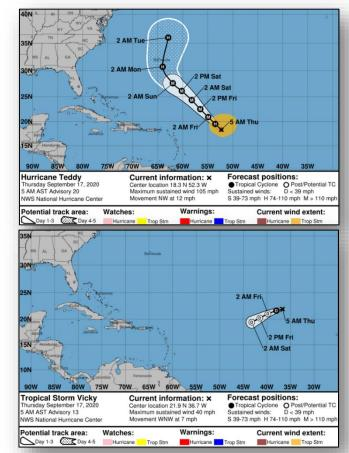
#### Hurricane Teddy (CAT 2) (Advisory #20 as of 5:00 a.m. ET)

- 625 miles ENE of the Lesser Antilles
- Moving NW at 12 mph
- Maximum sustained winds 105 mph
- Expected to become a major hurricane over the next day or so
- Hurricane force winds extend outward up to 35 miles
- Tropical storm force winds extend 255 miles

#### **Tropical Storm Vicky** (Advisory #13 as of 5:00 a.m. ET)

- 925 miles WNW of the Cabo Verde Islands
- Moving WNW at 7 mph
- Maximum sustained winds 40 mph
- Expected to become tropical depression today and a remnant tonight
- Tropical storm force winds extend 35 miles





### Tropical Outlook – Atlantic

#### **Disturbance 1** (as of 8:00 a.m. ET)

- Located over the SW Gulf of Mexico
- Gradually becoming more conducive for development; tropical depression or storm possible today
- Formation chance through 48 hours: High (90%)
- Formation chance through 5 days: High (90%)

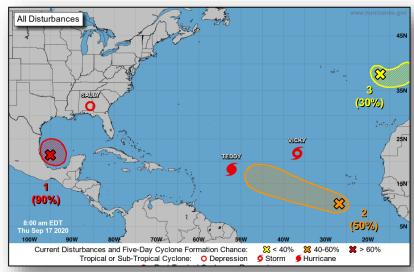
#### **Disturbance 2** (as of 8:00 a.m. ET)

- Few hundred miles SSW of the Cabo Verde Islands
- Environmental conditions expected to be conducive for development
- Formation chance through 48 hours: Medium (40%)
- Formation chance through 5 days: Medium (50%)

#### Disturbance 3 (as of 8:00 a.m. ET)

- Located several hundred miles E of the Azores
- Chances of acquiring some subtropical characteristics are decreasing
- Formation chance through 48 hours: Low (30%)
- Formation chance through 5 days: Low (30%)



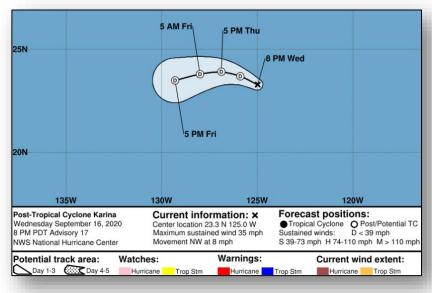


### Tropical Outlook – Eastern Pacific



#### Post-Tropical Cyclone Karina (Advisory #17 as of 11:00 p.m. ET)

- 960 miles W of the southern tip of Baja California, Mexico
- Maximum sustained winds 35 mph
- Moving NW at 8 mph
- Gradual weakening expected and will likely dissipate in a couple days

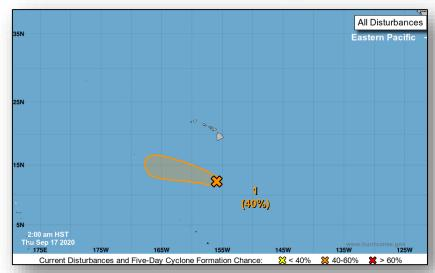


### Tropical Outlook – Central Pacific



#### **Disturbance 1** (as of 8:00 a.m. ET)

- 500 miles S of Hilo, HI
- Conditions appear marginally conducive for development
- Formation chance through 48 hours: Medium (40%)
- Formation chance through 5 days: Medium (40%)



### Tropical Depression Sally – Response



<u>Situation:</u> Sally has weakened to a tropical depression and widespread flooding is expected from central Georgia to southeastern Virginia. Along the Gulf Coast, moderate to major river flooding will crest by the weekend.

Lifeline Impacts: (NRCC SLB as of 6:00 a.m. ET)

#### Safety and Security:

- County Evacuations: AL: 2 voluntary; FL:4 voluntary
- SAR: 30 high water vehicles & 18 rotary wing aircraft have been sourced

#### Food, Water, Shelter:

- Shelters: AL: 4 open / 80 occupants; FL: 3 open / 148 occupants Health and Medical:
- AL: 1 Long term care facility evacuated 26 residents
- · FL: 10 hospitals and 15 nursing homes sheltering in place

Energy: (Source: Eagle-I, as of 7:30 a.m. ET)

 AL: 287k (14%) customers without power; FL: 225k (2%) customers without power

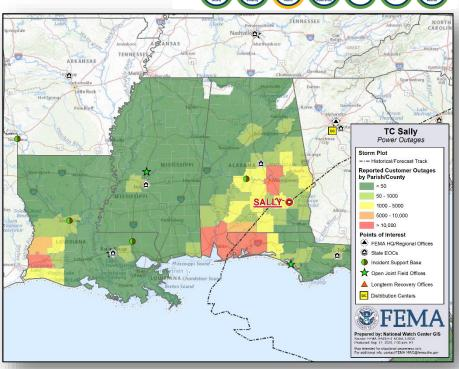
#### Communications:

AL: 81% operational; FL: 93% operational

#### Transportation

- AL: Mobile Port & Regional Airport, roads/national highway system closed; alternate routes available
- FL: Pensacola Port & International Airport ,Three Mile Bridge in Pensacola closed; alternate routes available





### Tropical Depression Sally – Response

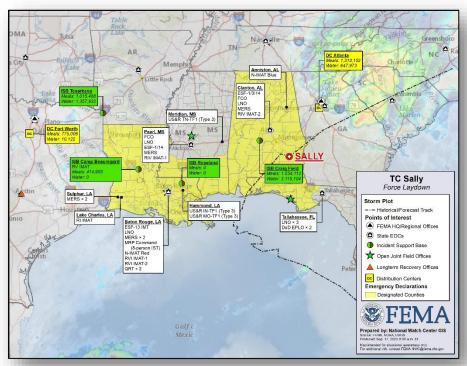


#### State/Local Response:

- MS & AL EOCs: Partial Activation (COVID-19 & TC Sally); State of Emergency declared
- FL EOC: Full Activation (COVID-19 & TC Sally); State of Emergency declared

#### FEMA/Federal Response:

- NRCC activated for Hurricane Sally, western wildfires, & COVID-19
- US&R: White IST, TN-TF1, MO-TF1, & IN-TF1 deployed to LA
- IMAT's Deployed:
  - o AL: N-IMAT Blue; Region IV-2
  - o FL: Region IV-1 (redeploying from MS; ETA to SEOC of 18 Sep)
  - o LA: N-IMAT Red; Region I, V, VI-1, and VI-2
- Region IV RWC monitoring; RRCC activated to Level III
- Region VI RRCC at Level III, 2/7 (COVID-19)
- USACE: Monitoring Prattville Levee, AL (flooding)
- ESF 12: Coordinating request for temporary emergency generators for critical infrastructure and essential services (DOE SitRep #37)
- Emergency Declarations for LA, MS, AL, & FL approved



### Wildfires – Western US















Situation: 94 large fires are currently burning uncontained from the West Coast across to the Rocky Mountains, covering a good portion of FEMA Regions 8, 9, and 10. 20 Fire Management Assistance Grants (FMAGs) have been approved. Mandatory evacuations remain in effect throughout the impacted areas due to fire danger and poor air quality. The U.S. Air Quality Index ranges from "Unhealthy to Hazardous" from Central California to northern Washington state. No unmet needs at this time.

#### FEMA Region VIII: 1 FMAG (CO)

- Acreage burned (FMAGs only): 102,596
- Homes / structures threatened: 3,581 / 4
  Homes / structures damaged: 0 (-2) / 0
- · Homes / structures destroyed: 27 / 29
- Fatalities / Injuries: 0 / 10Evacuations: 1,100 (-21)
- FEMA Pagion IV: 6 FMACa

#### FEMA Region IX: 6 FMAGs (CA)

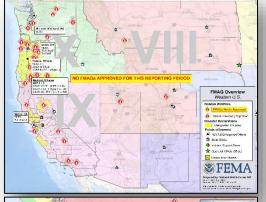
- Acreage burned (FMAGs only): 821,852 (+24,615)
- Homes / structures threatened: 51,856 (+2,657) / 1,321 (-144)
- Homes / structures damaged: 39 (+11) / 28 (+5)
- Homes / structures destroyed: 773 (+209) / 249 (+174)
- Fatalities / Injuries: 17 / 58 (+3)
- Evacuations: 36,707 (+6,387)

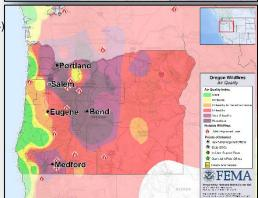
#### FEMA Region X: 12 FMAGs (OR-11; WA-1)

- Acreage burned (FMAGs only): 1,322,916 (+19,186)
- Homes / structures threatened: 97,126 (-22,400) / 1,743 (+914)
- Home / structures damaged: 135 (-2) / 155 (-2)
- Homes / structures destroyed: 1,489 (15) / 1,390 (+348)
- Fatalities / Injuries: 5 / 14 (+2)
- Evacuations: 174,123 (+428)

#### **State Response**

- CO EOC at Partial Activation (COVID-19)
- CA EOC at Full Activation (COVID-19 and Wildfires)
- OR & WA EOCs at Full Activation (COVID-19 & Wildfires)





#### Federal Response

- Declarations Approved 3
  - Region VIII & Denver MOC monitoring
  - IMAT deployed to OR EOC
- · Region IX RWC monitoring
  - o IMAT deployed to CA EOC (Wildfires)
- Region X RRCC at Level II (Wildfires & COVID-19);
   Bothell MOC monitoring
  - IMAT deployed to OR EOC
  - ESF-13 activated; 1 IMT (Eugene) and 2 QRTs deployed to OR (Medford & Eugene) to support US&R teams
- Public Health Emergency declared in OR due to unhealthy/hazardous air quality (HHS R10 SPOTREP as of 2:44 p.m. ET, Sep 16)
- EPA conducting Rapid Needs Assessments for 2 counties in CA
- MERS: Salem, OR; Springfield, OR; Central Point, OR; Joint Base Lewis-McChord, WA; Mather, CA
- US&R:
  - Red IST & LNO deployed to OR EOC; IST Cache in Salem, OR
  - WA-TF1 deployed to Lane County, OR; UT-TF1 and NV-TF1 deployed to Talent, OR
  - o MA-TF1 deploying to Eugene, OR

### Wildfire Summary – CA



Fire Name	EMAC #	FMAG # Acres Po		Percent Evacuations		Structures (Homes / Other)			
(County, ST)	FINAG#	Burned	Contained	Evacuations	Threatened	Damaged	Destroyed	Injuries	
California (6)									
Creek	E240 EM CA	228,025	18%	M: 11,207 (-663)	H: 9,438 (-1,568)	H: 37 (+11)	H: 469 (+164)	0 / 21	
(Fresno and Madera, CA)	5348-FM-CA	(+8,000)	10%	V: 0	O: 50 (-200)	O: 24 (+5)	O: 243 (+75)		
El Dorado	5040 FM OA	18,506	63% (+2)	M: 3,467	H: 26,031	H: 2	H: 4	0 (40 (-4)	
(San Bernardino, CA)	5348-FM-CA	(+614)		V: 0	O: 1,106 (+50)	O: 4	O: 6	0 / 12 (+1)	
Slater	5004 FM 0A	5004 FM 0A	141,403	400/	M: 1,000	H: 5,120 (+4,220)	H: 0	H: 150	0.70
(Siskiyou, CA)	5361-FM-CA	(+4,292)	10%	V: 0	O: 0	O: 0	O: 0	2/0	
North Complex	5363-FM-CA	070 005	36% (+2)	M:13,550 (+7,050)	H: 3	H: 0	H: 0	45 (0 ( 4)	
(Includes Bear Fire) (Butte, Plumas, and Yuba, CA)	(Bear Fire)	273,335		V: 0	O: 6	O: 0	O: 0	15 / 9 (+1)	
SQF Complex	5373-FM-CA	114,320	12%	M: 3,483	H: 3,188 (+5)	H: 0	H: 150 (+45)	0 / 14	
(Tulare, CA)	0070 T W 0A	(+7,219)		V: 0	O: 0	O: 0	O: 0	0 / 14	
Bobcat	5374-FM-CA 46,263		46,263	M: 4,000	H: 8,076	H: 0	H: 0	0 / 2 (+1)	
(Los Angeles, CA)	3374-1 WI-CA	(+4,490)	3 /0	V: 0	O: 159	O: 0	O: 0	0 / 2 (+1)	

(Evacuations: M = Mandatory / V = Voluntary; Structures: H = Homes and Mixed Commercial/Residential / O = Non-residential Commercial/Other Minor Structures)

### Wildfire Summary – OR



Fire Name	FMAG#	Acres	Evacuations —		Structur	Fatalities /			
(County, ST)	I WAG #		Contained	Lvacuations	Threatened	Damaged	Destroyed	Injuries	
	Oregon (11)								
Two Four Two	5354-FM-OR	14,473	29% (+8)	M: 966	H: 0	H: 18 (-3)	H: 8	0/0	
(Klamath, OR)	3334-1 W-OK	(-63)		V: 0	O: 0	O: 15 (-36)	O: 40 (+12)		
*Beachie Creek/Lionshead Complex	5356-FM-OR	380,554 (+5,899)	1 /110/2 / 1110/2	M: 14,760	H:10,507 (-3,466)	H: 106	H: 734	4 / 0 / (4)	
(Marion, Clackamas, Linn, and Jefferson, OR)	5356-FIVI-UK			V: 0	O: 109	O: 98	O: 834 (+2)	4 / 8 (+1)	
Holiday Farm	5357-FM-OR	170,637	11196 (±41)	M: 0	H:8,224 (-15,232)	H: 11 (+1)	H: 372 (+11)	1 / 2 (+1)	
(Lane, OR)	3337-FWI-OR	(+4,064)		V: 0	O: 914 (+914)	O: 34 (+34)	O: 329 (+329)		
Echo Mountain and Kimberling Road Complex	5262 EM OD	-FM-OR 2,552	450/ (.5)	M: 2,629 (-209)	H:1,400 (-2,694)	H: 0	H: 100	0/1	
(Lincoln, OR)	5362-FM-OR		45% (+5)	V: 0	O: 0	O: 0	O: 0	0/1	

<sup>\*</sup> All numbers combined for this complex fire except for the containment percentage

 $(\textit{Evacuations: M} = \textit{Mandatory} \ / \ \textit{V} = \textit{Voluntary; Structures: H} = \textit{Homes and Mixed Commercial/Residential / O} = \textit{Non-residential Commercial/Other Minor Structures})$ 

### Wildfire Summary – OR



Fire Name	FMAG#	Acres	Percent	Evacuations	Struct	Structures (Homes / Other)			
(County, ST)	FINAG #	Burned	Contained	Contained Evacuations		Damaged	Destroyed	Injuries	
			Oregon (1	(11) - Continuation	ņ				
Archie Creek	5365-FM-OR	128,020	20%	M: 1,728 (-267)	H: 687 (-858)	H: 0	H: 111 (+1)	0/0	
(Douglas, OR)	0000-1 WEOK	(+2,522)	2070	V: 0	O: 0	O: 7	O: 2	0,0	
South Obenchain	5007 FM OR	32,814	050/ (LE)	M: 673 (-52)	H: 5,237 (+25)	H: 0	H: 32 (+3)	0/2	
(Jackson, OR)	5367-FM-OR	(+784)	25% (+5)	V: 0	O: 650	O: 0	O: 56 (+5)	0/2	
Riverside	5000 FM OD	405 504	24 3%	M: 70,962	H: 69,296	H: 0	H: 33	2/4	
(Clackamas, OR)	5366-FM-OR	135,524		V: 0	O: 0	O: 0	O: 20	0/1	
Pike Road	5000 FM OR	222	00/	M: 399	H: 1,355	H: 0	H: 2	0.40	
(Tillamook, OR)	5368-FM-OR	220	0%	V: 956	O: 0	O: 0	O: 2	0/0	
Clackamas County Complex	5070 FM OD		20/	M: 80,000	H: Unknown	H: Unknown	H: Unknown	2/0	
(Clackamas, OR)	5370-FM-OR	Unknown	0%	V: 0	O: Unknown	O: Unknown	O: 10	0/0	
Brattain	5070 FM OD	44,800	000( (+0)	M: 600	H: 300	H: 0	H: 1	2/0	
(Lake, OR)	5372-FM-OR	(+5,300)	20% (+3)	V: 0	O: 5	O: 0	O: 0	0/0	
*Slater (Josephine, OR)	5369-FM-OR	Unknown	0%	*Note: Burning along the border of OR & CA – See under CA for fire details					

(Evacuations: M = Mandatory / V = Voluntary; Structures: H = Homes and Mixed Commercial/Residential / O = Non-residential Commercial/Other Minor Structures)

### Wildfire Summary – WA



Fire Name	FMAG #	Acres Percent		Evacuations	Struct	Fatalities /			
(County, ST)	FWIAG #	Burned	Contained	Evacuations	Threatened	Damaged	Destroyed	Injuries	
Washington (1)									
*Cold Springs/Pearl Hill	E2E4 EN4 \A/A	413,322	<b>70%</b> / 94%	M: 450	H: 120	H: 0	H: 96	0.70	
(Douglas and Okanogan, WA)	· · · · · · · · · · · · · · · · · · ·		(+10)	V: 0	O: 65	O: 1	O: 97	0/0	

<sup>\*</sup> All numbers combined for this complex fire except for the containment percentage

(Evacuations: M = Mandatory / V = Voluntary; Structures: H = Homes and Mixed Commercial/Residential / O = Non-residential Commercial/Other Minor Structures)

### Wildfire Summary – Region VIII



Fire Name	FMAG #	Acres	Percent	Evacuations	Struct	ures (Homes /	Fatalities /		
(County, ST)	FWAG#	Burned	Contained	Evacuations	Threatened	Damaged	Destroyed	Injuries	
	Colorado (1)								
Cameron Peak	5040 FM 00	102,596	00/	M: 1,100 (-21)	H: 3,581	H: 0 (-2)	H: 27	0 / 10	
(Larimer, CO)	5349-FM-CO 102		8%	V: 0	O: 4	O: 0	O: 29	0 / 10	

(Evacuations: M = Mandatory / V = Voluntary; Structures: H = Homes and Mixed Commercial/Residential / O = Non-residential Commercial/Other Minor Structures)

### COVID-19 Update



<u>Situation:</u> Upward trajectory in COVID-19 case count continues across 8 (+2) states/territories, with 12 (-3) states/territories in a plateau status, and 35 (+1) states/territories on a downward trajectory. 19,623 Federal employees deployed / activated; 1,630 FEMA employees deployed. (COVID-19 SLB, as of Sep 16)

Nationwide Testing: 99,358,130 (+1,305,003) cumulative (as of Sep 16)

COVID-19 positive cases continue to increase globally (CDC COVID-19 update as of Sep 16)

Confirmed Cases of COVID-19

United States: 6,571,867 (+34,240)Worldwide: 29,356,292 (+236,365)

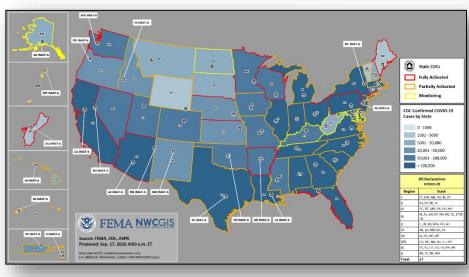
Deaths caused by COVID-19

United States: 195,053 (+961)

Worldwide: 930,260 (+4,272)

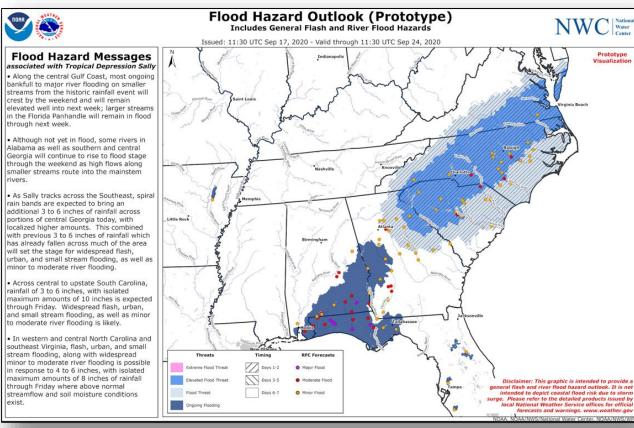
#### Response:

- NRCC conducting COVID response operations
- Region X RRCCs at Level II
- Regions I, II, III, IV, V, & VI RRCCs at Level III
- Regions VII, VIII, & IX RRCCs are rostered
- Regions VII, VIII, & IX COVID-19 working from the Virtual JFO
- Region IV RWC returned to monitoring
- NWC, all remaining RWCs, and MOCs are monitoring



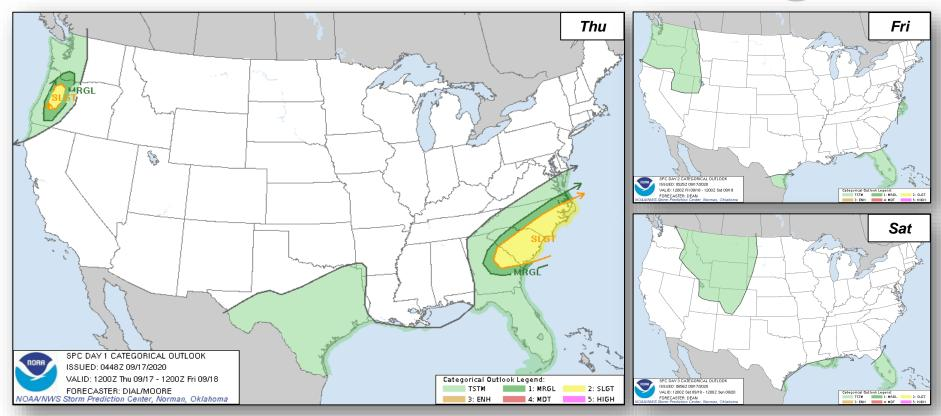
### River Flood Outlook





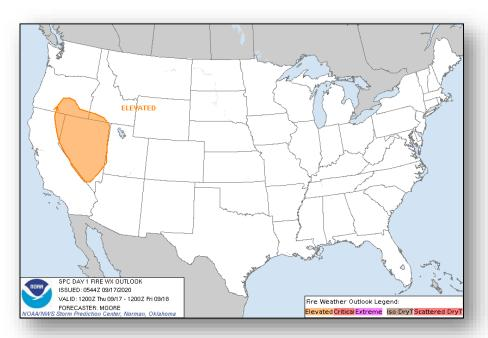
### Severe Weather Outlook

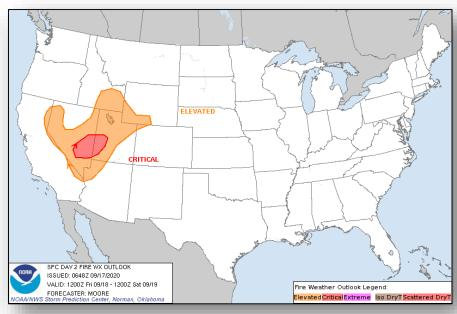




### Fire Weather Outlook







Today Tomorrow

### Joint Preliminary Damage Assessments



	State /		IA	Number o	Number of Counties		
Region	Location	Event	PA	Requested	Complete	Start – End	
	ОТ	Tropical Storm Isaias	IA	8	8 (+2)	8/27 - 9/16	
ı	СТ	Aug 4	PA	8	0	8/27 – TBD	
	ND/	Tropical Storm Isaias	IA	0	0	N/A	
	NY	Aug 4	PA	8	2	8/25 – TBD	
II		Tropical Storm Isaias	IA	0	0	N/A	
	NJ	Aug 4	PA	15	0	9/14 – TBD	
	III MD	Tornado	IA	0	0	N/A	
		Aug 7	PA	1	0	8/29 – TBD	
III		Tropical Storm Isaias	IA	0	0	N/A	
		Aug 4-5	PA	3	0	8/21 – TBD	
		Tropical Storm Isaias	IA	9	0	8/26 – TBD	
	PA	Aug 4-5	PA	11	0	8/26 – TBD	
		Hurricane Isaias	IA	0	0	N/A	
IV	NC	Aug 3	PA	16	16	8/18 – 9/14	
		Hurricane Hanna	IA	6	6	7/29 – 8/20	
	T.V.	Jul 25 and continuing		6	0	7/29 – TBD	
VI	TX	Hurricane Laura Aug 23 and continuing		1	0	9/15 – TBD	
				6	0	9/2 – TBD	
V	10/0	Babb Fire	IA	1	0	9/11 – TBD	
Χ	WA	Sep 7 and continuing	PA	1	0	9/11 – TBD	

### Declaration Requests in Process – 5



State / Tribe / Territory – Incident Description	Туре	IA	РА	НМ	Requested
Poarch Band of Creek Indians – COVID-19 Pandemic	DR	Х	Х		5/15
DE – Tropical Storm Isaias	DR	Х	Х	Х	8/31
ND – Severe Storms and Flooding	DR		Х	Х	8/31
NY – Tropical Storm Isaias	DR		Х	Х	9/3
MD – Tropical Storm Isaias	DR		Х	Х	9/3

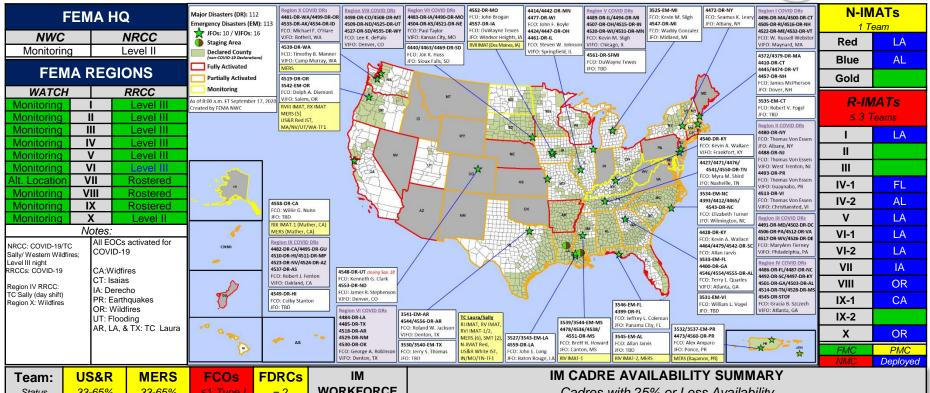
### **Declaration Amendments**



Declaration	Number	Issued	Action
FEMA-4559-DR-LA	10	Sep 14	Adds 3 parishes for debris removal (Cat A), under the Public Assistance program

### FEMA Common Operating Picture





WORKFORCE 33-65% 33-65% ≤1 Tvpe = 2 Status 36 45 10 13.918 Assigned: 10 0 0 3.061 Unavailable 0 15(+2)39 Deployed: 8 (-1) 10 21 (-2) 4,081 / 29% Available:

#### Cadres with 25% or Less Availability

CVR 24% (19/79); DI 19% (13/67); EA 21% (100/466); EHP 18% (119/657); FL 13% (20/156); FM 23% (57/246); HM 19% (232/1,231); LOG 18% (236/1,331); OPS 8% (26/326); PA 23% (716/3,118); PLAN 23% (104/456); SAF 9% (5/55); SEC 23% (28/124)



# FEMA's mission is helping people before, during, and after disasters.

Click <u>here</u> to subscribe to this briefing FEMA.GOV