

FEMA

Daily Operations Briefing

Sunday, September 20, 2020

8:30 a.m. ET

National Current Operations and Monitoring FEMA

Significant Incidents or Threats:

- Tropical Storm Beta
- Wildfires in the western U.S.
- COVID-19

Tropical Activity:

- Atlantic:
 - Tropical Storm Beta
 - Hurricane Teddy CAT 2
 - Tropical Storm Wilfred
 - Disturbance 1 (Post-tropical Cyclone Paulette): Medium (60%)
 - Disturbance 2: Low (10%)
- · Eastern Pacific:
 - Disturbance 1 (Invest 93E): High (90%)
- Central Pacific: No new tropical cyclones are expected during the next five days
- Western Pacific: No activity affecting U.S. interests

Declaration Activity: None

Tropical Storm Beta

Advisory #11A as of 8:00 a.m. ET

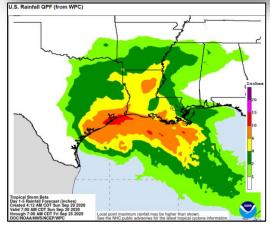
- 200 miles SE of Galveston, TX
- Moving WNW at 3 mph
- On the forecast track, the center will move towards the coast of TX and will likely move inland Monday or Monday night
- · Maximum sustained winds 60 mph
- Little change in strength is forecast during the next couple of days before it reaches the Texas coast; weakening is anticipated once it moves inland
- Tropical storm force winds extend 195 miles

Watches/Warnings:

- Storm Surge Warning: Port Aransas, TX, to Rockefeller Wildlife Refuge, LA, including Copano Bay, Aransas Bay, San Antonio Bay, Matagorda Bay, Galveston Bay, Sabine Lake, and Lake Calcasieu
- Tropical Storm Warning: Port Aransas, TX to Morgan City, LA
- **Tropical Storm Watch**: Port Mansfield to Port Aransas, TX <u>Hazards Affecting Land:</u>
- Rainfall accumulations: 8-12 inches, isolated 20 inches, from the middle TX coast to southern LA; 4-8 inches into Lower Mississippi Valley by mid-week; flash and urban flooding likely; minor to isolated moderate river flooding





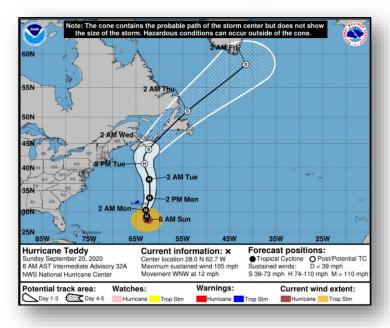


Hurricane Teddy



(CAT 2) Advisory #32A as of 8:00 a.m. ET

- 320 miles SSE of Bermuda
- Moving WNW at 12 mph
- · Maximum sustained winds 105 mph
- Little change in strength is expected to today
- Expected to remain a large and powerful hurricane through Monday, then become a strong post-tropical cyclone on Tuesday
- · Hurricane force winds extend outward up to 80 miles
- · Tropical storm force winds extend 205 miles




Tropical Storm Wilfred

FEMA

Advisory #8 as of 5:00 a.m. ET

- 1,200 miles W of Cabo Verde Islands
- Moving WNW at 16 mph
- · Maximum sustained winds 40 mph
- Weakening is anticipated; not expected to last more than another couple of days, could dissipate as soon as later today
- Tropical storm force winds extend 45 miles



Tropical Outlook – Atlantic

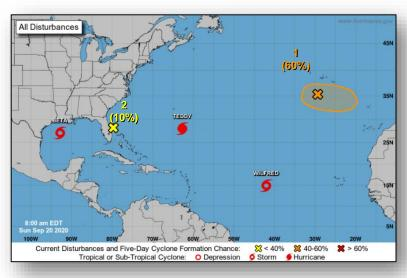


Disturbance 1 (Post-Tropical Cyclone Paulette) (as of 8:00 a.m. ET)

- A few hundred miles S of the Azores
- Could develop tropical or subtropical characteristics during the next day or so
- Formation chance through 48 hours: Medium (60%)
- Formation chance through 5 days: Medium (60%)

Disturbance 2 (as of 8:00 a.m. ET)

- Located just off the coast of east-central FL
- Expected to move inland over FL or dissipate later today
- · Significant development is not anticipated
- Formation chance through 48 hours: Low (10%)
- Formation chance through 5 days: Low (10%)

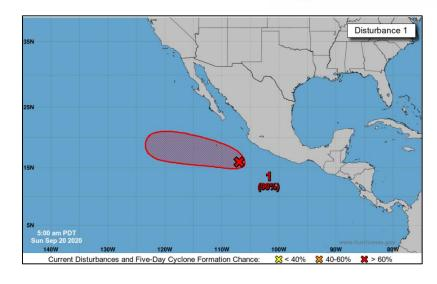


Tropical Outlook – Eastern Pacific



Disturbance 1 (Invest 93E) (as of 8:00 a.m. ET)

- A couple of hundred miles SSW of Manzanillo, Mexico
- Moving WNW at 10 mph
- A tropical depression is expected to form during the next day or so
- Formation chance through 48 hours: High (80%)
- Formation chance through 5 days: High (90%)



Tropical Outlook – Central Pacific





Wildfire Summary – CA



Fire Name	EMAC #	Acres	Percent	Francisco	Structure	Fatalities /				
(County, ST)	FMAG #	Burned	Contained	Evacuations	Threatened	Damaged Destroyed		Injuries		
	California (6)									
Creek	E240 EM CA	271,938	25% (+3)	M: 9,017	H: 8,063	H: 44	H: 559 (+45)	0 / 04		
(Fresno and Madera, CA)	5348-FM-CA	(+23,682)	25% (+3)	V: 0	O: 0	O: 27	O: 283 (-273)	0 / 21		
El Dorado	5040 FM OA	3-FM-CA 22,439 (+368)	59% (-6)	M: 3,467	H: 26,031	H: 2	H: 4	0 / 13 (+1)		
(San Bernardino, CA)	5348-FM-CA			V: 0	O: 1,106	O: 4	O: 6			
Slater	5004 514 04	5004 FM 0A	5004 FM 0A	4.40.000	400((M: 2,100	H: 5,058 (-62)	H: 10	H: 202	2/0
(Siskiyou, CA)	5361-FM-CA	146,698	18% (+5)	V: 0	O: 0	O: 1	O: 236	2/0		
North Complex	5363-FM-CA	289,981	000((-0)	M: 8,600 (-2,400)	H: 3	H: 0	H: 0	45.70		
(Includes Bear Fire) (Butte, Plumas, and Yuba, CA)	(Bear Fire)	(+2,627)	62% (+8)	V: 0	O: 6	O: 0	O: 0	15/9		
SQF Complex	5373-FM-CA	133,488	140/ (+2)	M: 3,483	H: 3,188 (+3,188)	H: 0	H: 150 (+150)	0/14		
(Tulare, CA)	3373-FIVI-CA	(+4,586)	14% (+2)	V: 0	O: 0	O: 0	O: 0	0 / 14		
Bobcat	5374-FM-CA	93,842	15%	M: 4,000	H: 6,076 (-2,000)	H: 0	H: 0	0 / 4 (+1)		
(Los Angeles, CA)	3374-1 WI-CA	(+21,085)	13/0	V: 0	O: 159	O: 0	O: 0	074(+1)		

Wildfire Summary – OR



Fire Name (County, ST)	FMAG #	Acres Burned	Percent Contained	Evacuations	Structures Threatened Da	(Homes / O	ther) Destroyed	Fatalities / Injuries
Oregon (8)								
*Beachie Creek/Lionshead Complex	5356-FM-OR	391,016	25% (+5) /	M: 2,942	H: 9,437	H: 106	H: 734	4/8
(Marion, Clackamas, Linn, and Jefferson, OR)	5550-FIVI-OK	(+773) 10%		V: 0	O: 109	O: 98	O: 834	4/0
Holiday Farm	5357-FM-OR	173,025	14% (+2)	M: Unknown	H: 3,667 (-1860)	H: 25	H: 431	1/3
(Lane, OR)		170,020	/3 (12)	V: 0	O: 916 (-465)	O: 40	O: 337	., 0
Echo Mountain and Kimberling		2.552	750/ (140)	M: 1,339	H: 590	H: 22	H: 293	0/1
Road Complex (Lincoln, OR) - FINAL	5362-FM-OR	2,552	75% (+10)	V: 0	O: 0	O: 0	O: 0	0/1

(Evacuations: M = Mandatory / V = Voluntary; Structures: H = Homes and Mixed Commercial/Residential / O = Non-residential Commercial/Other Minor Structures)

^{*} All numbers combined for this complex fire except for the containment percentage

Wildfire Summary – OR



Fire Name	FMAG # Acres Percent Evacuation		Evacuations	Structu	Fatalities /					
(County, ST)	FINAG #	Burned	Contained	ontained		Damaged	Destroyed	Injuries		
	Oregon (8) - Continuation									
Archie Creek	5365-FM-OR	130,488	000((+0)	M: 1,077	H: 471	H: 0	H: 111	1 (11) / 0		
(Douglas, OR)	3303-1 W-OK	(+59)	38% (+6)	V: 0	O: 0	O: 7	O: 2	1 (+1) / 0		
South Obenchain	5367-FM-OR	22 022	4F0/ (+)	M: 725	H: 5,237	H: 0	H: 32	0.70		
(Jackson, OR)	5307-FIVI-OR	32,833	45% (+)	V: 0	O: 650	O: 0	O: 56	0/3		
Riverside	5000 FM OD	137,880	000((,47)	M: 70,692 (-270)	H: 24,705	H: 10	H: 57	0/0		
(Clackamas, OR)	5366-FM-OR	(+15)	20% (+17)	V: 0	O: 0	O: 9	O: 186	0/2		
Brattain	5272 FM OD	47,421	47,421	47,421	400/ (. 5)	M: 600	H: 300	H: 0	H: 1	0.70
(Lake, OR) - FINAL	(Lake, OR) - FINAL 5372-FM-OR		49% (+5)	V: 0	O: 5	O: 0	O: 0	0/0		
*Slater (Josephine, OR)	5369-FM-OR	Unknown	0%	*Note: Burning along	the border of OR & CA –	See under CA for	fire details			

Note: Two Oregon fires (Pike Road & Clackamas County Complex) have been removed from the summary. No official reporting has been available for either fire since Sep 11. Open source media indicates no further evacuations or threat.

Wildfire Summary – CO



Fire Name	EMAC #	FMAG # Acres Percent Evacuations		Structures (Homes / Other)			Fatalities /		
(County, ST)	FINIAG #	Burned	Contained	Evacuations	Threatened	Damaged	Destroyed	Injuries	
Colorado (1)									
Cameron Peak	5240 FM CO	102,596	450/ / 2)	M: 2,630 (+760)	H: 3,581	H: 0	H: 27 (+2)	0 / 12 / 1)	
(Larimer, CO)	1 5344=HV/=(()		15% (-3)	V: 0	O: 0	O: 0	O: 29	0 / 12 (-1)	

(Evacuations: M = Mandatory / V = Voluntary; Structures: H = Homes and Mixed Commercial/Residential / O = Non-residential Commercial/Other Minor Structures)

COVID-19 Update



<u>Situation:</u> Upward trajectory in COVID-19 case count continues across 15 states/territories, with 10 states/territories in a plateau status, and 30 states/territories on a downward trajectory. 19,266 Federal employees deployed / activated; 1,527 FEMA employees deployed. (COVID-19 SLB, as of Sep 18)

Nationwide Testing: 101,427,652 cumulative (as of Sep 18)

COVID-19 positive cases continue to increase globally (CDC COVID-19 update as of Sep 19)

Confirmed Cases of COVID-19

United States: 6,706,374 (+49,575)

o Worldwide: 30,295,744 (+311,133)

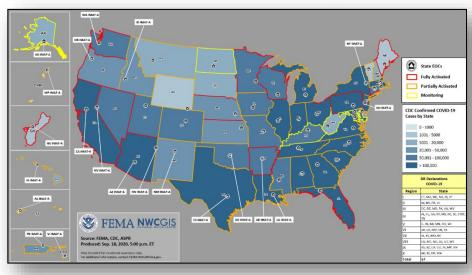
Deaths caused by COVID-19

United States:198,099 (+983)

Worldwide: 947,933 (+5,307)

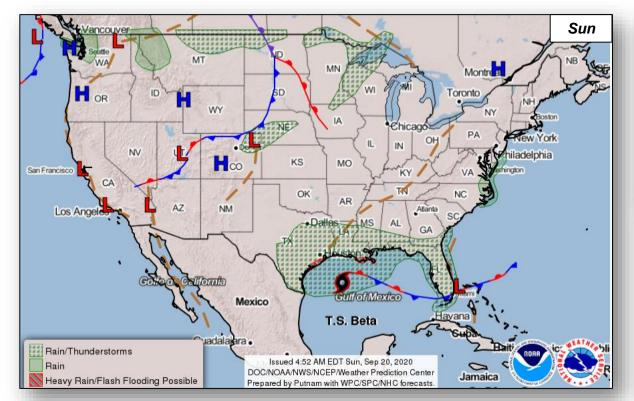
Response:

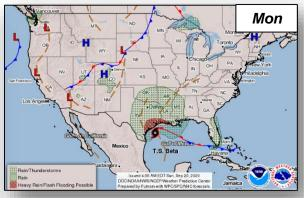
- NRCC conducting COVID response operations
- Regions I, II, III, IV, V, VI, & X RRCCs at Level III
- · Regions VII, VIII, & IX RRCCs are rostered
- Regions VII, VIII, & IX COVID-19 working from the Virtual JFO
- NWC, all RWCs, and MOCs are monitoring

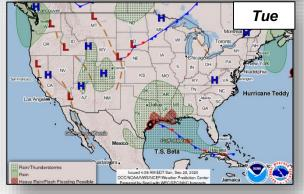


National Weather Forecast



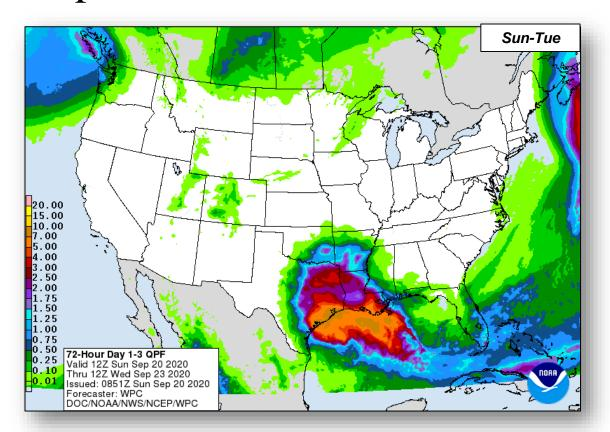






Precipitation & Excessive Rainfall











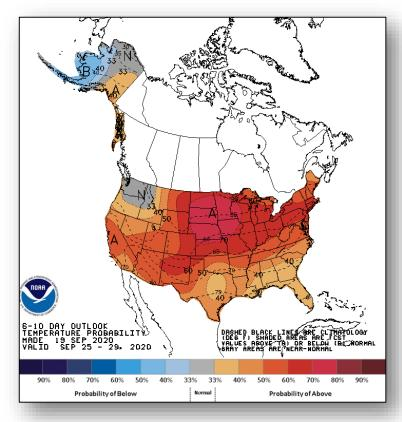




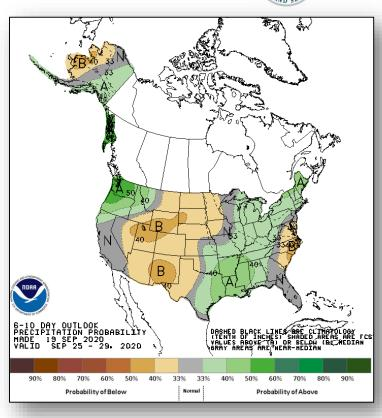
Tue

Long Range Outlooks – Sep 25 - 29





6-10 Day Temperature Probability




6-10 Day Precipitation Probability

Space Weather



	Space Weather Activity	Geomagnetic Storms	Solar Radiation	Radio Blackouts
Past 24 Hours	None	None	None	None
Next 24 Hours	None	None	None	None

For further information on NOAA Space Weather Scales refer to: http://www.swpc.noaa.gov/noaa-scales-explanation
For further information on Sunspot Activity refer to: https://www.swpc.noaa.gov/phenomena/sunspotssolar-cycle





Joint Preliminary Damage Assessments



D	State /	Front		Number o	Number of Counties		
Region	Location	Event	PA	Requested	Complete	Start – End	
	СТ	Tropical Storm Isaias	IA	8	8	8/27 – 9/16	
l	Ci	Aug 4	PA	8	0	8/27 – TBD	
	NY	Tropical Storm Isaias	IA	0	0	N/A	
	INT	Aug 4	PA	8	3 (+1)	8/25 – TBD	
II	NJ	Tropical Storm Isaias	IA	0	0	N/A	
	INJ	Aug 4	PA	15	0	9/14 – TBD	
	DE	Tornado	IA	0	0	N/A	
	DE	Aug 7	PA	1	0	8/29 – TBD	
III	MD	Tropical Storm Isaias Aug 4-5	IA	0	0	N/A	
	MD		PA	3	0	8/21 – TBD	
	DA.	Tropical Storm Isaias	IA	9	1 (+1)	8/26 – TBD	
	PA	Aug 4-5	PA	11	0	8/26 – TBD	
D./	No	Hurricane Isaias	IA	0	0	N/A	
IV	NC	Aug 3	PA	16	16	8/18 – 9/14	
		Hurricane Hanna	IA	6	6	7/29 – 8/20	
\ /I	TV	Jul 25 and continuing	PA	6	0	7/29 – TBD	
VI	TX	Hurricane Laura	IA	1	0	9/15 – TBD	
		Aug 23 and continuing	PA	10	0	9/2 – TBD	
Х	WA	Babb Fire	IA	1	0	9/11 – TBD	
^	VVA	Sep 7 and continuing	PA	1	0	9/11 – TBD	

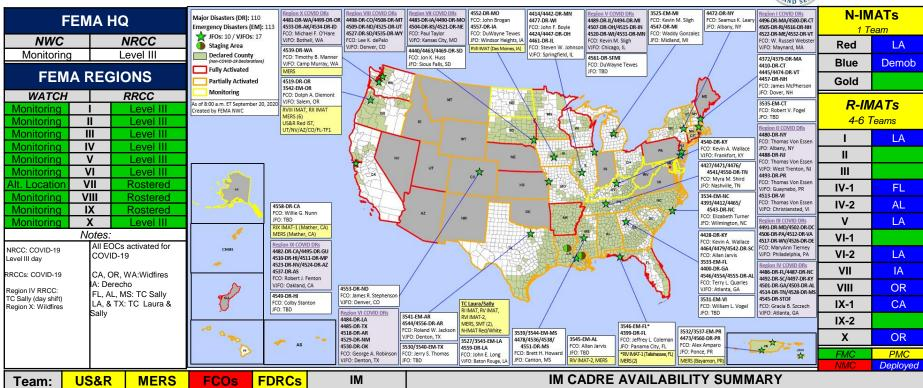
Declaration Requests in Process – 8



State / Tribe / Territory – Incident Description	Туре	IA	РА	НМ	Requested
Poarch Band of Creek Indians – COVID-19 Pandemic	DR	Х	Х		5/15
DE – Tropical Storm Isaias	DR	Х	Х	Х	8/31
ND – Severe Storms and Flooding	DR		Х	Х	8/31
NY – Tropical Storm Isaias	DR		Х	Х	9/3
MD – Tropical Storm Isaias	DR		Х	Х	9/3
WA – Wildfires and Straight-Line Winds	DR	Х	Х	Х	9/16
AL – Hurricane Sally (Expedited)	DR	Х	Х	Х	9/18
FL – Hurricane Sally (Expedited)	DR	Х	Х	Х	9/18

FEMA Common Operating Picture





Team:	US&R	MERS	FCOs	FDRCs	IM
Status	33-65%	33-65%	≤1 <i>Type I</i>	= 2	WORKFORCE
Assigned:	28	36	45	10	13,952 🔞
Unavailable	9	0	0	0	3,205 ▼
Deployed:	7 (+1)	13 (-4)	39	8	6,920 ▼
Available:	12 (-1)	23 (+4)	6	2	3,827/ 27% ▲

IM CADRE AVAILABILITY SUMMARY Cadres with 25% or Less Availability

CVR 25% (20/81); DI 22% (15/67); EA 21% (96/467); EHP 18% (119/657); FL 14% (22/156);

FM 23% (57/246); HM 19% (234/1,240); LOG 18% (242/1,334); OPS 10% (32/323); PA 20% (634/3,129); PLAN 23% (162/457); SAF 13% (7/55)



FEMA's mission is helping people before, during, and after disasters.

Click <u>here</u> to subscribe to this briefing FEMA.GOV