

## **FEMA**

## **Daily Operations Briefing**

Tuesday, January 7, 2020

8:30 a.m. EST

### National Current Operations & Monitoring



#### **Significant Incidents or Threats:**

Earthquake – Puerto Rico M6.4; several aftershocks

**Declaration Activity:** None

### Earthquake (M6.4) – Puerto Rico



<u>Situation</u>: At 3:24 a.m. an earthquake (M6.4) occurred approximately 8.4 miles west-southwest of Ponce, Puerto Rico at a depth of 6 miles; numerous aftershocks reported. An MMI of VII (very strong shaking) has been issued affecting 2k. ORANGE SHAKEMAP was issued for economic losses; YELLOW PAGER for fatalities has been issued.

#### Impacts:

#### Safety & Security:

- Multiple roadways have reported debris from falling rocks
- Significant structural damage reported, total damage unknown at this time Health & Medical:
- Media reporting one fatality; no confirmed injuries
- · One hospital evacuated for precautionary measure
- Two shelters open with 43 occupants

#### Energy:

 For protective measure, Puerto Rico Electric Power Authority reported all power plants are offline after its "auto protection" systems had been activated

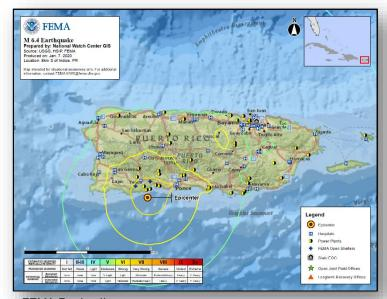
#### State / Local Response:

- · Puerto Rico EOC Partial Activation
- The Governor of Puerto Rico declared a State of Emergency; the Governor activated the National Guard

#### **FEMA / Federal Response:**

#### FEMA HQ:

- · ROC is activated
- US&R activated (FL TF-2)
- NWC at Steady State and continues to monitor



#### FEMA Region II:

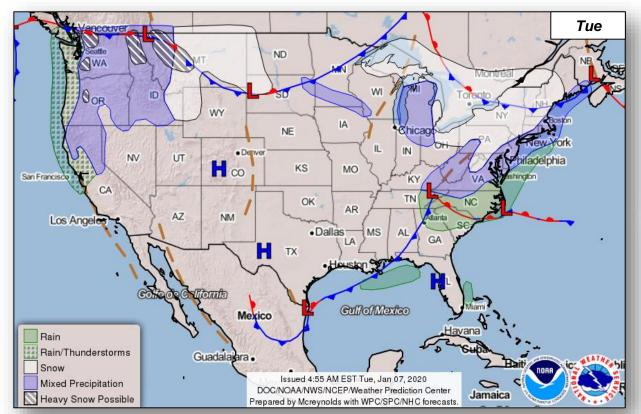
- · RRCC activated to Level III
- · RWC at Steady State; continues to monitor
- IMAT A
- · ESFs and DCEs on call

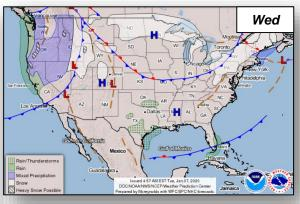
#### Deployed:

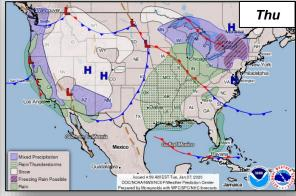
- National IMAT Blue
- o DECC
- MFRS
- Recovery Assistance Team augmented
- ESF 3 Infrastructure Assessment Planning and Response Team (PRT) deployed

### National Weather Forecast



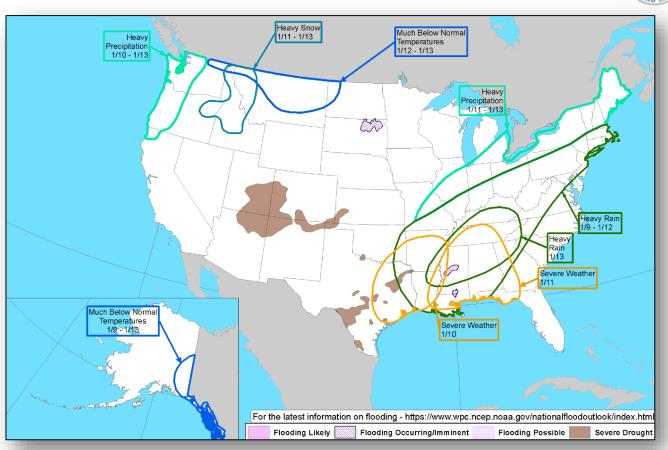






### Hazards Outlook – Jan 9-13



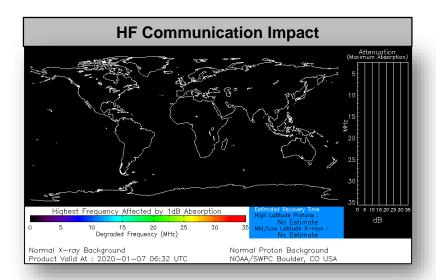



### Space Weather



	Space Weather Activity	Geomagnetic Storms	Solar Radiation	Radio Blackouts
Past 24 Hours	None	None	None	None
Next 24 Hours	None	None	None	None

For further information on NOAA Space Weather Scales refer to: <a href="http://www.swpc.noaa.gov/noaa-scales-explanation">http://www.swpc.noaa.gov/noaa-scales-explanation</a>





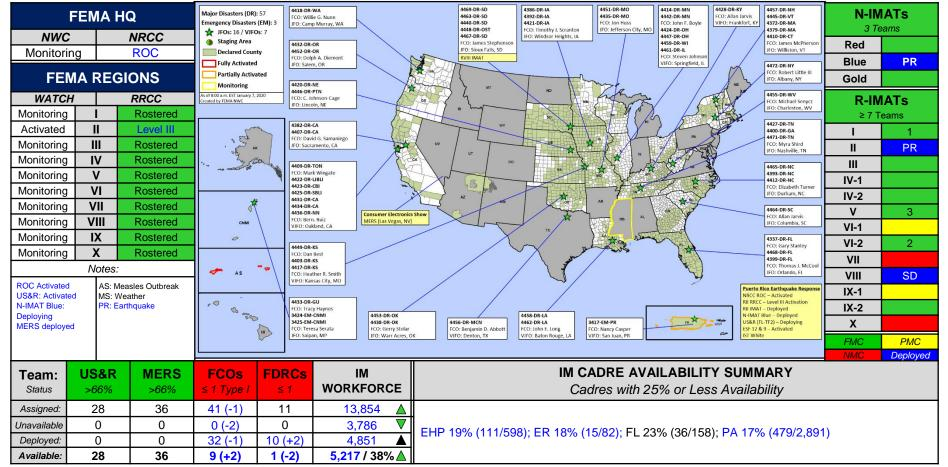
### Declaration Requests in Process – 5



State / Tribe / Territory – Incident Description	Туре	IA	РА	НМ	Requested
AK – Swan Lake Fire	DR		Х	Х	Nov 25
NE – Severe storms, Tornados, Straight-line, Winds and Flooding (APPEAL)	DR	Х	Х	Х	Oct 21/Dec 4
ND – Flooding	DR		Х	Х	Dec 13
AR – Severe Storm, Straight-line Winds, and a Tornado			Х	Х	Dec 18
VT – Severe Storm and Flooding	DR	Х	Х	Х	Dec 20

### FEMA Common Operating Picture







# FEMA's mission is helping people before, during, and after disasters.