

FEMA

Daily Operations Briefing

Monday, October 5, 2020

8:30 a.m. ET

National Current Operations and Monitoring FEMA

Significant Incidents or Threats:

- Excessive Rainfall Florida
- Wildfires Western U.S.
- COVID-19

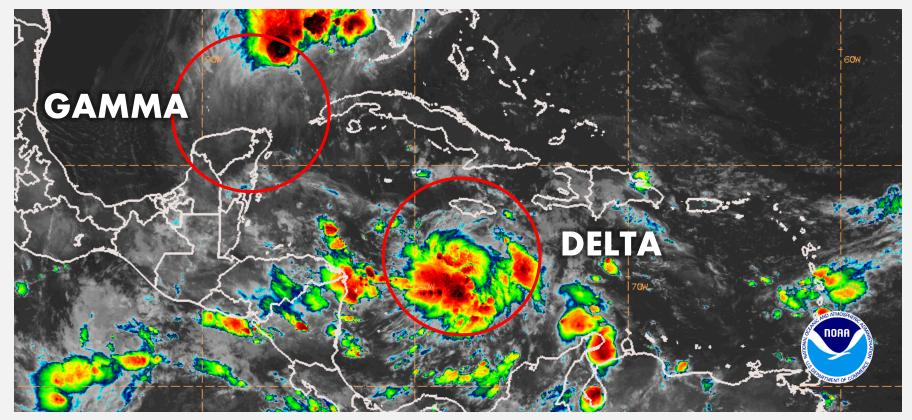
Tropical Activity:

- Atlantic:
 - Tropical Storm Delta
 - Tropical Storm Gamma
- Eastern Pacific:
 - Tropical Storm Marie
 - Disturbance 1: High (80%)
 - Disturbance 2: Low (10%)
- Central Pacific: No new tropical cyclones expected during the next five days
- Western Pacific: No activity affecting U.S. interests

Declaration Activity: None

Atlantic Overview

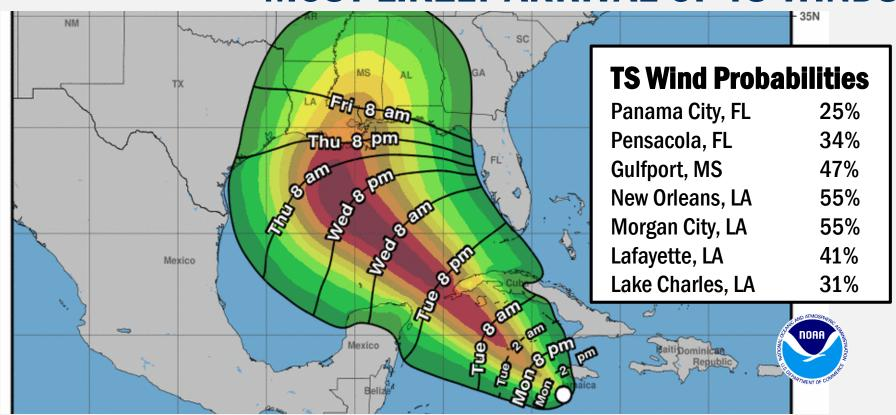
SATELLITE LOOP



Tropical Storm Delta FORECAST TRACK

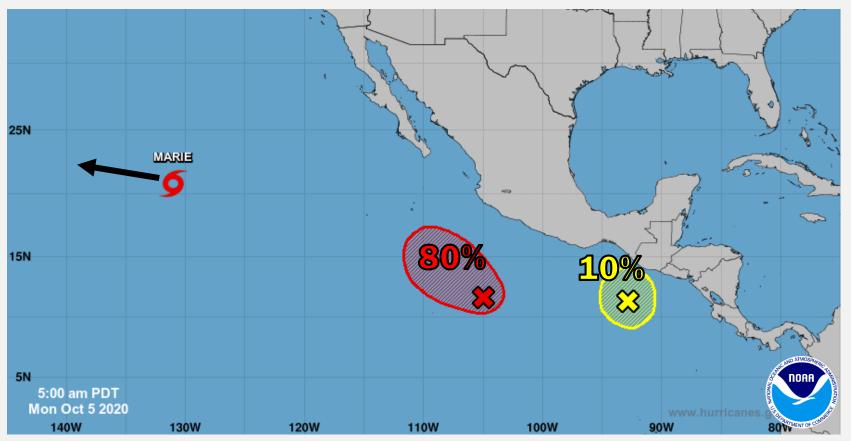


Tropical Storm Delta Most Likely Arrival of ts winds



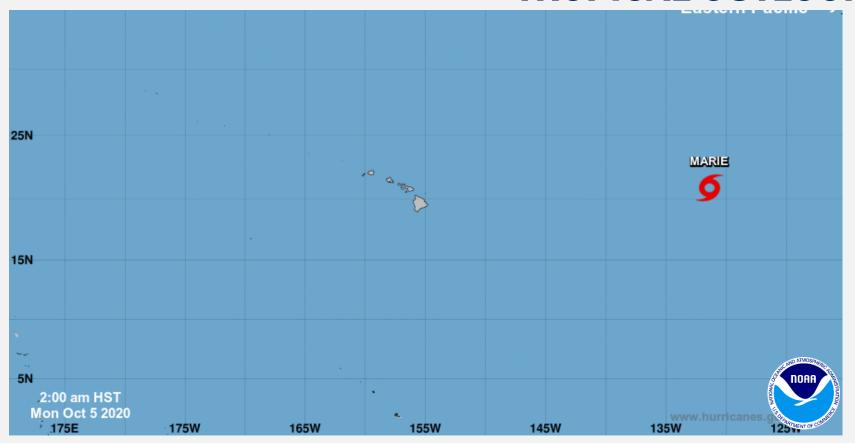
East Pacific Overview

TROPICAL OUTLOOK



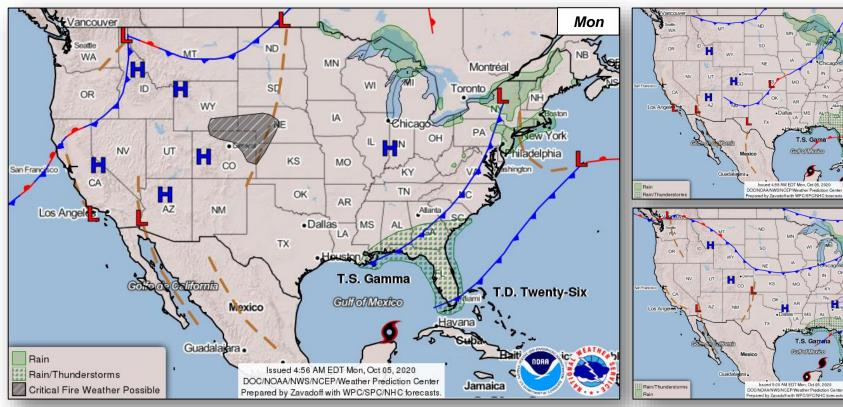
Central Pacific Overview

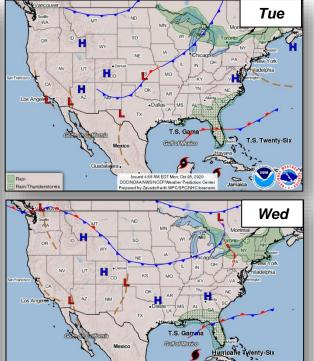
TROPICAL OUTLOOK



National Weather Forecast

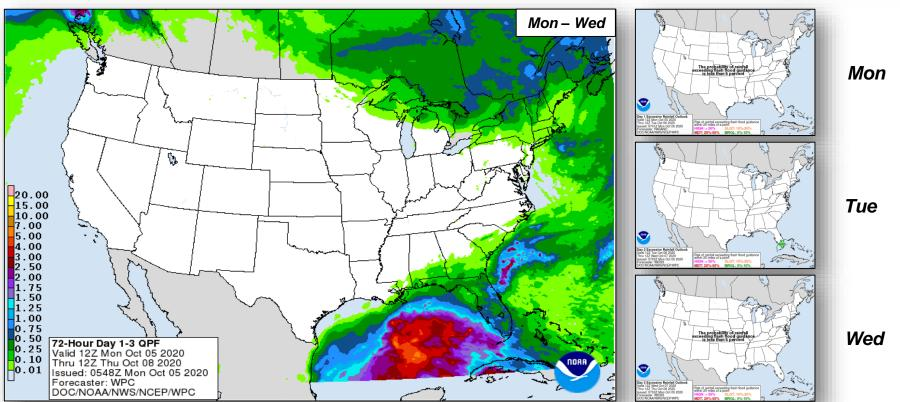






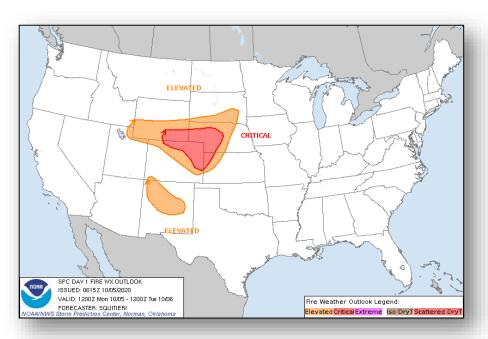
Precipitation & Excessive Rainfall

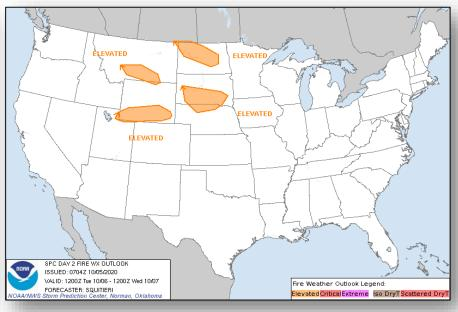




Fire Weather Outlook







Today Tomorrow

Wildfires – Western US



<u>Situation:</u> Of the over 7 million acres burned, the National Watch Center continues to track 11 active fires that have burned nearly 2 million acres from the West Coast to the Rocky Mountains. Mandatory evacuations continue throughout the impacted regions. No reported unmet needs.

FEMA Region VIII: FMAGs (1 - CO, 1 - WY)

- Acreage burned (FMAGs only): 273,378 (+10,823)
- Homes / structures threatened: 3,881 / 0
- Homes / structures damaged: 0 / 0
- Homes / structures destroyed: 57 / 60
- Fatalities / Injuries: 0 / 23 (+1)
- Evacuations: 7.328

FEMA Region IX: 7 FMAGs (CA)

- Acreage burned (FMAGs only): 1,185,351 (+8,221)
- Homes / structures threatened: 36,666 (-131) / 6,716 (+18)
- Homes / structures damaged: 298 (+17) / 226 (+19)
- Homes / structures destroyed:
 3,148 (+100) / 2,303 (+99)
- Fatalities / Injuries: 21 / 75 (+2)
- Evacuations: 59,442 (-544)

FEMA Region X: 2 FMAGs (OR)

- Acreage burned (FMAGs only): 397,638 (+378)
- Homes / structures threatened: 522 / 59
- Home / structures damaged: 120 / 110
- Homes / structures destroyed: 750 / 853
- Fatalities / Injuries: 5 / 17 (+1)
- Evacuations: 2,942



State Response

 CA, OR, & WA EOCs at Full Activation (COVID-19 & Wildfires)

Federal Response

- Declarations approved 2 DRs
- Declarations requested 1 DR
- Region IX RWC monitoring
 - IMAT deployed to CA EOC (Wildfires)
- Region X RRCC: Level III (Wildfires & COVID-19)
 - IMAT deployed to OR EOC
 - ESF-13 activated; 1 IMT (Eugene) and 2 QRTs deployed to OR (Medford & Eugene)
- EPA conducting Rapid Needs Assessments for 2 counties in CA
- MERS: Mather, CA; Salem, OR;
 McKenzie River Outreach Site, OR

Wildfire Summary – Region VIII



Fire Name	FMAG#	Acres	Percent Contained	Evacuations	Struct	Fatalities /			
(County, ST)	FWAG#	Burned		Evacuations	Threatened	Damaged	Destroyed	Injuries	
Colorado (1)									
Cameron Peak	5349-FM-CO	126,251 (+536)	42% (+2)	M: 5,888	H: 3,581	H: 0	H: 28	0 / 22 (14)	
(Larimer, CO)				V: 376	O: 0	O: 0	O: 29	0 / 22 (+1)	
Wyoming (1)									
Mullen (Carbon and Albany, WY)	I 53/5-FM-W/Y I	147,127	140/ (+2)	M: 1,440	H: 300	H: 0	H: 29	0 / 4	
		5375-FIVI-VV Y (+10	(+10,287)	14% (+3)	37) 14% (+3)	V: 0	O: 0	O: 0	O: 31

Wildfire Summary – Region IX



Fire Name		Acres Burned	Percent Contained		Structure	Fatalities			
(County, ST)	FMAG #			Evacuations	Threatened	Damaged	Destroyed	Injuries	
			Ca	lifornia (7)		i e			
Creek	5348-FM-CA	316,673 (+3,013)	49%	M: 300 (-790)	H: 119 (-257)	H: 44	H: 567	0/33	
(Fresno and Madera, CA)				V: 0	O: 0	O: 27	O: 289		
*Slater	5361-FM-CA 5369-FM-OR	155,004 (+190)	62% (+7)	M: 50	H: 150	H: 10	H: 202	2 / 5 (+2)	
(Siskiyou, CA, Josephine, OR)				V: 0	O: 0	O: 1	O: 238		
North Complex (& Bear Fire) (Butte, Plumas, and Yuba, CA)	5363-FM-CA (Bear Fire)	318,724 (+1,265)	83%	M: 17,800	H: 12,000	H: 51	H: 1,523	15 / 13	
				V: 0	O: 3,030	O: 68	O: 829		
SQF Complex (Tulare, CA)	5373-FM-CA	157,987 (+1,552)	65% (+5)	M: 300	H: 0	H: 10	H: 173	0 / 17	
				V: 0	O: 0	O: 2	O: 55		
Bobcat		115,758	1 88% (±4)	M: 4,000	H: 6,076	H: 28	H: 87	0/6	
(Los Angeles, CA)	5374-FM-CA	(+751)		V: 0	O: 159	O: 19	O: 84		
Glass (Napa and Sonoma, CA)	5376-FM-CA	64,900 (+1,450)	26% (+11)	M: 36,803 (+331)	H: 18,258 (+154)	H: 140 (+15)	H: 495 (+94)	0.40	
				V: 0	O: 3,527 (+18)	O: 97 (+19)	O:707 (+92)	0/0	
Zogg	5377-FM-CA	56,305 (+137)	70% (+4)	M: 189 (-85)	H: 63 (-28)	H: 15 (+1)	H: 101 (+6)	4/4	
(Shasta, CA)				V: 0	O: 0	O: 12	O: 101 (+7)	4/1	

Wildfire Summary – Region X



Fire Name	FMAG#	Acres Burned	Percent Contained	Evacuations	Structur	Fatalities /			
(County, ST)	FINAG#				Threatened	Damaged	Destroyed	Injuries	
	Oregon (2)								
*Beachie Creek/Lionshead Complex	5356-FM-OR	397,638 (+378)	59% / 45% (+2)	M: 2,942	H: 522	H: 120	H: 750	5 / 17 (+1)	
(Marion, Clackamas, Linn, and Jefferson, OR)				V: 0	O: 59	O: 110	O: 853		
Riverside - <i>FINAL</i> (Clackamas, OR)	5366-FM-OR 138,0	129 095	38,085 57% (+3)	M: 0	H: 0	H: 10	H: 56	0/3	
		136,065		V: 0	O: 0	O: 9	O: 83	0/3	

^{*} All numbers combined for this complex fire except for the containment percentage

COVID-19 Update



<u>Situation:</u> Upward trajectory in COVID-19 case count continues across 29 states/territories, with 8 states/territories in a plateau status, and 19 states/territories on a downward trajectory. 16,763 National Guard deployed / activated; 1,293 FEMA employees deployed. (COVID-19 SLB, as of Oct 2)

Nationwide Testing: 115,475,943 cumulative (as of Oct 2)

COVID-19 positive cases continue to increase globally (CDC COVID-19 as of Oct 4)

Confirmed Cases of COVID-19

United States: 7,359,952 (+49,327)Worldwide: 34,804,348 (+304,443)

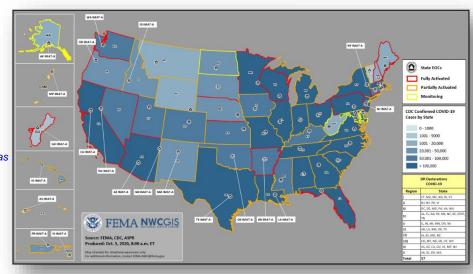
Deaths caused by COVID-19

o United States: 208,821 (+703)

Worldwide: 1,030,738 (+5,000)

Response:

- NRCC conducting COVID response operations
- Regions I, II, III, V, VI, & X RRCCs at Level III
- Regions IV, VII, VIII, & IX RRCCs are rostered
- Regions VII, VIII, & IX COVID-19 working from the Virtual JFO
- NWC, all RWCs, and MOCs are monitoring



Joint Preliminary Damage Assessments



Region	State /	Event	IA	Number o	of Counties	Start – End
Region	Location	Event	PA	Requested	Complete	Start – End
	NY	Tropical Storm Isaias		0	0	N/A
l "	IN Y	Aug 4	PA	8	3	8/25 – TBD
"	PR	Thunderstorms Sep 13		1	1	9/28 – 10/2
	PK			0	0	TBD – TBD
	MD	Tropical Storm Isaias		0	0	N/A
	MD	Aug 4-5	PA	21	2	8/21 – TBD
""	D.A.	Tropical Storm Isaias Aug 4-5	IA	9	2	8/26 – TBD
	PA		PA	11	0	8/26 – TBD
		Hurricane Hanna Jul 25 and continuing Hurricane Laura Aug 23 and continuing	IA	6	6	7/29 – 8/20
\ \ \ \ \ \ \ \ \ \ \ \ \ \ \ \ \ \ \	TV		PA	6	0	7/29 – TBD
VI	TX		IA	8	0	9/15 – TBD
			PA	10	0	9/2 – TBD
VIII	LIT	High Winds	IA	0	0	N/A
VIII	UT	Sep 8-9		4	0	9/14 – TBD
V	WA & OTOD:	Multiple Wildfires Sep 7 and continuing		1	1	9/11 – 9/15
Х	WA & CTCR*			13	0	9/28 – TBD

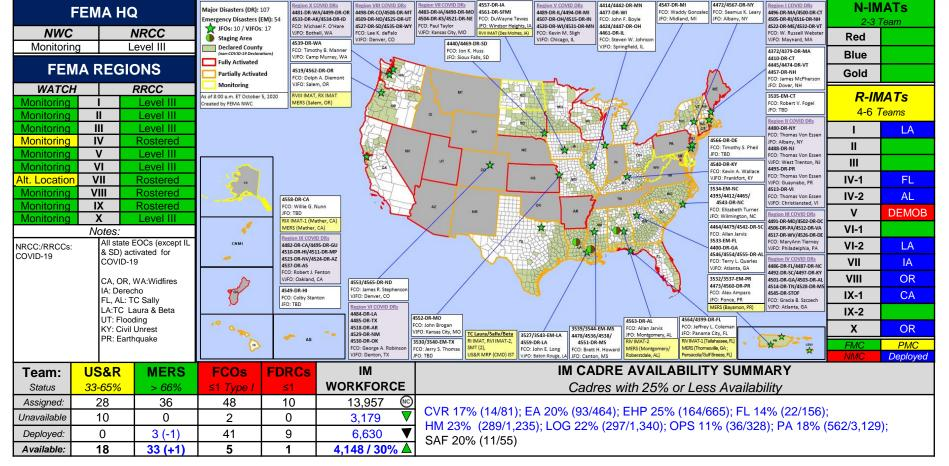
Declaration Requests in Process – 8



State / Tribe / Territory – Incident Description	Туре	IA	РА	НМ	Requested
Poarch Band of Creek Indians – COVID-19 Pandemic	DR	Х	Χ		5/15
MD – Tropical Storm Isaias	DR		Х	Х	9/3
WA – Wildfires and Straight-Line Winds	DR	Х	Х	Х	9/16
NC – Hurricane Isaias	DR		Х	Х	9/23
NJ – Tropical Storm Isaias	DR		Х	Х	9/28
CA - Wildfires	DR	Χ	Х	Х	9/28
CT – Tropical Storm Isaias	DR		Х	Х	9/30
TX – Hurricane Hanna	DR		Х	Х	9/30

FEMA Common Operating Picture







FEMA's mission is helping people before, during, and after disasters.

Click <u>here</u> to subscribe to this briefing FEMA.GOV