

# FEMA

## Daily Operations Briefing

Tuesday, October 6, 2020

8:30 a.m. ET

## National Current Operations and Monitoring FEMA

#### **Significant Incidents or Threats:**

- Excessive Rainfall Florida
- Wildfires Western U.S.
- COVID-19

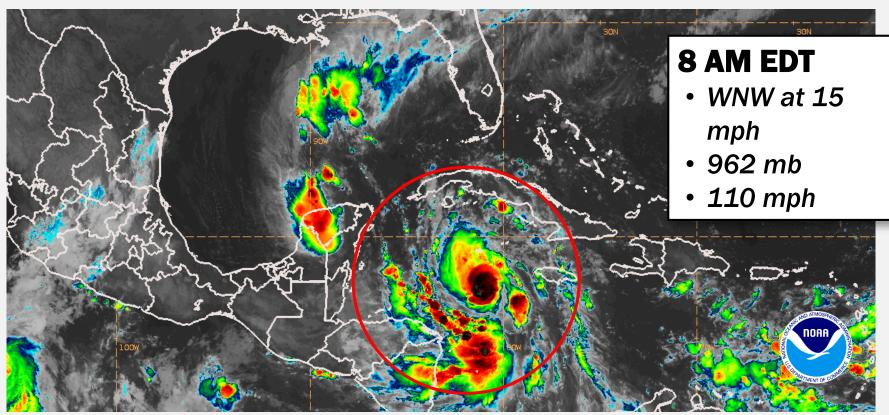
#### **Tropical Activity:**

- Atlantic:
  - Hurricane Delta
- Eastern Pacific:
  - Tropical Storm Marie
  - Tropical Storm Norbert
  - Disturbance 1: Low (10%)
  - Disturbance 2: Low (20%)
- Central Pacific: No new tropical cyclones expected during the next five days
- Western Pacific: No activity affecting U.S. interests

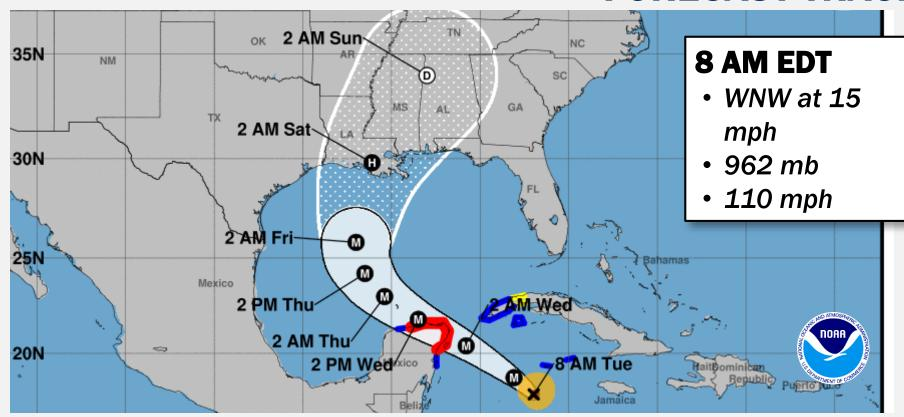
#### **Declaration Activity:**

- Request: Major Disaster Declaration TX
- 3 Amendments

# Hurricane Delta SATELLITE LOOP

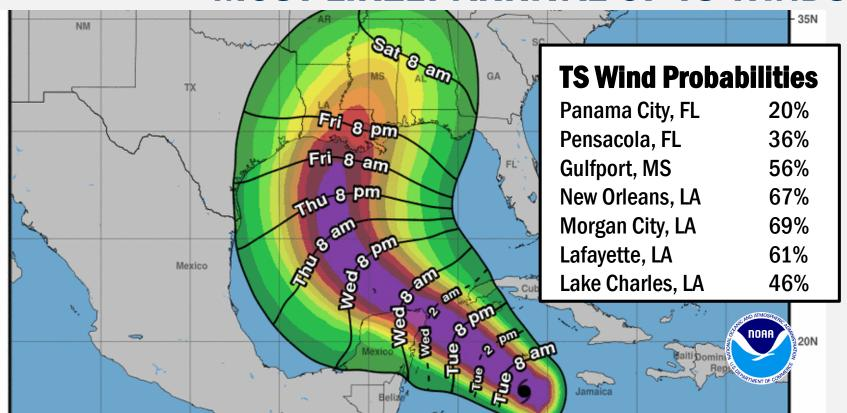


# Hurricane Delta FORECAST TRACK



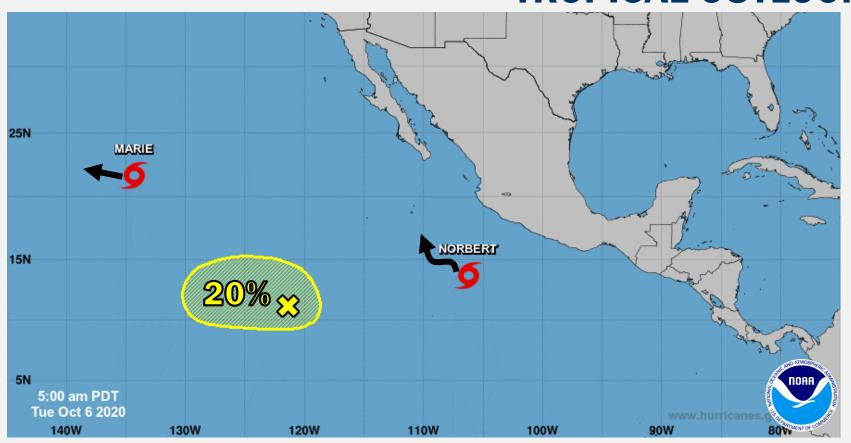
## Hurricane Delta

### **MOST LIKELY ARRIVAL OF TS WINDS**



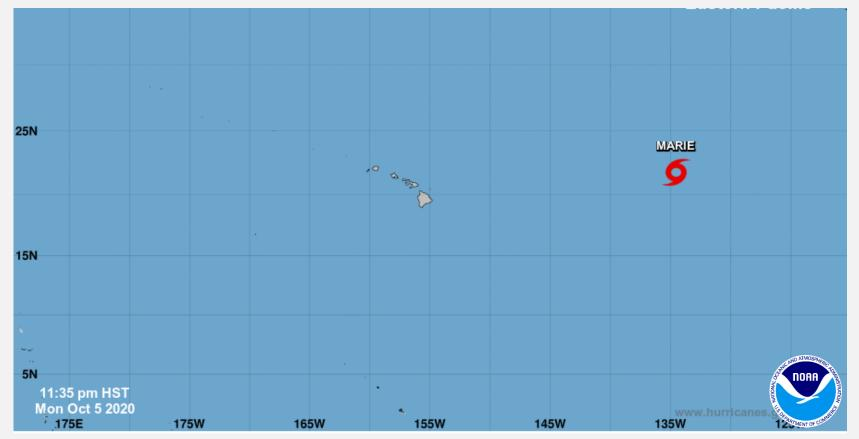
## East Pacific Overview

### **TROPICAL OUTLOOK**



## Central Pacific Overview

### **TROPICAL OUTLOOK**



### Hurricane Delta – Preparations/Response



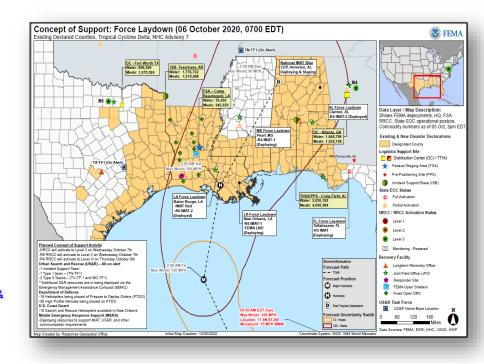
Situation: Hurricane Delta threats portions of the Gulf Coast. In anticipation national and regional assets are deploying.

#### **State/Local Preparations and Response:**

- Region VI:
  - LA at Partial Activation (TC Laura & COVID-19)
- Region IV:
  - MS EOC at Partial Activation (COVID-19)
  - o AL EOC at Partial Activation (TC Sally & COVID-19)
  - o FL EOC at Full Activation (TC Sally & COVID-19)

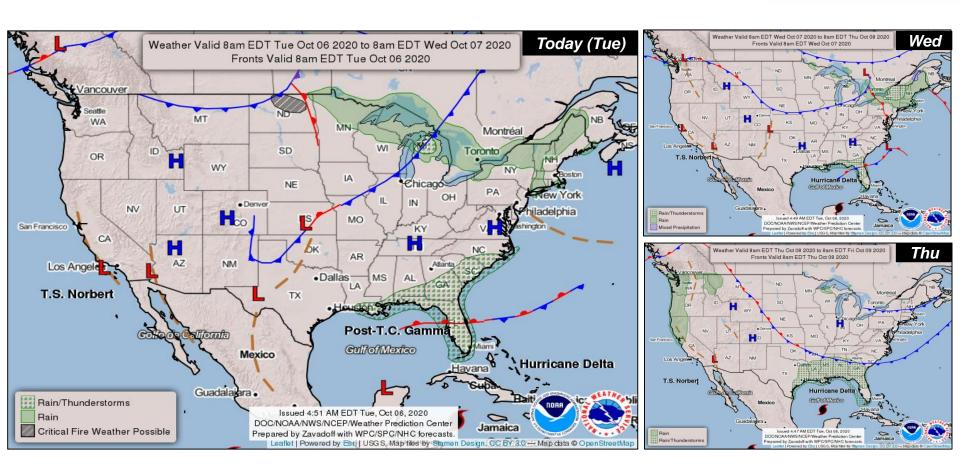
#### **FEMA/Federal Preparations and Response:**

- NRCC at Level III (maintains COVID-19 response operations); transitioning to Level II (Days); Enhanced Watch (Nights) on 7 Oct
- US&R: (1) IST, (1) Type 1 Team and (2) Type 3 Teams on alert
- · MERs assets deployed in support of IMATs & US&R
- Logistics team deploying to Camp Beauregard, LA
- · Region VI
  - o LA:
    - Region I (TC Laura & Sally) and VI-2 (TC Laura)
    - N-IMAT Red deploying to Baton Rouge
    - Region VI IMAT-1 deploying to New Orleans; IMAT-2 to Baton Rouge
    - LNOs deploying to New Orleans 7 Oct
  - Region VI RWC at Monitoring; RRCC at Level II, dayshift Oct 7 (TC Delta & COVID-19)
- Region IV
  - AL: N-IMAT Blue deploying to Anniston; Region IV IMAT-2 deployed to Montgomery
  - o FL: Region III IMAT deploying to Tallahassee
  - MS: Region IV IMAT-1 deploying to Jackson
- Region IV RWC at Monitoring; RRCC Rostered



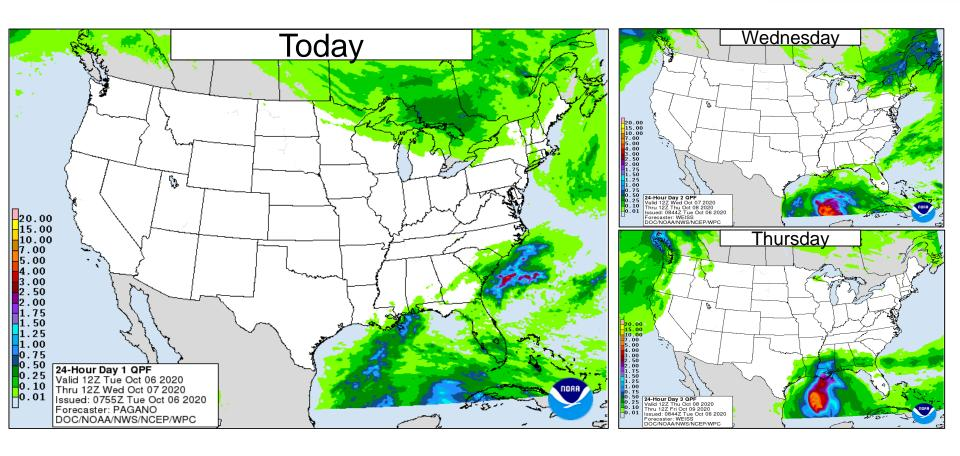
## National Weather Forecast





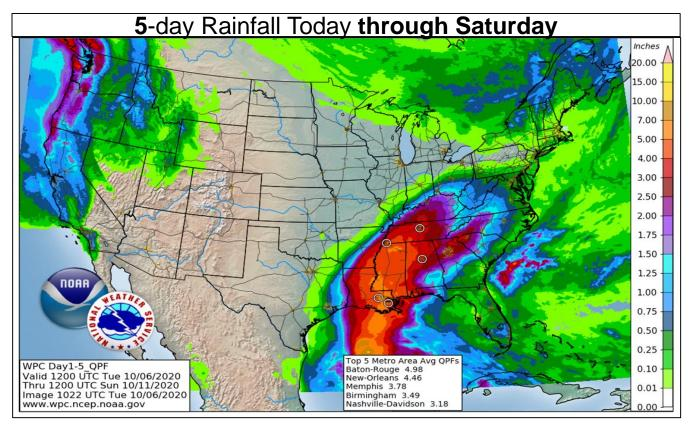
## NWS Weather Prediction Center





## **NWS** Weather Prediction Center

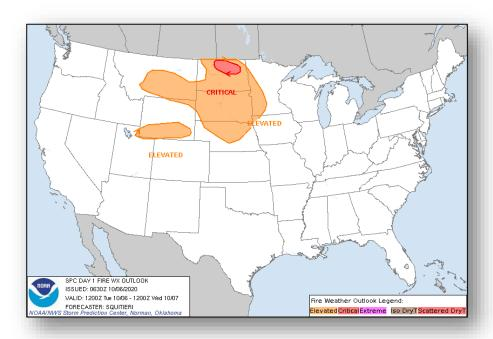


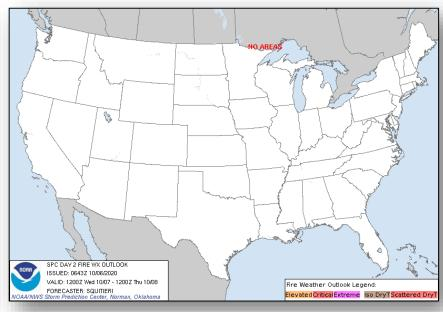


From Friday through the weekend, Hurricane Delta could produce rainfall amounts of 4 to 7 inches, with isolated amounts to 10 inches possible, from the Mississippi Delta to the Mid-South. These forecasts will become better defined over the next 2-3 days.

## Fire Weather Outlook







Today Tomorrow

### Wildfires – Western US - FINAL



<u>Situation:</u> Of the over 7 million acres burned, the National Watch Center continues to track 11 active fires that have burned nearly 2 million acres from the West Coast to the Rocky Mountains. Mandatory evacuations continue throughout the impacted regions. No reported unmet needs.

#### FEMA Region VIII: FMAGs (1 - CO, 1 - WY)

- Acreage burned (FMAGs only): 273,378
- Homes / structures threatened: 3,881 / 0
- Homes / structures damaged: 0 / 0
- Homes / structures destroyed: 57 / 60
- Fatalities / Injuries: 0 / 23
- Evacuations: 7,328

#### FEMA Region IX: 7 FMAGs (CA)

- Acreage burned (FMAGs only): 1,194,388 (+9,037)
- Homes / structures threatened:
  - 36,272 (-394) / 6,716
- Homes / structures damaged: 298 / 226
- Homes / structures destroyed:
   3,159 (+11) / 2,303
- Fatalities / Injuries: 21 / 75
- Evacuations: 59,442

#### FEMA Region X: 2 FMAGs (OR)

- Acreage burned (FMAGs only): 397,638
- · Homes / structures threatened: 522 / 59
- Home / structures damaged: 120 / 110
- Homes / structures destroyed: 750 / 853
- Fatalities / Injuries: 5 / 17
- · Evacuations: 2.942



#### **State Response**

 CA, OR, & WA EOCs at Full Activation (COVID-19 & Wildfires)

#### **Federal Response**

- Declarations approved 2 DRs
- Declarations requested 1 DR
- Region IX RWC monitoring
  - IMAT deployed to CA EOC (Wildfires)
- Region X RRCC: Level III (Wildfires & COVID-19)
  - IMAT deployed to OR EOC
  - ESF-13 activated; 1 IMT (Eugene) and 2 QRTs deployed to OR (Medford & Eugene)
- EPA conducting Rapid Needs Assessments for 2 counties in CA
- MERS: Mather, CA; Salem, OR;
   McKenzie River Outreach Site, OR

## Wildfire Summary – Region VIII



Fire Name FMAG #		MAG # Acres		Evacuations	Struct	Fatalities /				
(County, ST)	FWAG#	Burned	Contained	Evacuations	Threatened	Damaged	Destroyed	Injuries		
Colorado (1)										
Cameron Peak	5349-FM-CO	126,251	420/ (+2)	M: 5,888	H: 3,581	H: 0	H: 28	0 / 22 / . 4)		
(Larimer, CO)	5349-FIVI-CO	(+536)	42% (+2)	V: 376	O: 0	O: 0	O: 29	0 / 22 (+1)		
Wyoming (1)										
Mullen	5375-FM-WY	147,127	,127	M: 1,440	H: 300	H: 0	H: 29	0 / 1		
(Carbon and Albany, WY) 5378	(+10,	(+10,287)   14% (+3)	V: 0	O: 0	O: 0	O: 31	0/1			

## Wildfire Summary – Region IX



							AND SEC			
Fire Name	EMAC #	Acres	Percent	Functions	Structure	  Fatalities /				
(County, ST)	FMAG #	Burned	Contained	Evacuations	Threatened	Damaged	Destroyed	Injuries		
			Ca	lifornia (7)						
Creek	5348-FM-CA	322,774	400/	M: 300 (-790)	H: 119 (-257)	H: 44	H: 503 (-64)	0./00		
(Fresno and Madera, CA)	3346-FIVI-CA	(+6,071)	49%	V: 0	O: 0	O: 27	O: 289	0 / 33		
*Slater	5361-FM-CA	155,004	COO( (+7)	M: 50	H: 100 (-50)	H: 10	H: 197 (-5)	2 / 5 / . 2)		
(Siskiyou, CA, Josephine, OR)	5369-FM-OR	(+190)	62% (+7)	V: 0	O: 0	O: 1	O: 238	2/5(+2)		
North Complex (& Bear Fire)	5363-FM-CA	318,724	86% (+3)	M: 17,800	H: 12,000	H: 51	H: 1,523	15 / 13		
(Butte, Plumas, and Yuba, CA)	(Bear Fire)	(+1,265)		V: 0	O: 3,030	O: 68	O: 829			
SQF Complex	5070 FM 0A	158,945	158,945 (+958) 65% (+5)	M: 260 (-40)	H: 0	H: 10	H: 173	0 / 17		
(Tulare, CA)	5373-FM-CA			V: 0	O: 0	O: 2	O: 55			
Bobcat		5074 FM CA	F074 FM C4	115,796	000( (.4)	M: 4,000	H: 6,000 (-76)	H: 28	H: 87	0.70
(Los Angeles, CA)	5374-FM-CA	(+38)	89% (+1)	V: 0	O: 159	O: 19	O: 84	0/6		
Glass	5376-FM-CA	66,840 (+1,940)	41% (+15)	M: 36,803 (+331)	H: 18,053 (-205)	H: 140 (+15)	H: 575 (+80)	0.40		
(Napa and Sonoma, CA)				V: 0	O: 3,527 (+18)	O: 97 (+19)	O:707 (+92)	0/0		
Zogg	5277 EM CA	56,305	900/ (110)	M: 42 (-147)	H: 0 (-63)	H: 15 (+1)	H: 101 (+6)	4 / 4		
(Shasta, CA)	5377-FM-CA	(+137)	80% (+10)	V: 0	O: 0	O: 12	O: 101 (+7)	4/1		

## Wildfire Summary – Region X



Fire Name	FMAG # Acre		Percent Everytions		Structur	Fatalities /		
(County, ST)	FINIAG#	Burned	Contained	Evacuations	Threatened	Damaged	Destroyed	Injuries
Oregon (2)								
*Beachie Creek/Lionshead Complex	5356-FM-OR	397,638	59% / 45%	M: 2,942	H: 522	H: 120	H: 750	E / 17 / . 1)
(Marion, Clackamas, Linn, and Jefferson, OR)	5350-FIVI-OR	(+378)	(+2)	V: 0	O: 59	O: 110	O: 853	5 / 17 (+1)

<sup>\*</sup> All numbers combined for this complex fire except for the containment percentage

## COVID-19 Update



<u>Situation:</u> Upward trajectory in COVID-19 case count continues across 33 (+4) states/territories, with 4 (-4) states/territories in a plateau status, and 19 states/territories on a downward trajectory. 16,763 National Guard deployed / activated; 1,279 (-14) FEMA employees deployed. (COVID-19 SLB, as of Oct 5)

Nationwide Testing: 118,496,512 cumulative (COVID-19 SLB, as of Oct 5)

COVID-19 positive cases continue to increase globally

Confirmed Cases of COVID-19

United States: 7,396,730 (+36,778)Worldwide: 35,027,546 (+223,198)

 $\circ$  Deaths caused by COVID-19

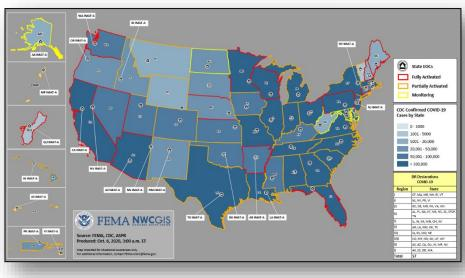
United States: 209,199 (+378)

o Worldwide: 1,034,837 (+4,099)

(COVID-19 SLB, as of Oct 5)

#### Response:

- NRCC conducting COVID response operations
- Regions I, II, III, V, VI, & X RRCCs at Level III
- Regions IV, VII, VIII, & IX RRCCs are rostered
- Regions VII, VIII, & IX COVID-19 working from the Virtual JFO
- NWC, all RWCs, and MOCs are monitoring



## Joint Preliminary Damage Assessments



Region State /		Event		Number o	Start – End	
Region	Location	Lvent	PA	Requested	Complete	Start – Liiu
MD		Tropical Storm Isaias Aug 4-5		0	0	N/A
				21	2	8/21 – TBD
""	PA	Tropical Storm Isaias		9	9	8/26 – 10/5
	PA	Aug 4-5	PA	11	0	8/26 – TBD
VI	TX	Hurricane Laura		8	0	9/15 – TBD
VI	VI	Aug 23 and continuing	PA	10	0	9/2 – TBD
VIII	TIT.	UT High Winds Sep 8-9	IA	0	0	N/A
VIII	VIII		PA	4	4	9/14 – 10/5
X WA & CTCR*	Multiple Wildfires		1	1	9/11 – 9/15	
^	WA & CICK	Sep 7 and continuing		13	0	9/28 – TBD

## **Declaration Request**

**Declaration:** Major Disaster – Texas

Requested: October 5, 2020

**Incident:** Hurricane Laura

**Incident Period:** August 22 and continuing

Includes:

IA and PA: 10 counties

Hazard Mitigation: Statewide







## Declaration Requests in Process – 9



State / Tribe / Territory – Incident Description	Туре	IA	РА	НМ	Requested
Poarch Band of Creek Indians – COVID-19 Pandemic	DR	Χ	Х		5/15
MD – Tropical Storm Isaias	DR		Х	Х	9/3
WA – Wildfires and Straight-Line Winds	DR	Х	Х	Х	9/16
NC – Hurricane Isaias	DR		Х	Х	9/23
NJ – Tropical Storm Isaias	DR		Х	Х	9/28
CA - Wildfires	DR	Х	Х	Х	9/28
CT – Tropical Storm Isaias	DR		Х	Х	9/30
TX – Hurricane Hanna	DR		Х	Х	9/30
TX - Hurricane Laura	DR	X	X		10/5

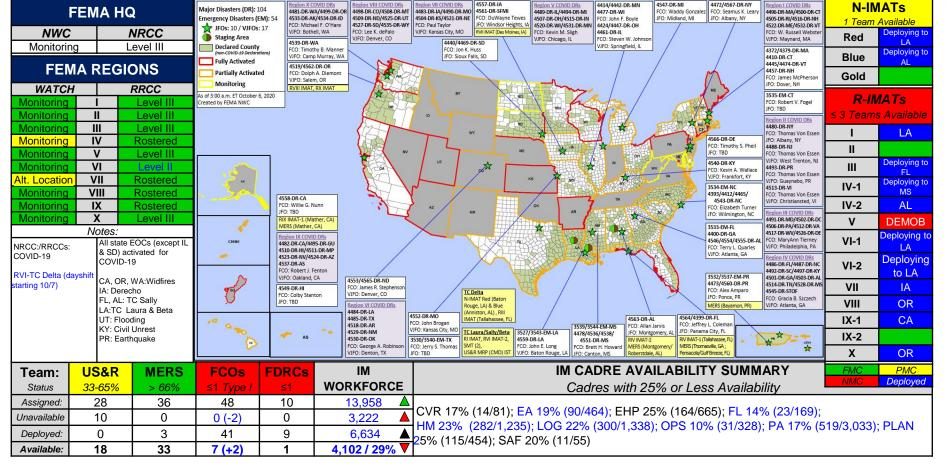
## **Declaration Amendments**



Declaration	Number	Issued	Action
FEMA-4559-DR-LA	11		Adds 6 parishes for permanent work [Categories C-G] (already designated for Individual Assistance and debris removal and emergency protective measures [Categories A and B], including direct federal assistance, under the Public Assistance program
FEMA-4557-DR-IA	4	Oct 5	Adds 1 county for Individual Assistance (already designated for Public Assistance)
FEMA-4562-DR-OR	1		Adds 8 counties for debris removal (Cat A) (already designated for Individual Assistance and assistance for emergency protective measures (Cat B), including direct federal assistance, under the Public Assistance program)

## FEMA Common Operating Picture

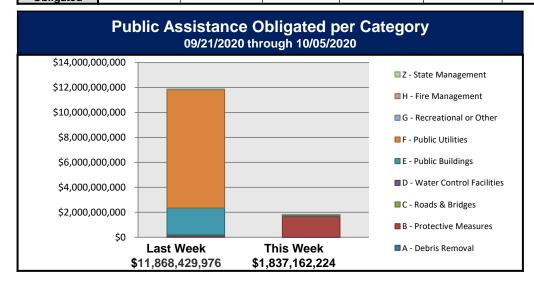




## Public Assistance Grant Program



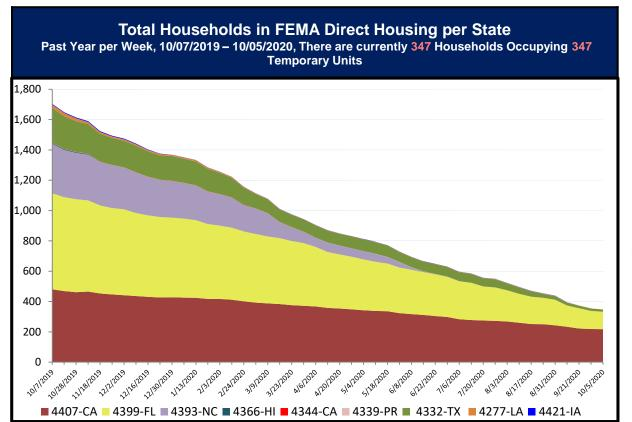
		PA Project Worksheets Obligated in past week, as of 10/05/2020 at 1500 EDT										
	Emergency Work Permanent Work											
PA Category	A - Debris Removal	B - Protective Measures	C - Roads & Bridges	D - Water Control Facilities	E - Public Buildings	F - Public Utilities	G - Recreational or Other	H - Fire Management	Z - State Management	Total		
Number Of PWs Obligated	17	60	135	10	68	22	48	0	67	427		
Federal Share Obligated	\$4,424,450	\$1,654,529,150	\$63,645,676	\$2,478,838	\$50,649,036	\$21,448,509	\$17,541,204	\$0	\$22,445,361.36	\$1,837,162,224.43		



#### This weeks PA Highlights

- In 4485-TX
  - \$1 Billion obligated for Category B Protective Measures
- In 4480-NY
  - \$123 Million obligated for Category B –
     Protective Measures
- n 4494-MI
  - \$22 Million obligated for Category B –
     Protective Measures

## **Direct Housing**





		AMD SE		
DR	IA Declaration Date	Program End Date	Current # o Households in Direct Housing	
			(Weekly Change)	
			,	
4407-CA	11/12/2018	5/12/2020	217 (-1)	
4399-FL	10/11/2018	4/11/2020	115 (-4)	
4339-PR	9/20/2017	9/20/2019	1 (0)	
4332-TX	8/25/2017	8/25/2019	14 (-5)	
4277-LA	8/14/2016	4/30/2019	0 (-1)	



**States with Currently Occupied Units** 

## Individual Assistance Activity



#### **IHP Approved per Category in the Past**

2 Weeks - 09/21/2020 through 10/05/2020





# FEMA's mission is helping people before, during, and after disasters.

Click <u>here</u> to subscribe to this briefing FEMA.GOV