FEMA National Watch Center

Daily Operations Briefing

Monday, December 21, 2020 8:30 a.m. ET



National Current Ops / Monitoring

New Significant Incidents/Ongoing Ops:

- COVID-19
- Earthquake/Volcano HI

Hazard Monitoring:

 Winter Weather – Pacific Northwest to Northern Plains and Great Lakes

Disaster Declaration Activity:

1 Amendment issued

Event Monitoring:

Nothing significant to report



M4.4 Earthquake – Kilauea Volcano

<u>Current Situation</u>: At 3:30 a.m. ET a M4.4 earthquake with a MMI IV occurred 9 miles north of Fern Forest (pop. 931), at a depth of 4 miles.

- This earthquake is part of a series of smaller earthquakes that signaled the beginning of volcanic activity at Halema'uma'u Crater in Kilauea
- USGS suggests the eruption may have been mainly comprised of a steam
- There have been more than 20 earthquakes in the vicinity of Fern Forest from M2.0 to M4.4; no tsunami advisories issued.

Lifeline Impacts:

Transportation:

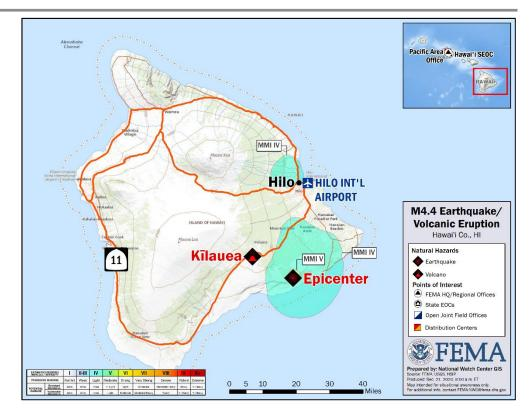
- Aviation Code Red: Significant Atmospheric Ash
 - Hilo International Airport has cancelled all flights for today

State/Local Response:

- HI EOC at Partial Activation (COVID-19)
- Hawaii County EOC has returned to normal operations

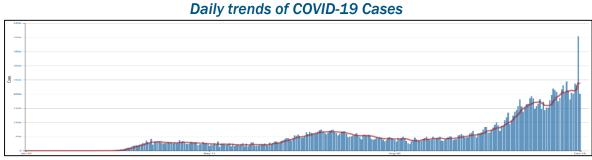
FEMA Response:

- NRCC at Level III (COVID-19); NWC is monitoring
- FEMA R9 RWC is monitoring

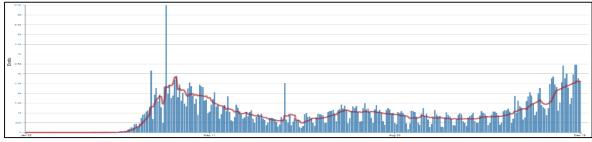




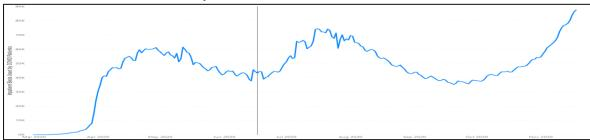
COVID-19 Weekly Update (CDC data, as of December 20)





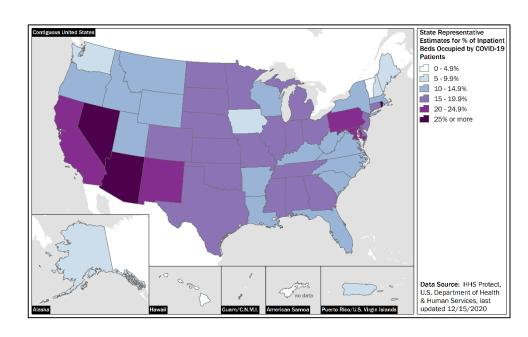


National Inpatient beds used - COVID-19 Patients



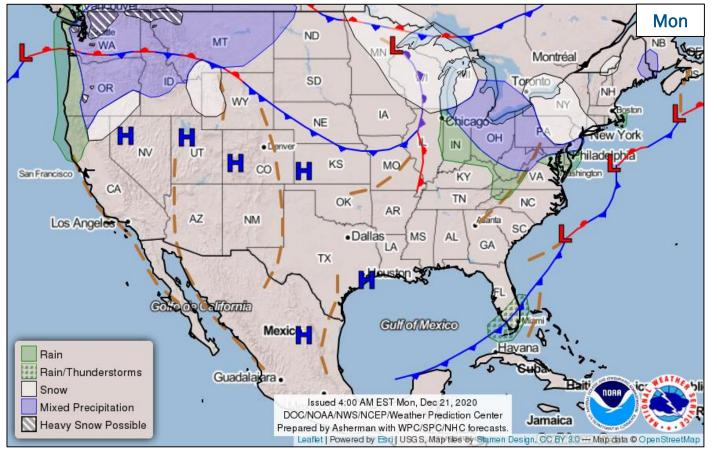
Key Updates:

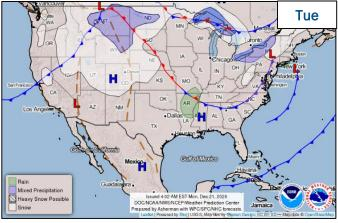
- U.S. COVID-19 totals:
 - Confirmed Cases: 17,592,760 (+1,660,644)
 - Confirmed Deaths: 315,260 (+18,442)
- Major Disaster Declarations approved for COVID-19: 57
- Emergency Disaster Declarations approved for COVID-19: 43
- Public Assistance obligated for COVID-19 Response: \$108.2 billion
- FEMA NRCC activated in support of COVID-19 operations

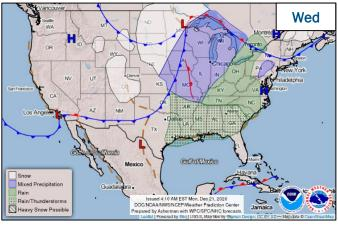




National Weather Forecast

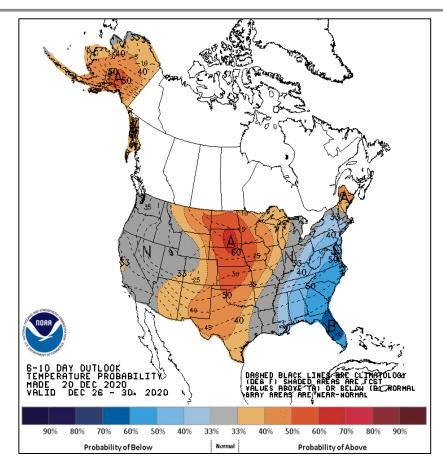






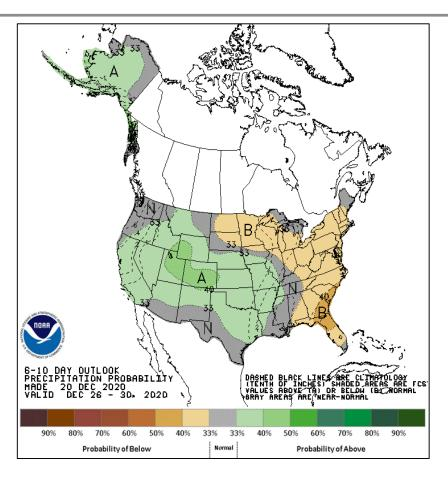


Long Range Outlooks – Dec 26-30



6-10 Day Temperature Probability





6-10 Day Precipitation Probability

Joint Preliminary Damage Assessments

Region	State / Location	Event	IA	Number o	f Counties	Ctout Fuel
			PA	Requested	Complete	Start - End
IV	NC	Tropical Cyclone Eta Nov 12-19	IA	0	0	N/A
			PA	15	0	12/9 - TBD
VI	ОК	Ice Storm Oct 25 and continuing	IA	0	0	N/A
VI			PA	39	28	11/4 - TBD
VIII	СО	Wildfires Aug 11 and continuing	IA	3	3	11/2 - 11/20
			PA	4	4	11/9 - 12/18



Declaration Requests in Process – 11

State / Tribe / Territory – Incident Description	Туре	IA	PA	НМ	Requested
Poarch Band of Creek Indians - COVID-19 Pandemic	DR	Х	Х		5/15
WA – Wildfires and Straight-Line Winds	DR	Х	Х	Х	9/16
CT - Tropical Storm Isaias	DR		Х	Х	9/30
TX - Hurricane Hanna	DR		Х	Х	9/30
UT – Severe Storm and Straight-line Winds	DR		Х	Х	10/7
MD - Tropical Storm Isaias (Appeal)	DR		Х	Х	11/12
OK – Severe Winter Storm and Straight-line Winds	DR		Х	Х	11/13
LA - Hurricane Zeta	DR	Х	Х	Х	11/24
MS - Hurricane Zeta	DR	Х	Х	Х	11/24
GA - Hurricane Zeta			Х	Х	11/18
Navajo Nation - COVID-19 Pandemic	DR	Х	Х	Х	12/3

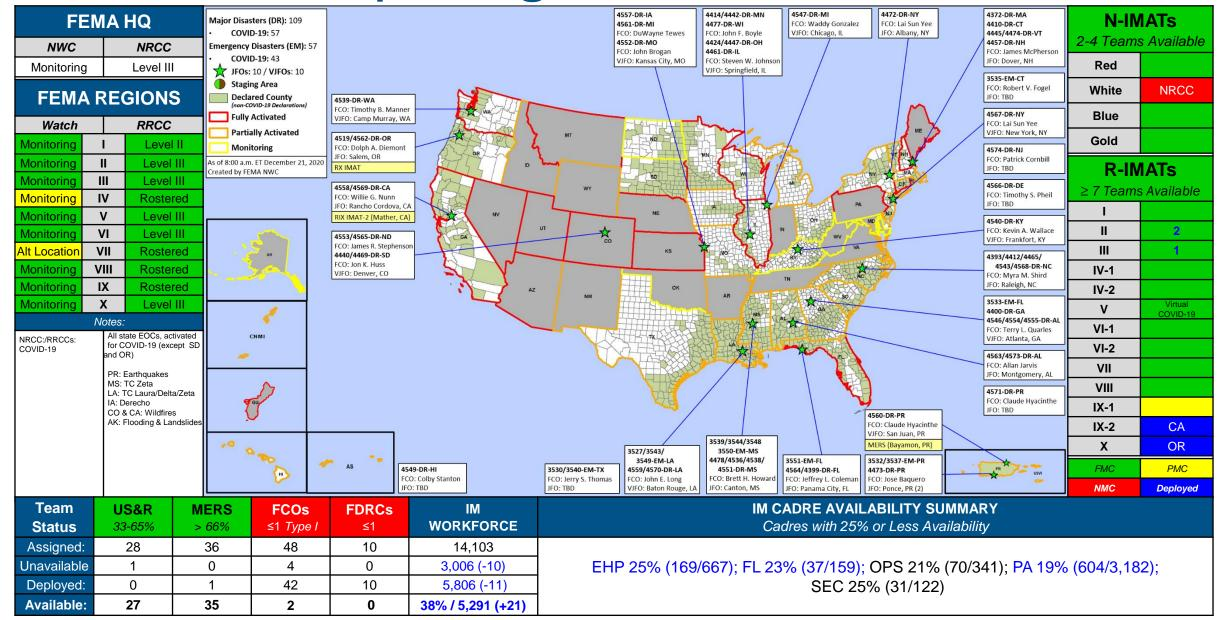



Declaration Amendments

Declaration	Number	Issued	Action
FEMA-4553-DR-ND	2	Dec 18	Adds 2 counties for Public Assistance



FEMA Common Operating Picture





Helping people before, during, and after disasters.