### **FEMA National Watch Center**

# Daily Operations Briefing

Thursday, July 22, 2021 8:30 a.m. ET



# **National Current Ops / Monitoring**

New Significant Incidents / Ongoing Ops  Wildfires - Western U.S.	<ul> <li>Hazard Monitoring</li> <li>Heavy rain/flash flooding possible – Southwest to the Central Rockies</li> <li>Critical Fire Weather possible – Portions of northern Montana</li> <li>Elevated to Critical Fire Weather – Northern California to the Northern Plains</li> <li>Tropical Activity:         <ul> <li>Atlantic: Disturbance 1: Low (30%)</li> </ul> </li> </ul>
Disaster Declaration Activity None	Event Monitoring  None

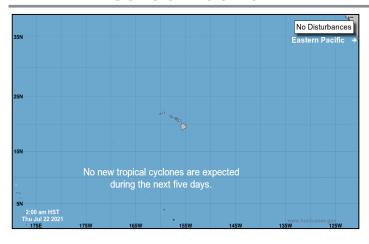


# **Tropical Outlook - Five Day**

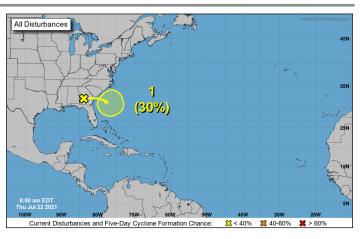
#### **Central Pacific**

#### **Eastern Pacific**







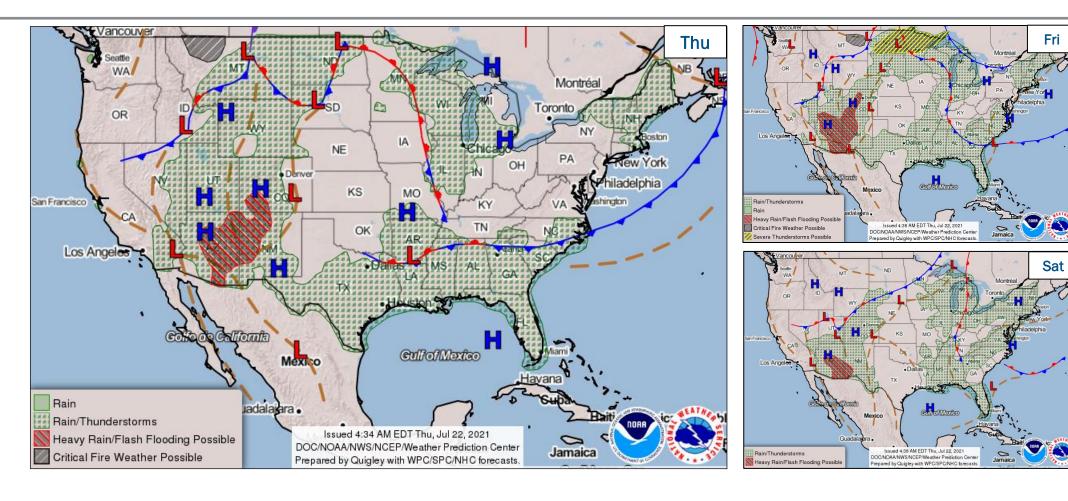


#### Disturbance 1 (as of 8:00 a.m. ET)

- Located over southern Georgia
- Gradual development over the weekend
- 48-hour formation chance: Low (10%)
- 5-day formation chance: Low (30%)

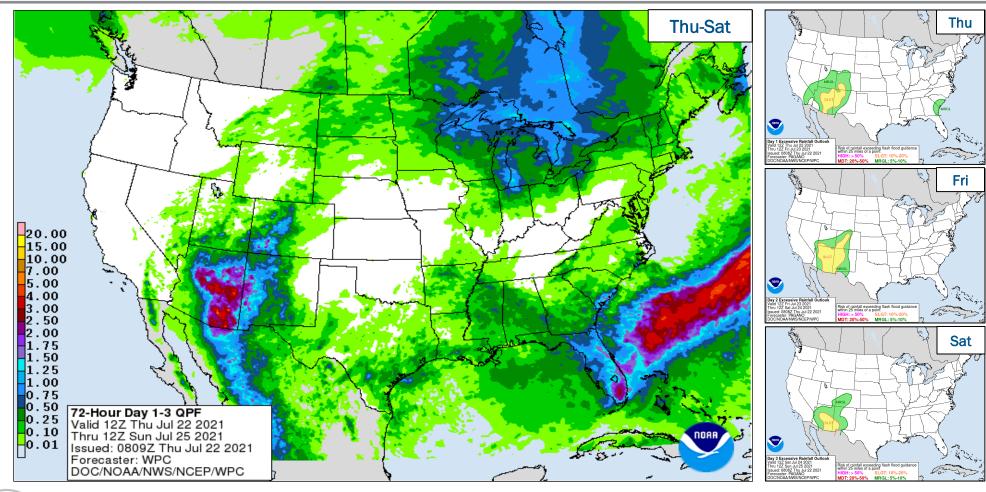


## **National Weather Forecast**



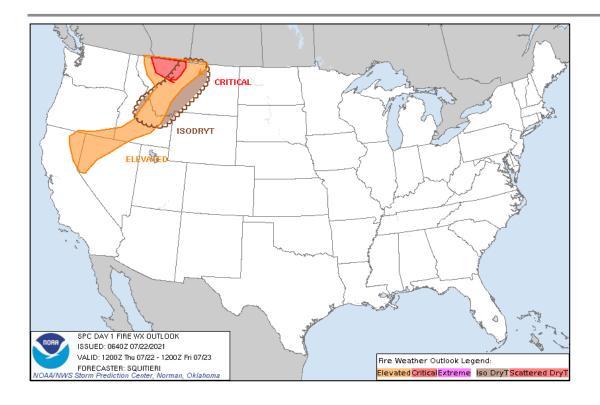


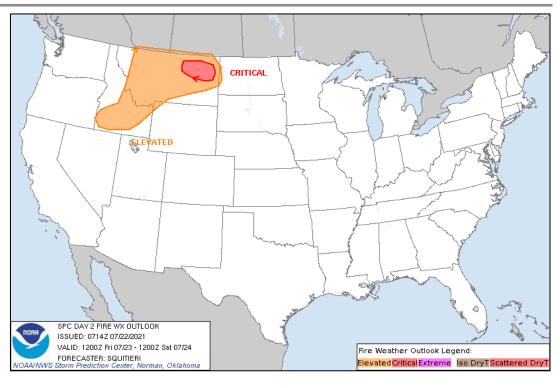
# **Precipitation & Excessive Rainfall**





## **Fire Weather Outlook**

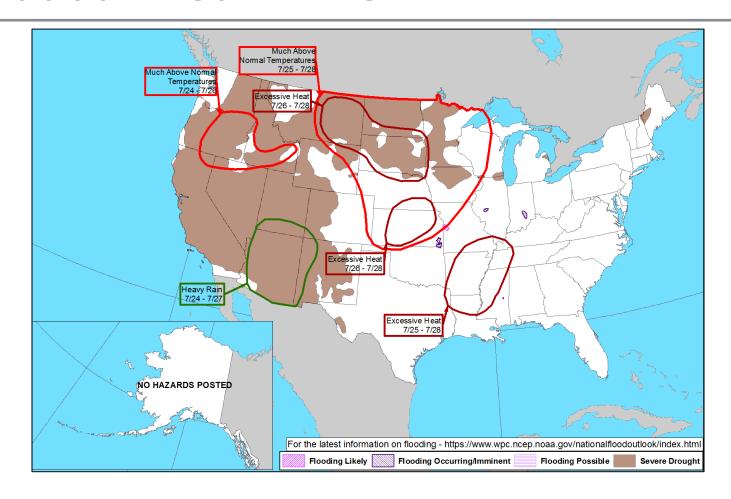




Today



## Hazards Outlook - Jul 24-28





# **Wildfire Summary**

Fire Name	FMAG #	Acres Burned	Percent Contained	Evacuations	Structure	Fatalities /			
(County, ST)	FINIAG #			Evacuations	Threatened	d Damaged Destroyed		Injuries	
Bootleg (Klamath, OR)	5396-FM-OR	395,463 (+7,103)	38% (+6%)	M: 2,118	H: 2,545 (-866)	H: 9	H: 67	0 /2 (+1)	
				V: 0	O: 0	0: 5	0: 117		
Chuweah Creek (Okanogan & Colville Reservation, WA) 5397-FM-WA (+283)	36,690	40%	M: 0	H: 350	H: 0	H: 5 (+2)	0 /1		
	5397-FIVI-WA (+283)		V: 500	0: 25	0: 0	0: 9 (+1)	0/1		
Dixie (Plumas, CA)	5400-FM-C3	91,268	1 15%	M: 0	H: 1,500 (+700)	H: 0	H: 8 (+8)	0/0	
		(+29,892)		V: 0	0: 10	0: 0	0: 0		
Cedar Creek (Okanogan, WA)	5401-FM-WA I	14,857	11% (+1%)	M: 207 (+8)	H: 304 (-334)	H: 0	H: 0	0 / 6 / 16)	
		(+8,912)		V: 0 (-260)	0: 0	O: 0	O: 0	0/6(+6)	

(Evacuations: M = Mandatory / V = Voluntary; Structures: H = Homes and Mixed Commercial/Residential / O = Non-residential Commercial/Other Minor Structures)

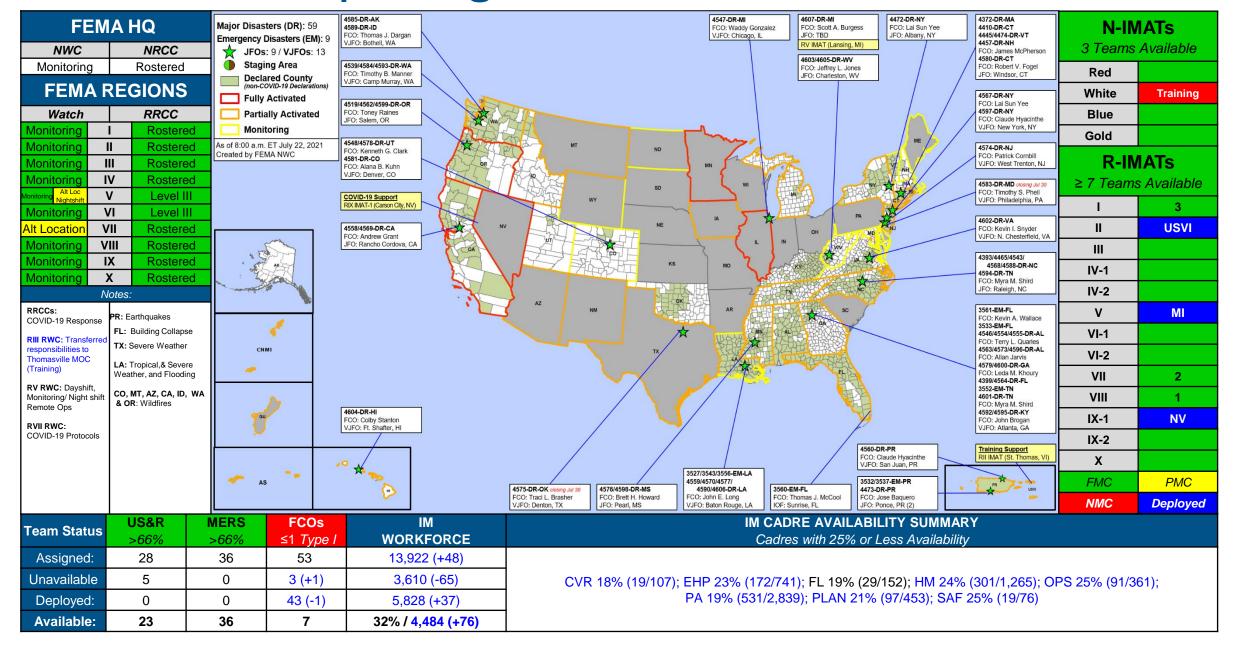


# **Joint Preliminary Damage Assessments**

REGION	State /	Front	IA	Number of Counties		Chart Frad
	Location	Event	PA	Requested	Complete	Start – End
V	МІ	Severe Weather and Flooding	IA	2	2	7/8 - 7/12
	IVII	Jun 25-26	PA	3	0	7/8 – TBD
VII MO	MO	Severe Weather	IA	0	0	N/A
	IVIO	Jun 19 – Jul 1	PA	21	21 (+1)	7/8 - <mark>7/21</mark>
	Fort Peck	Severe Storms	IA	1	0	6/21 - TBD
VIII Tribes (MT ND	Tribes (MT)	Jun 8	PA	0	0	N/A
	ND	Severe Storms	IA	0	0	N/A
		Jun 8-11	PA	9	0	7/6 – TBD



## **FEMA Common Operating Picture**





Helping people before, during, and after disasters.



Scan to subscribe to this briefing.