FEMA National Watch Center

Daily Operations Briefing

Saturday, July 31, 2021 8:30 a.m. ET



National Current Ops / Monitoring

New Significant Incidents / Ongoing Ops

Wildfires – Western U.S.

Hazard Monitoring

- Heavy rain and flash flooding possible Northern Intermountain, Central Great Basin, Central Rockies, Central Plains, Middle Mississippi Valley to Ohio and Tennessee valleys
- Tropical Activity:
 - Eastern Pacific:
 - Tropical Storm Hilda
 - Tropical Depression Nine- E
 - Disturbance 1: High (70%)

Disaster Declaration Activity

- Major Disaster Declaration Request Montana
- Amendment No. 2 to FEMA-4587-DR-OK

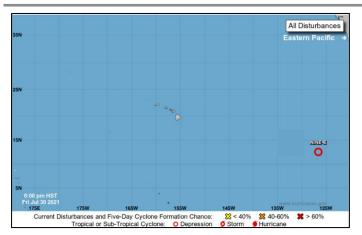
Event Monitoring

None



Tropical Outlook - Five Day

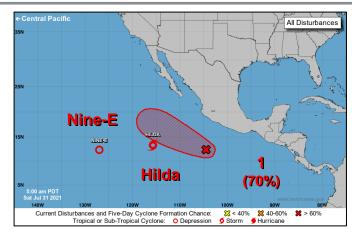
Central Pacific



No significant activity

FEMA

Eastern Pacific



Tropical Storm Hilda (Advisory #3 as of 5:00 a.m. ET)

- 765 miles SSW of the southern tip of Baja California
- Moving WNW at 14 mph
- Maximum sustained winds 50 mph
- Expected to become a hurricane by tonight or early Sunday
- Tropical storm force winds extend 115 miles

Tropical Depression Nine-E (Advisory #3 as of 5:00 a.m. ET)

- 1,340 miles WSW of the southern tip of Baja California
- Moving W at 6 mph
- Maximum sustained winds 30 mph
- Forecast to become a tropical storm in a couple of days

Disturbance 1 (as of 8:00 a.m. ET)

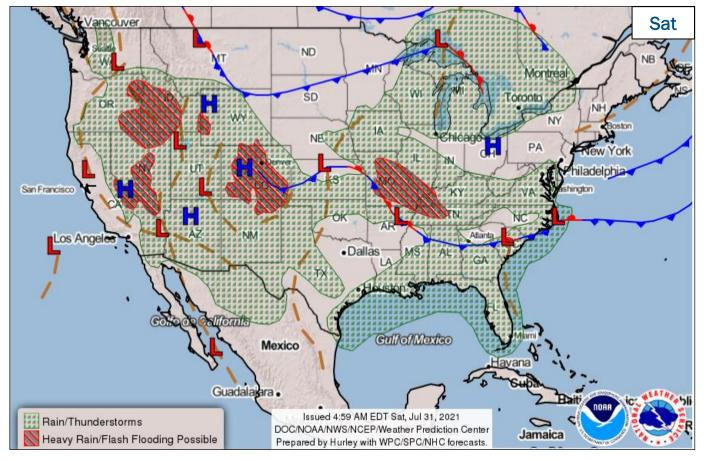
- Located about 400 miles SSW of the coast of southern Mexico
- A tropical depression is likely to form in a couple of days
- 48-hour formation chance: Medium (60%)
- 5-day formation chance: High (70%)

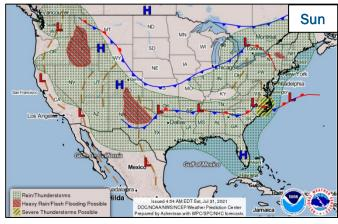
Atlantic

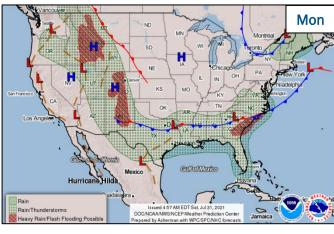


No significant activity

National Weather Forecast

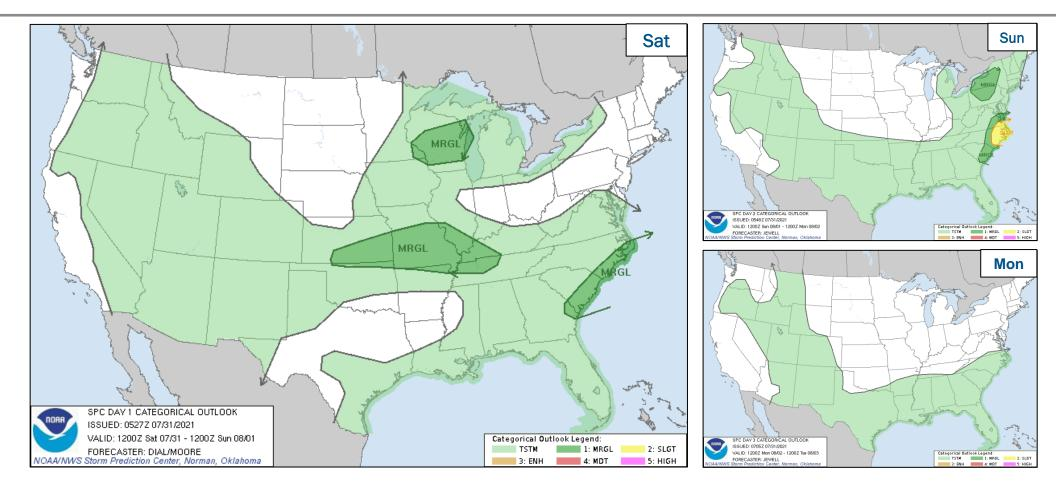






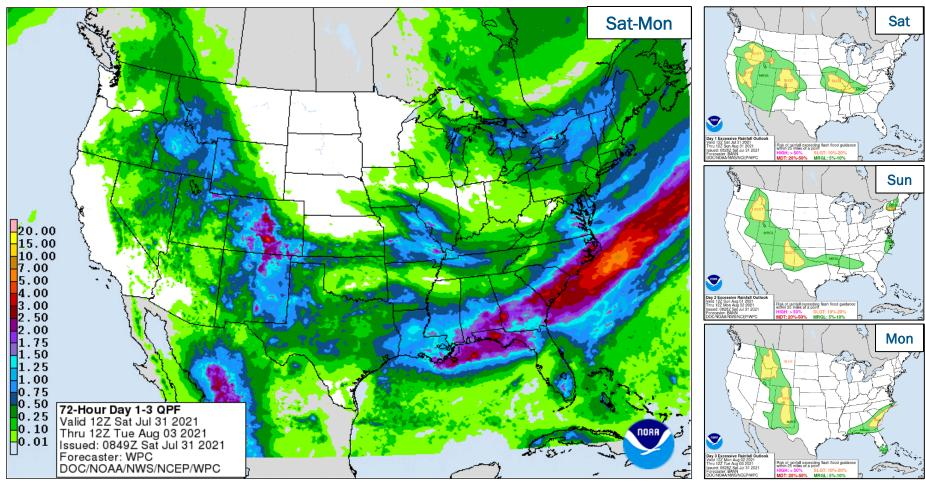


Severe Weather Outlook



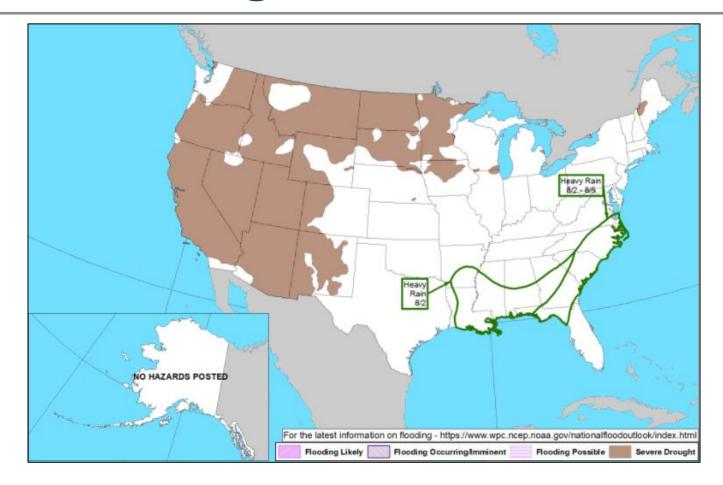


Precipitation & Excessive Rainfall





Hazards Outlook – Aug 2-6







Space Weather Outlook

	Space Weather Activity	Geomagnetic Storms	Solar Radiation	Radio Blackouts	
Past 24 Hours	None	None	None	None	
Next 24 Hours	ext 24 Hours None		None	None	

For further information on NOAA Space Weather Scales refer to: http://www.swpc.noaa.gov/noaa-scales-explanation
For further information on Sunspot Activity refer to: https://www.swpc.noaa.gov/phenomena/sunspotssolar-cycle

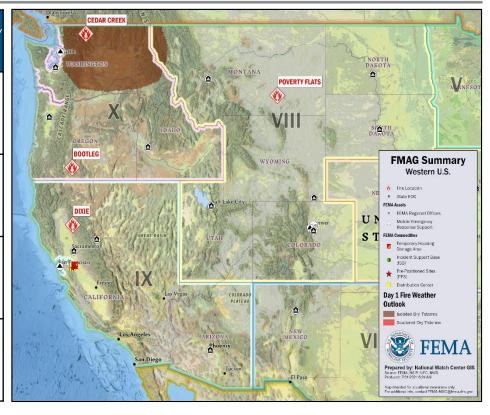






Wildfire Summary

Fire Name (County, ST) FMAG #		Acres	Percent		Structures (Fatalities /			
		Burned	Contained	Evacuations	Threatened	Damaged	Destroyed	Injuries	
Bootleg (Klamath, OR) -	9 I 5 396-FIVI	413,562 (+17)	56% (+3)	M: 114	H: 2,066	H: 16	H: 161	0/6(+1)	
FINAL	OR			V: 0	0: 0	0: 15	0: 247	0/0(+1)	
Cedar Creek	Cedar Creek (Okanogan, WA) 5401-FM WA	41,142	17% (+6)	M: 250	H: 533	H: 0	H: 0	0 / 0	
		(+1,636)		V: 0	0: 0	0: 0	0: 2	0/6	
Dixie	5400-FM	M 240,795	0.40((1.4)	M: 16,588	H: 10,537	H: 5	H: 43 (+1)	0 / 0	
(Plumas, CA) CA	(+14,374)	24% (+1)	V: 0	0: 120	0: 4 (+1)	0: 22	0/0		
Poverty Flats (Big Horn, MT & Crow Tribe) 5403-FM- MT	- -	000/	M: 0	H: 5	H: 0	H: 0	0.70		
	MT	MT 59,660	20%	V: 0	0: 10	0: 0	O: 0	0/0	





Joint Preliminary Damage Assessments

Region State / Location	Event	IA	Number of Counties		Ctout Food	
		PA	Requested	Complete	Start – End	
	NH	Storms and Flooding	IA	0	0	N/A
	Jul 17-19	PA	2	0	8/2 - TBD	
\ \ \ \ \ \ \ \ \ \ \ \ \ \ \ \ \ \ \	N 41	Severe Weather and Flooding	IA	2	2	7/8 - 7/12
V MI	Jun 25-26	PA	3	0	7/8 – TBD	
VII	NE	Severe Storms	IA	0	0	N/A
VII	VII INC	Jul 9-10	PA	13	7 (+3)	7/27 – TBD



Declaration Request - Montana

Declaration: Major Disaster Declaration

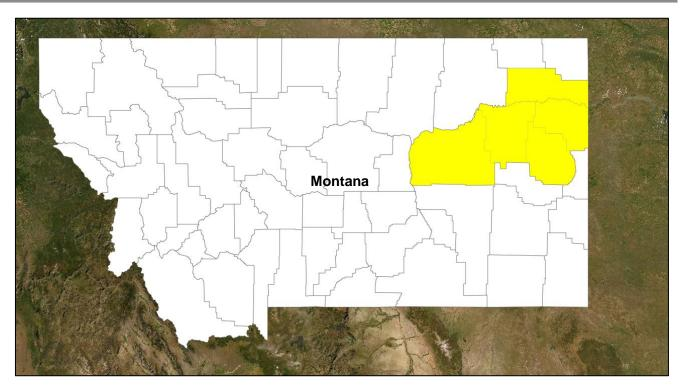
Date Requested: Jul 29

Incident: Straight-line Winds Incident Period: Jun 10, 2021

Requested:

PA: 5 counties

Hazard Mitigation: Statewide





PA



Declaration Requests in Process – 1

State / Tribe / Territory - Incident Description	Туре	IA	PA	НМ	Requested
MT – Straight-line Winds	DR		X	X	7/29

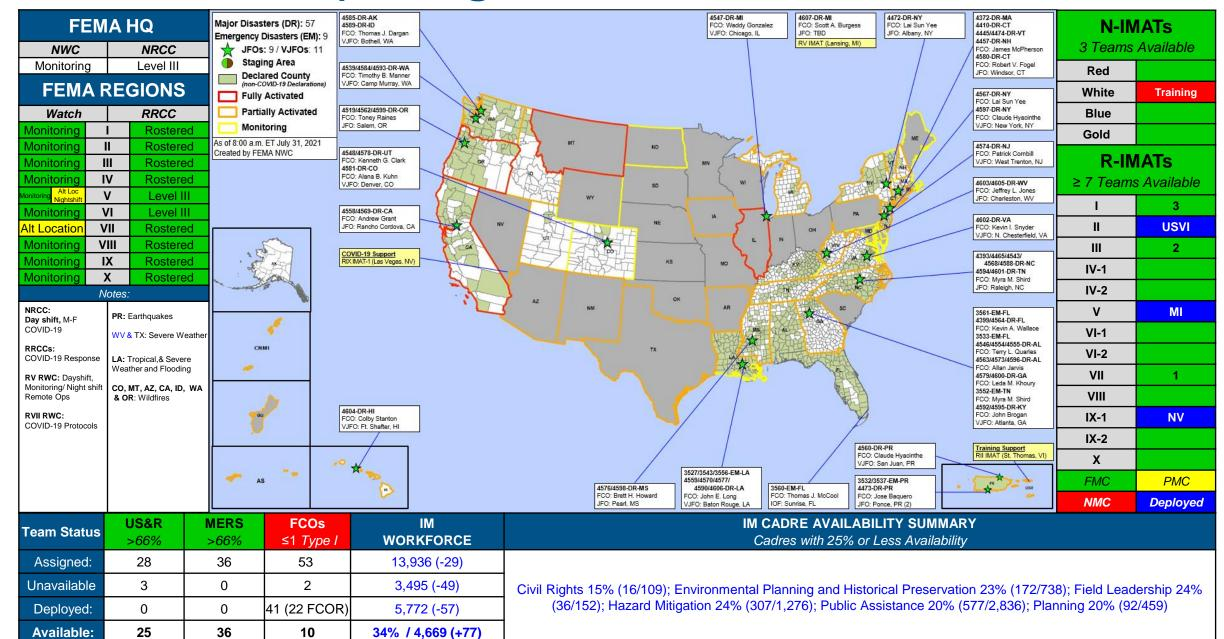


Declaration Amendments

Declaration	Number	Issued	Action
4587-DR-OK	2	1 11111/13(1)	Adds 9 counties for debris removal (Category B) and permanent work (Categories C-G) under the Public Assistance program



FEMA Common Operating Picture





Helping people before, during, and after disasters.



Scan to subscribe to this briefing.