FEMA National Watch Center Daily Operations Briefing

Tuesday, August 31, 2021 8:30 a.m. ET



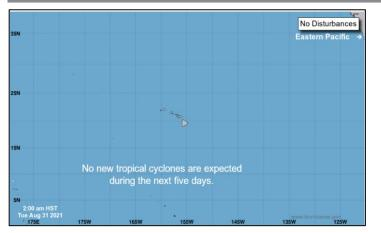
National Current Ops / Monitoring

 New Significant Incidents / Ongoing Ops Tropical Cyclone Ida – Response and Recovery Wildfire Activity – Western U.S. Caldor Fire – CA 	 Hazard Monitoring Heavy rain and flash flooding possible – Southwest to Central Great Basin; Lower Mississippi Valley to Mid-Atlantic Severe thunderstorms possible – Southeast to Tennessee Valley; Mid-Atlantic Tropical Activity Atlantic: Tropical Storm Kate Disturbance 1: High (90%) Disturbance 2: Low (20%)
 Disaster Declaration Activity 3 Amendments issued 	Event Monitoring None



Tropical Outlook – Five Day

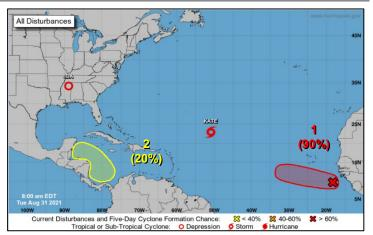
Central Pacific



Eastern Pacific



Atlantic



Tropical Storm Kate (Advisory #13 of 5:00 a.m. ET)

- 815 miles ENE of Leeward Islands
- Moving N at 7 mph
- Maximum sustained winds 40 mph
- Tropical storm force winds extend 45 miles

Disturbance 1 (as of 8:00 a.m. ET)

- A couple of hundred miles WSW of coast of Guinea
- Tropical depression likely to form during next day or so
- Formation chance 48 hours: High (90%); 5 days: High (90%)

Disturbance 2 (as of 8:00 a.m. ET)

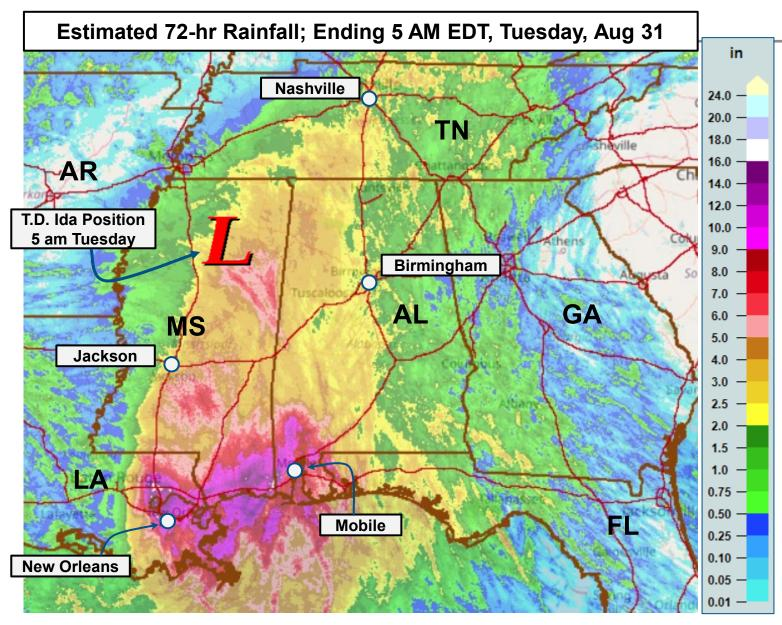
- Forecast to develop over southwestern Caribbean Sea next couple of days
- Formation chance: 48 hours: Low (near 0%); 5 days: Low (20%)

National Watch Center



NWS Weather Prediction Center

Updated 6:00 am EDT, Tuesday, August 31, 2021



Rainfall Summary

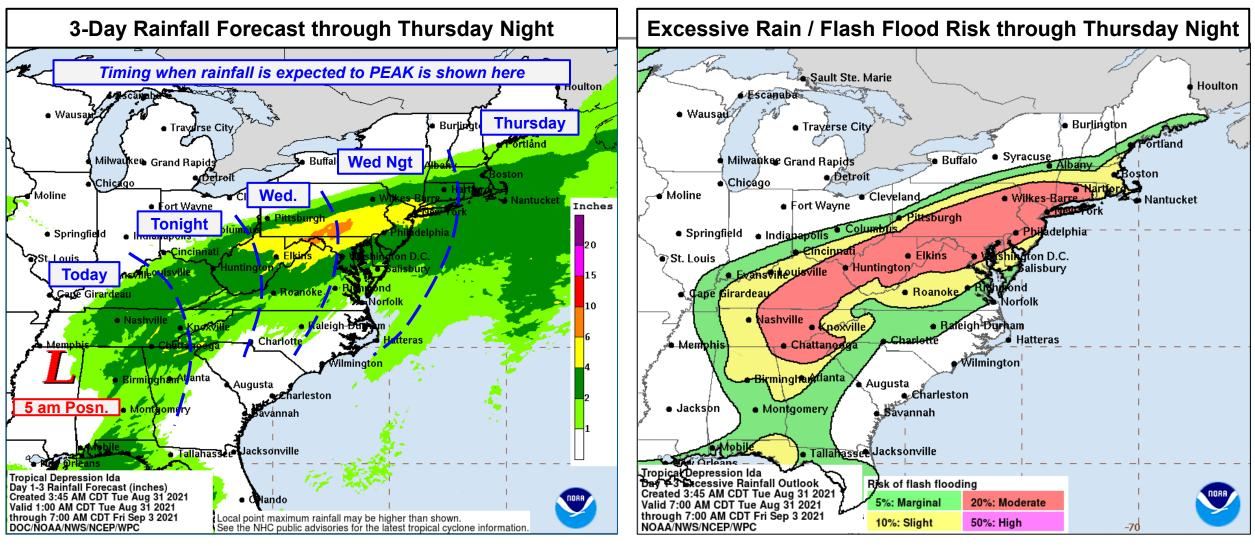
- Heaviest rain fell over southeast Louisiana, and coastal Mississippi and Alabama, with estimated totals of 8-14 inches, and isolated maxima potentially as high as 18-20 inches.
- Estimated totals northward along and east of the track of Ida now range from 3-6 inches across E MS, W AL, and C TN.

Selected Observations

15.73"	Rigolets, LA <i>(11 PM Mon)</i>
13.73"	New Orleans, LA <i>(11 PM Mon)</i>
11.35"	6mi N Pascagoula, MS <i>(11 PM Mon)</i>
10.66"	Hancock, MS <i>(11 PM Mon)</i>
10.40"	1mi WSW Bay St. Louis, MS <i>(11 PM Mon)</i>

NWS Weather Prediction Center

Updated 6:00 am EDT, Tuesday, August 31, 2021



Rainfall diminishing today across much of the Southeast, with a secondary rainfall maximum (*3-6 inches, locally higher*) expected from West Virginia and western Maryland into southern Pennsylvania and northern New Jersey.

Moderate Risk along the track of Ida. A Moderate Risk correlates to the potential for numerous flash flood events, with significant events possible in these areas

Tropical Depression Ida 7-DAY FLOOD HAZARD OUTLOOK

National Water Center

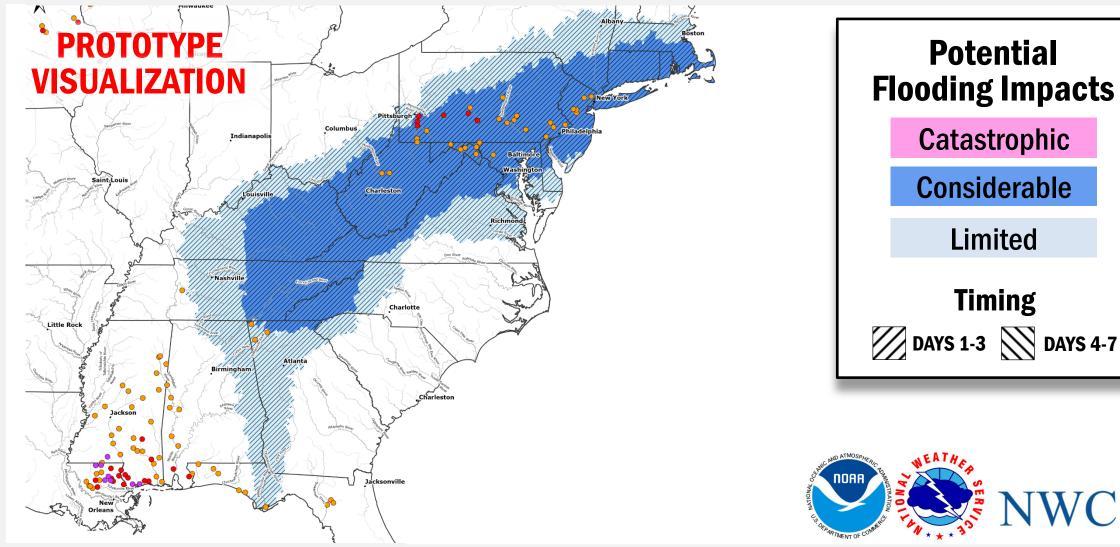


Image: A state of the state of the

Tropical Cyclone Ida

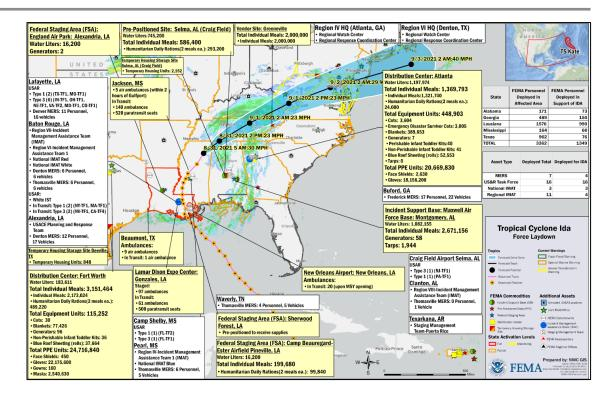
<u>Situation:</u> Widespread heavy rains and significant flooding likely for portions of the Gulf Coast, through the Tennessee Valley, Upper Ohio Valley, Central Appalachians, Mid-Atlantic and far southern New England as Ida continues to push northeast.

FEMA / Federal Response:

FEMA HQ:

- NRCC at Level I, with all ESFs and LNOs
- Major Disaster Declaration FEMA-4611-DR-LA on Aug 29; JFO established in Baton Rouge, LA
- Emergency Declaration FEMA-3568-EM-LA approved Aug 27
- Emergency Declaration FEMA-3569-EM-MS approved Aug 28
- National IMAT Red and White, and Region VII IMAT deployed to Baton Rouge, LA
- National IMAT Blue deployed to Pearl, MS
- Region VIII IMAT deployed to AL EOC
- US&R:
 - $\circ~$ LNO to N-IMAT Red
 - \circ Region VI
 - Baton Rouge, LA: (1) White IST, (2) Type 1, and (2) Type-3 TFs
 - Lafayette, LA: (2) Type 1 and (6) Type 3 TFs staged
 - All teams are performing search and rescue operations and have swift water capabilities
 - $\circ~$ Region IV:
 - All resources have demobilized
- MERS:
 - $\circ~$ Denton, Denver, Thomasville, Maynard, and Frederick MERS to support Region VI or IV, IMATs, and USAR teams
 - $\circ~$ 3 Mobile Communication Operations Vehicles (MCOVs) staged in Thomasville, GA; 5 staged in ISB Alexandria, LA





DOD: 60 high water vehicles staged in TX; 14 rotary wing aircraft staged in TX/VA **USCG:** 49 (+22) rotary wing aircraft in AL and TX for SAR; 39 surface assets prepositioned for port assessment

USGS: Storm surge sensors deployed in LA and MS for water height monitoring **EPA:** Light Incident Management Team established in Region VI

AS $(\overset{\circ}{\mathbb{R}})$ $(\overset{\circ}{\mathbb{R})}$ $(\overset$

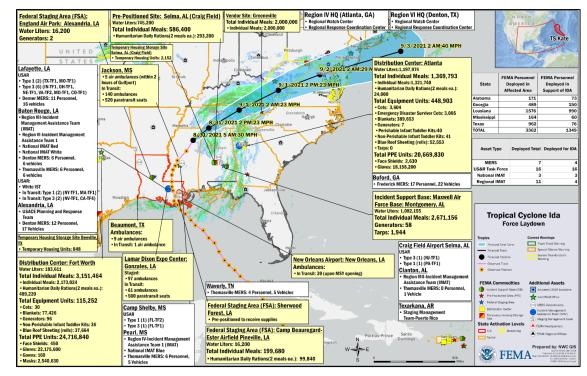
Tropical Cyclone Ida

Lifeline Impacts:

- Safety and Security: Search and Rescue teams staged; no shortfalls reported
 LA: 2 levees overtopped
- Food, Water, Shelter:
 - o LA: 155 water system outages impacting 441k people in 17 parishes
 - LA: 16 water systems under boil water advisory impacting 319k people in 9 parishes
- Health and Medical:
 - $\circ~$ 1,755 patients evacuated from LA and MS healthcare facilities
 - $\circ\;$ LA: Patients evacuated from 10 hospitals; 2 hospitals in process of evacuating
 - LA: 6 parishes report extensive damage; hospitals with 90% power outage in Assumption Parish; Orleans Parish hospitals on generators and rationing water and fuel
 - o 140 ambulances staged in MS
 - $\circ~$ Public Health Emergency Declaration for LA and MS, Aug 28 $\,$
- Energy: 190 (+6) generators staged
 - o LA: 990k (46%) customers without power (Eagle-I, as of 6:15 a.m. ET)
 - MS: 46k (4%) customers without power (Eagle-I, as of 5:45 a.m. ET)
- Communications:
 - 911 communications in New Orleans has been restored; remain limited to some parishes in surrounding area

State/Local Response:

- LA EOC at Full Activation (COVID and TC Ida); Governor declared State of Emergency
- MS EOC at Partial Activation (COVID-19 and TC Ida)
- AL EOC at Normal Operations, Governor declared a State of Emergency
- WV Governor declared a State of Preparedness



FEMA Regional Response:

Region VI:

- RWC at Enhanced Watch, 24/7
- RRCC at Level I, day shift, with all ESFs; 24/7 (limited night shift)
- IMAT-1 & 2 deployed to IOF in Baton Rouge, LA

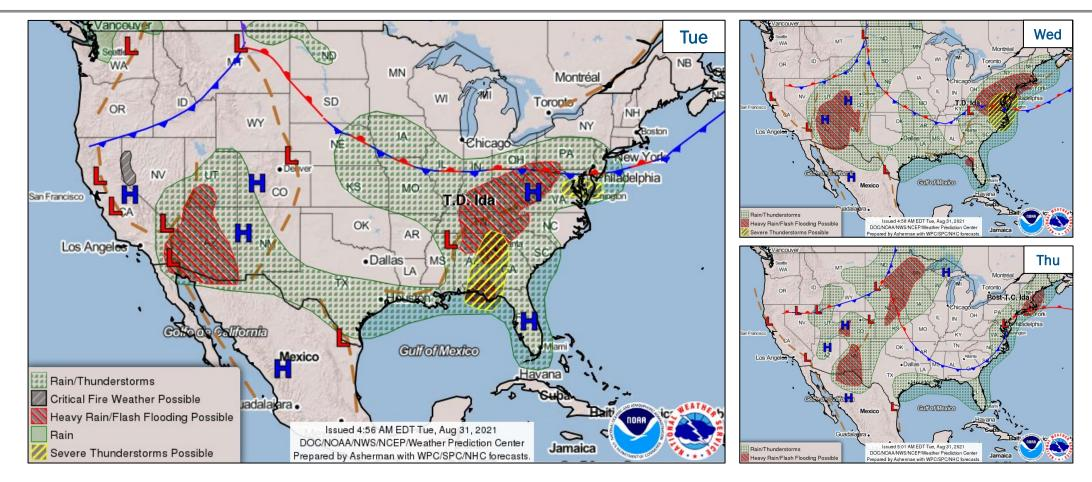
Region IV:

- RRCC at Level II day shift, with all ESFs, DCE and USCG; 24/7 (modified night shift)
- IMAT-1 deployed to MS; IMAT-2 deployed to TN (flooding)



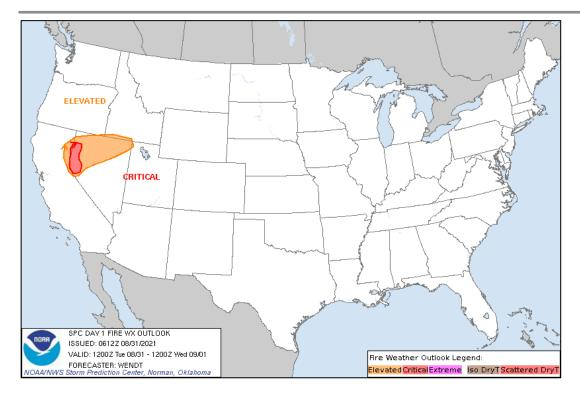


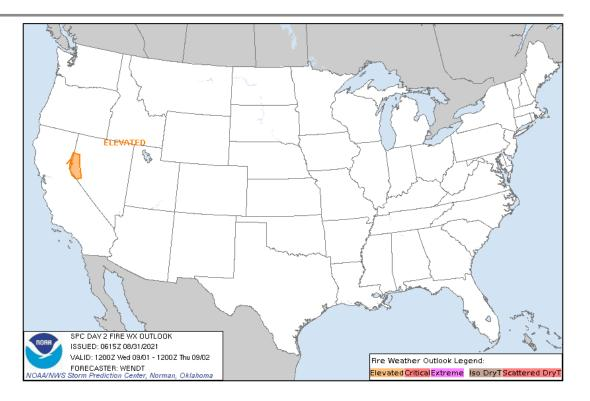
National Weather Forecast





Fire Weather Outlook





Today

Tomorrow

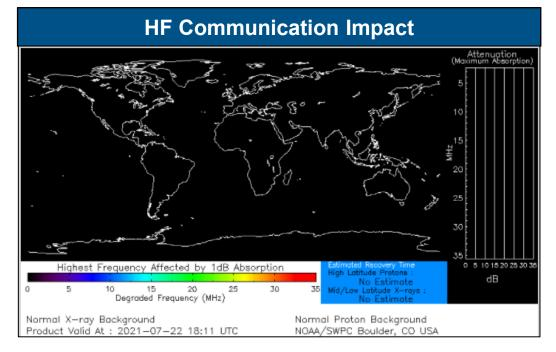


National Watch Center

Space Weather Outlook

	Space Weather Activity	Geomagnetic Storms	Solar Radiation	Radio Blackouts			
Past 24 Hours	None	None	None	None			
Next 24 Hours	None	None	None	None			
For further information on NOAA Space Weather Scales refer to: http://www.swpc.noaa.gov/noaa-scales-explanation							

For further information on Sunspot Activity refer to: <u>https://www.swpc.noaa.gov/phenomena/sunspotssolar-cycle</u>



Sunspot Activity







Wildfire Summary

Fire Name		Acres	Percent	Fuencetions	Structur	res (Homes / O	ther)	Fatalities /	Regina Winnipeg																						
(County, ST)	FMAG #	Burned	Contained	Evacuations	Threatened	Damaged	Destroyed	Injuries	TWENTYFIVE MILE																						
Dixie	5400-FM-CA	777,741	48%	M: 2,602 (-3)	H: 13,583 (+2.1k)	H: 56	H: 701	0/6																							
(Plumas, CA)		(+12k)	_	V: 0	0:31	0: 36	0: 576	0 / 0																							
Monument	5412-FM-CA	166,967	29%	M: 4,400 (+2.4k)	H: 5,780	Н: З	H: 20	0/6	GREAT-PLAINS FMAG Summary																						
(Trinity, CA)		(+3.8k)		V: 0	0: 4,800	0:0	0: 30	0,0] , , ,	DIXIE																			
Caldor		186,568	15% (+2)	M: 51,658 (+11.6k)	H: 32,526 (+11.5k)	H: 25	H: 482 (+10)	0.(2	COLORADO																						
(El Dorado, CA)	5413-FM-CA (+	(+18k)		V: 0	0: 1,153 (+633)	0: 14	0: 181	0/3	0/3	0/3	073	073	073	073	070	CALLEP OF FRENCH Lis V gas Concentration (Source Concentration Concentra															
French	5416-FM-CA	25,411	33% (+7)	M: 706 (-163)	H: 1,668 (-426)	Н: З	H: 19	0 / 17	Los Angeles Sino Diego																						
(Kern, CA)	5410-FIVI-CA	(+491)	33% (+7)	V: 0	0: 2,355 (-602)	0: 2	0: 31	0/17		2/2 Development and a second s																					
Twentyfive Mile	5414-FM-WA	12,696	31% (+3)	M: 1,028	H: 688	H: 0	H: 1	0/4																							
(Chelan, WA)	3414-FIVI-VVA	(+482)	31% (T3)	V: 0	0: 84	0:0 0:12	0:12		0/4	0/4	0/4	0/4	0/4	0/4] 0/4	0/4	0/4	0/4	0/4	0/4] 0/4	0/4	0/4	0/4	0/4] 0/4	0/4	0/4	0/4	0/4] 0/4
Schneider		80,841		M: 240	H: O	H: 0	H: 0																								
Springs (Yakima, WA)	5415-FM-WA	(+4k)	8%	V: 0	0:0	0: 0	0: 0	0/6																							



Caldor Fire – California

Fire Name	Fire Name FMAG #		Percent	Evenuetiona	Struct	Fatalities /		
(County, ST)	FINIAG #	Burned	Contained	Evacuations	Threatened	Damaged	Destroyed	Injuries
Caldor (El Dorado, CA)	5413-FM-CA	186,568 (+18k)	15% (+2)	M: 51,658 (+11.6k)	H: 32,526 (+11.5k)	H: 25	H: 482 (+10)	0 / 2
				V: 0	0: 1,153 (+633)	0: 14	0: 181	0/3

<u>Situation:</u> Mandatory evacuations for all South Lake Tahoe (population 21k) and surrounding communities. Active portions of the fire are currently 4 miles from the Tahoe Airport, and 5.5 miles from the central business district of South Lake Tahoe. The Caldor Fire is affecting El Dorado, Alpine, Amador and Placer counties. This fire is likely to continue burning over the coming weeks.(*RIX*, as of 1:21 a.m. ET)

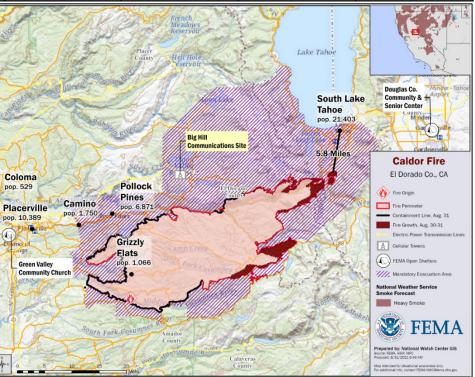
Impacts:

- Critical fiber optic infrastructure from El Dorado County to Lake Tahoe is threatened affecting essential 911 systems and numerous cell towers
- PG&E distribution/transmission lines, distribution substations and telecom towers resources threatened
 - Provides power to thousands of customers in El Dorado/surrounding areas; value of assets estimated to be \$11M
- Approximately 4k (3.2% of county) customers without power (DOE Eagle-I, 6:30 a.m. ET, Aug 31)
- HWY 50 closed from Sly Park to the Hwy 50/Hwy 89 junction; HWY 50 is a major Trans-Sierra HWY vital to emergency evacuation (ICS-209, 8:45 p.m. ET, Aug 29)
- Barton Hospital (40 bed) evacuated; emergency operations transferred to Zephyr Cove, NV (RIX 8:33 p.m. ET)

Response:

- Total personnel assigned: 3,302 (ICS-209 as of 9:00 a.m. ET, Aug 28)
- 60% of perimeter inspected; damage inspections in progress (ICS-209, 9:00 p.m. ET, Aug 27)
- Anticipated containment date: September 8 (ICS-209 as of 9:00 p.m. ET, Aug 27)
- Firefighting air tankers throughout state are flying suppression missions
- 6 shelters open with 431 occupants (El Dorado County) (ARC Midnight Shelter Count, 7:01 a.m. ET)
- Region IX IMAT-2 and LNO deployed to CA EOC in Sacramento
- CA & NV EOCs at Full Activation
- Governors of CA and NV declared States of Emergency





Joint Preliminary Damage Assessments

Decien	State /	Incidente	IA	Number of	Ctort End	
Region	Location	Incidents	PA	Requested	Complete	Start – End
		Severe Storms and Flooding	IA	0	0	N/A
	NH	Jul 29-30	PA	2	0	TBD – TBD
1		Severe Storms and Flooding	IA	0	0	N/A
1		Jul 17-19	PA	3	1	8/4 – TBD
	MA	Severe Storms and Flooding	IA	0	0	N/A
	IVIA	Jul 16-21	PA	5	0	8/10 - TBD
п	II NY	Tropical Storm Fred	IA	1	0	8/31 - TBD
11		Aug 19	PA	0	0	N/A
N7	N/ NO	Severe Weather	IA	3	0	8/25 - TBD
IV	NC	Aug 16	PA	7	0	8/25 - TBD
V	Red Lake	Tornado	IA	1	0	8/30 – TBD
v	Nation	Jul 26	PA	1	0	8/30 – TBD
	UT	Flooding	IA	7	0	8/24 - TBD
Vali	UT	Jul 15–Aug 19	PA	7	0	8/24 - TBD
VIII	NAT	Richard Spring Wildfire	IA	0	0	9/7- TBD
	MT	Jun 15 and continuing	PA	3	0	9/7- TBD
V		Bootleg Fire	IA	2	0	9/7 – TBD
X OR	UR	Jul 6	PA	0	0	N/A



Declaration Requests in Process – 6

State / Tribe / Territory – Incident Description	Туре	IA	PA	HM	Requested
Fort Peck Assiniboine & Sioux Tribes – Severe Storm, Straight-line Winds, and Flooding	DR	Х		Х	Aug 3
ND – Severe Storms, Straight-line Winds, and Flooding	DR		Х	Х	Aug 9
MO – Severe Storms, Straight-line Winds, and Flooding	DR		Х	Х	Aug 13
NE – Severe Storms and Straight-line Winds	DR		Х	Х	Aug 18
KY – Severe Storm and Flooding	DR	Х		Х	Aug 19
NC – Tropical Storm Fred	DR	Х	Х	Х	Aug 27

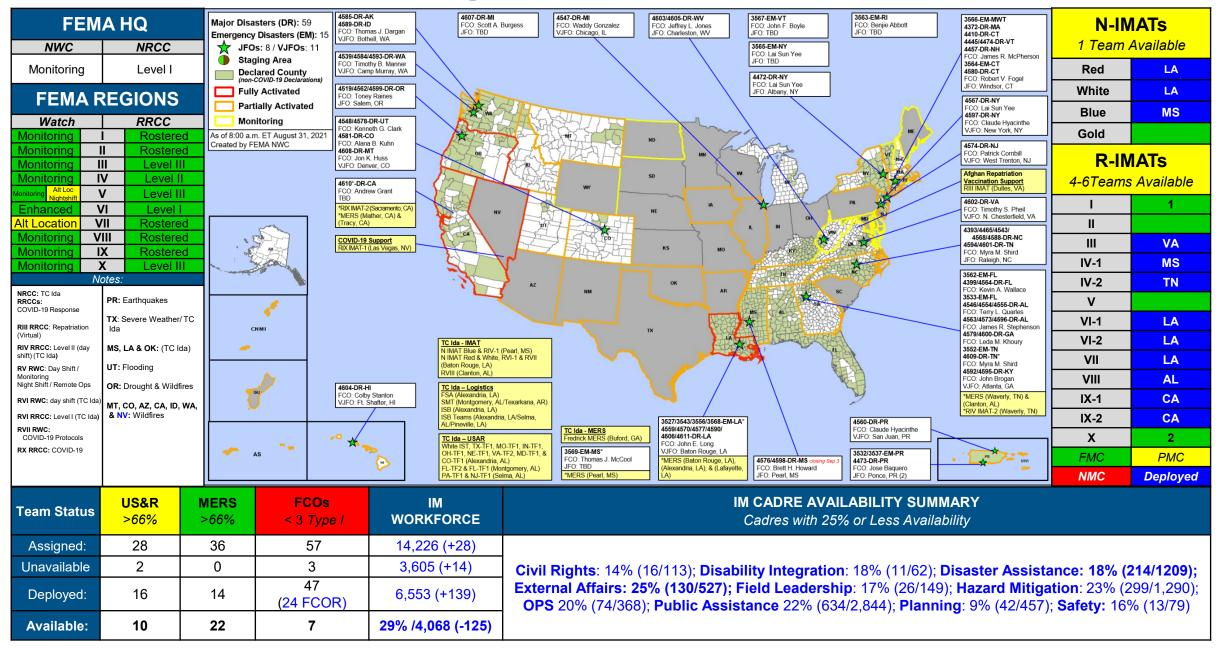


Declaration Amendments

Declaration	Number	Issued	Action
FEMA-3569-EM-MS	1	30 Aug	Adds 58 counties for emergency protective measures (Category B), including direct Federal assistance under the Public Assistance program
FEMA-3563-EM-RI	1	30 Aug	Closes the incident period effective August 24, 2021
FEMA-3565-EM-NY	2	30 Aug	Closes the incident period effective August 24, 2021



FEMA Common Operating Picture



Public Assistance Grant Program

					A Project Wo	f 08/3					
	Emerge	ncy Work			Permanent W	/ork					
PA Category	A - Debris Removal	B - Protective Measures	C - Roads & Bridges	D - Water Control Facilities	E - Public Buildings	F-P	ublic Utilities	G - Recreational or Other	H - Fire Management	Z - State Management	Total
Number Of PWs Obligated	59	175	53	1	107		28	37	0	67	527
Federal Share Obligated	\$9,565,053.39	\$176,844,279.28	\$8,155,295.00	\$691,440.38	\$25,217,207.76	\$5	,400,202.56	\$5,747,363.40	\$0	\$5,314,231.70	\$236,935,073.4
	Public	Assistance C 08/16/2021 th	· · · · · · · · · · · · · · · · · · ·					CO/	ID-19 Oblig/ as of 08/30/21		
\$600,000,000	1						Total P	ublic Assistance	Obligated: \$3	80,650,819,7	29.00
\$500,000,000				Z - State Management				This W	eek's PA Hig	ghlights	
\$400,000,000				G - Recre	 H - Fire Management In 4482-CA G - Recreational or Other \$33 				ited for Catego	ory B – Protect	ive Measures
\$300,000,000				F - Public			In 4510	-			
\$200,000,000				D - Water Control Facilities Solution and Solut				ory B – Protect	ive Measures		
\$100,000,000				C - Roads	s & Bridges		In 450	-	tod for Cotors	Nru D. Drotoot	
\$0	Last Wee	k T	his Week		ctive Measures			\$20 Million obliga		ory B – Protect	ive measures
	\$ 569,238,		6,935,073	A - Debris	s Removal						



Direct Housing

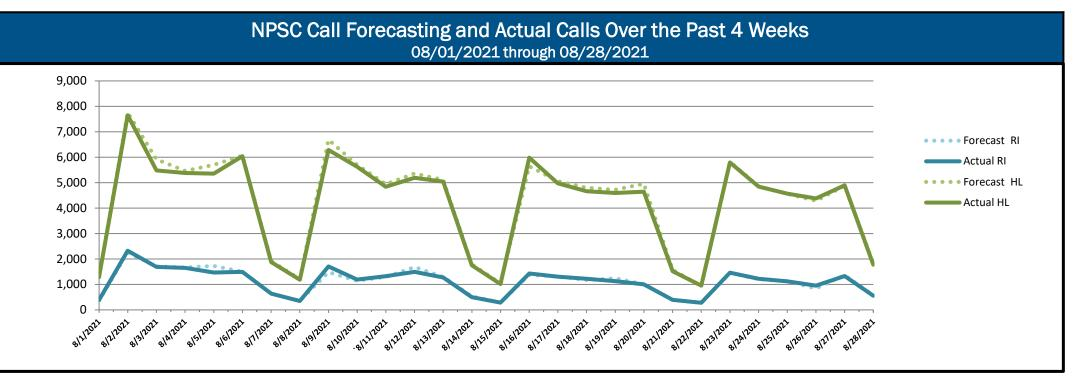
Total Households in FEMA Direct Housing per State Past Year per Week, 08/31/2020 – 08/30/2021. There are currently 2,362 Households Occupying 2,416 Temporary Units.	DR	IA Declaration Date	Program End Date	Current # of Households in Direct Housing (Weekly Change)
3,000	4570-LA	10/16/2020	4/16/2022	140 (0)
	4569-CA	10/16/2020	4/16/2022	6 (0)
	4562-OR	9/15/2020	3/15/2022	180 (0)
2,500 -	4559-LA	8/28/2020	2/28/2022	1989 (-2)
	4558-CA	8/22/2020	2/22/2022	31 (-1)
2,000 -	4407-CA	11/12/2018	5/12/2020	9 (-1)
	4399-FL	10/11/2018	4/11/2020	3 (0)
	4339-PR	9/20/2017	9/20/2019	1 (0)
1,500 -	4332-TX	8/25/2017	8/25/2019	3 (0)
1,000 -	OR			Han and the second
	CA 			PRI
		TX		, FL
■ 4407-CA ■ 4399-FL ■ 4339-PR ■ 4332-TX ■ 4277-LA ■ 4421-IA ■ 4559-LA ■ 4562-OR ■ 4558-CA ■ 4570-LA ■ 4569-CA	Sta	ates with Currer	tly Occupied U	nits



National Watch Center

NPSC Call Activity

NPSC Call Activity in the Past Week 08/22/2021 through 08/28/2021							
Call Type	Projected Calls	Actual Calls					
Registration Intake:	6,840	6,935					
Helpline:	27,181	27,219					
Combined:	34,021	34,154					

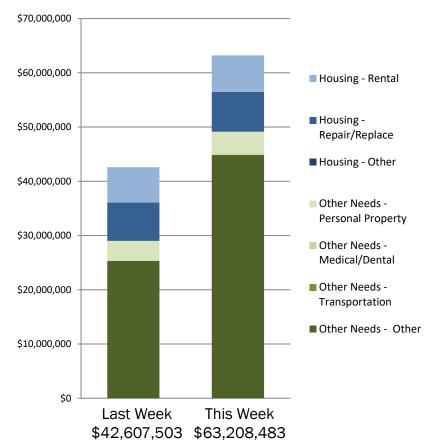




National Watch Center

Individual Assistance Activity

IHP Approved per Category in the Past 2 Weeks – 08/16/2021 through 08/30/2021







Helping people before, during, and after disasters.



Scan to subscribe to this briefing.