FEMA National Watch Center

Daily Operations Briefing

Friday, September 3, 2021 8:30 a.m. ET



National Current Ops / Monitoring

New Significant Incidents / Ongoing Ops

- Tropical Cyclone Ida Response and Recovery
- Wildfire Activity Western U.S.
 - Caldor Fire CA

Hazard Monitoring

- Heavy rain / flash flooding Central U.S.
- Tropical Activity
 - Atlantic:
 - Hurricane Larry
 - Disturbance 1: Low (30%)
 - Disturbance 2: Low (near 0%)
 - Eastern Pacific: Disturbance 1: Low (20%)

Disaster Declaration Activity

- Request for Major Disaster Declaration AZ
- Approval of Emergency Declaration NY & NJ

Event Monitoring

None

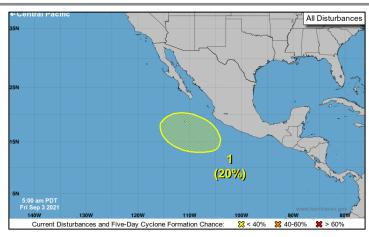


Tropical Outlook - Five Day

Central Pacific



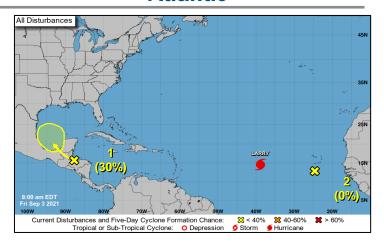
Eastern Pacific



Disturbance 1 (as of 8:00 a.m. ET)

- Located off southwestern coast of Mexico
- Conditions expected to be conducive for some gradual development
- Formation chance: 48 hours: Low (near 0%);5 days: Low (20%)

Atlantic



Hurricane Larry (Advisory #11 as of 5:00 a.m. ET)

- 970 miles W of the southernmost Cabo Verde Islands
- Moving WNW at 20 mph
- Maximum sustained winds 90 mph
- Expected to become a major hurricane by tonight

Disturbance 1 (as of 8:00 a.m. ET)

- Located over Gulf of Honduras
- Could move over the southwestern Gulf of Mexico late this weekend
- Formation chance: 48 hours: Low (near 0%); 5 days: Low (30%)

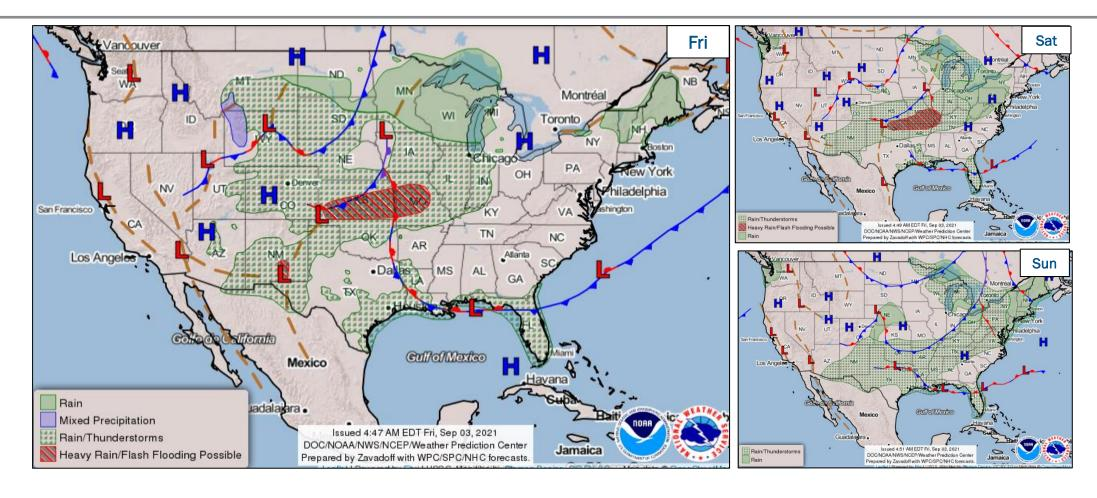
Disturbance 2 (as of 8:00 a.m. ET)

- 100 miles S of the southernmost Cabo Vere Islands
- Formation chance: 48 hours: Low (near 0%); 5 days: Low (near 0%)



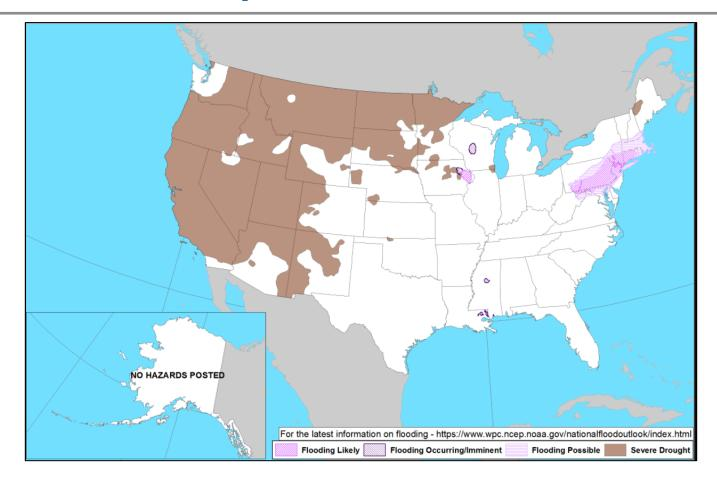
National Watch Center

National Weather Forecast





Hazards Outlook - Sep 5-9





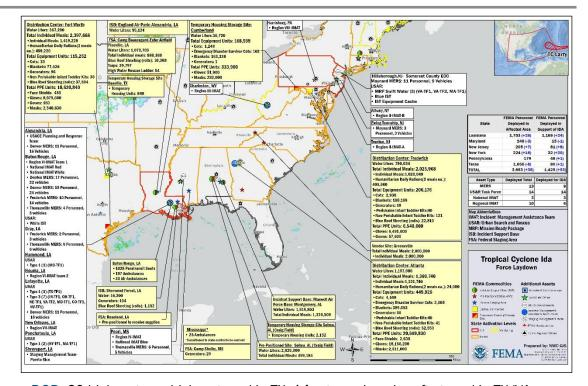
Tropical Cyclone Ida

<u>Situation:</u> Remnants of Ida impacted the Mid-Atlantic and Northeast overnight, bringing heavy rain, flooding and high winds. There were four tornado touchdowns in Maryland and one in New Jersey. Ida has left the U.S. and has moved offshore.

FEMA / Federal Response:

FEMA HQ:

- NRCC at Level I, 24/7, with all ESFs and LNOs
- Major Disaster Declaration FEMA-4611-DR-LA on Aug 29; JFO established in Baton Rouge, LA
- Emergency Declaration: Approved for LA, MS, NJ and NY
- National IMAT Red and White deployed to Baton Rouge, LA
- Region VII IMAT deployed to New Orleans, LA
- National IMAT Blue demobilized from Pearl, MS / FMC
- Region VIII IMAT deployed to Harrisburg, PA
- US&R:
 - All teams are performing search and rescue operations and have swift water capabilities
 - LNO to N-IMAT Red
 - o Region VI
 - Baton Rouge, LA: (1) White IST; Hammond, LA: 1 Task Force demobilized;
 Ponchatoula, LA: 2 Task Forces; Lafayette, LA: (1 (-1)) Type 1 and (2 -4)) Type 3 task forces
 - LNO deployed to National IMAT Red (Baton Rouge, LA)
 - All teams are performing search and rescue operations and have swift water capabilities
 - Region II
 - (1) IST to Hillsborough, NJ
 - 3 Mission Ready Packages-Water Rescue staged in Hillsborough, NJ
- MERS:
 - Denton, Denver, Thomasville, Maynard, and Frederick MERS to support Region VI or IV, IMATs, and USAR teams



DOD: 60 high water vehicles staged in TX; 14 rotary wing aircraft staged in TX/VA USCG: 34 air assets conducting damage assessments, investigating SAR cases USGS: Storm surge sensors deployed in LA and MS for water height monitoring EPA: Light Incident Management Team established in Region VI



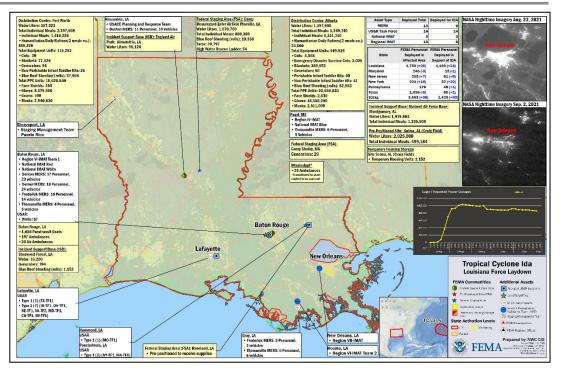
Tropical Cyclone Ida - FEMA Region VI



Lifeline Impacts:

- Safety and Security:
 - LA: Overall search and rescue activities in LA projected to reach end-state by 9/4;
 USAR teams deployed to NJ in response to extreme weather from the remnants of Ida
- Food, Water, Shelter:
 - LA: 137 water systems under boil water advisory impacting 887k people (Region VI Hurricane Ida Incident Report as of Sept 2)
 - LA: 23 (-4) shelters open with 2,128 (-87) occupants (ARC Midnight Shelter Count as of 7:00 a.m.
 ET)
- Health and Medical:
 - LA has evacuated 14 hospitals and has partially reopened several previously closed facilities
- Energy:
- O LA: 827k (-3.7k)(38.5%) customers without power (DOE Eagle-I as of 7:45 a.m. ET)
- Temporary Emergency Power Planning and Response Teams, contractor support, and 249th Prime Power mobilized to conduct power assessments and installations (NRCC SLB as of 6:00 a.m. ET, Sept 1)
- o 191 generators staged or in use supporting impacted areas
- Communications:
 - o 16 MCOVs to support command and control and site intake/registration
 - 911 communications in New Orleans has been restored; remain limited to some parishes in surrounding area
- Transportation:
 - LA: public rail closed pending assessment; ports reopening as deemed safe; commercial air services in New Orleans limited (NRCC SLB as of 6:00 a.m. ET, Sept 3)





State/Local Response:

LA EOC at Full Activation (COVID and TC Ida); Governor declared State of Emergency

FEMA Region VI Response:

- Enhanced Watch, 24/7
- RRCC at Level I, day shift only, with all ESFs
- IMAT-1 deployed to JFO in Baton Rouge, LA
- IMAT-2 deployed to Houma (Branch 3), LA

































Tropical Cyclone Ida – FEMA Region II

Situation: Remnants of Ida brought heavy rain, wind, and flooding to the Region. Numerous rivers are at flood stage; most are at moderate flood stage, but several are at major flood stage.

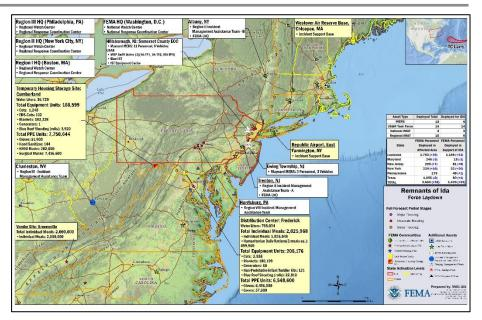
Lifeline Impacts:

- Safety and Security:
 - Numerous water rescues performed
 - o Partial building collapse in NJ with 12 injuries
- Food, Water, Shelter:
 - O NJ: 6 (-1) shelters open with 335 (+160) occupants (ARC Midnight Shelter Count as of 7:00 a.m. ET)
 - O NY: 1 shelter open with 18 (+11) occupants (ARC Midnight Shelter Count as of 7:00 a.m. ET)
- Health and Medical:
 - o NJ: Hunterdon Medical Center is requesting full divert status due to possible water penetrating their electrical system; RWJ Hospital, Rahway, NJ without power
 - Fatalities:
 - O NY: 4 confirmed (Region II SpotRep 11:00 a.m. ET); 9 unconfirmed (open-source media)
 - O NJ: 14 (Region II SpotRep 11:00 a.m. ET)
- Energy:
 - o NJ: 13.3k (+7.7k) (0.33%); NY: 7k (-1k) (0.10%) customer outages statewide (DOE Eagle-I as of 5:30 a.m. ET)
- Transportation:
 - Widespread road closures and delays especially in metropolitan area of NJ/NY
 - Widespread rail suspensions
 - Flight cancellations and delays

State/Local Response:

- NJ EOC at Full Activation (Ida); Governor declared a state of emergency
- NY EOC at Partial Activation (COVID); Governor declared a state of emergency
- NYC Mayor declared a state of emergency and issued city-wide travel ban





Federal/FEMA Response:

- Enhanced Watch
- RRCC at Level III, 24/7 (Virtual, in-office at 7:00 a.m. ET Sep 3) with ESFs 1, 3, 6, and DCE
- IMAT, DCE, and ESFs 3 and 8 deployed to NJ EOC
- LNOs deployed to NJ and NY EOCs
- Emergency Declarations approved for NY & NJ

Declaration Approved – New York

Declaration Type: Emergency Declaration – FEMA-3572-EM-NY

Date Requested: Sept 2
Date Approved: Sept 2

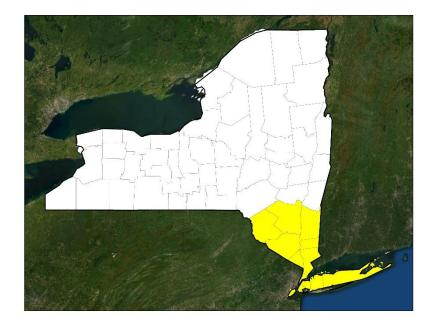
Incident: Hurricane Ida

Incident Period: Sept 1, 2021, and continuing

Provides:

 PA: To provide emergency protective measures (Category B), limited to direct federal assistance and reimbursement for mass care including evacuation and shelter support at 75 percent federal funding for 14 counties

FCO: Lai Sun Yee







Declaration Approved – New Jersey

Declaration Type: Emergency Declaration – FEMA-3573-EM-NJ

Date Requested: Sept 2
Date Approved: Sept 2

Incident: Hurricane Ida

Incident Period: Sept 1, 2021, and continuing

Provides:

 PA: To provide emergency protective measures (Category B), limited to direct federal assistance and reimbursement for mass care including evacuation and shelter support at 75 percent federal funding for 21 counties

FCO: Patrick Cornbill

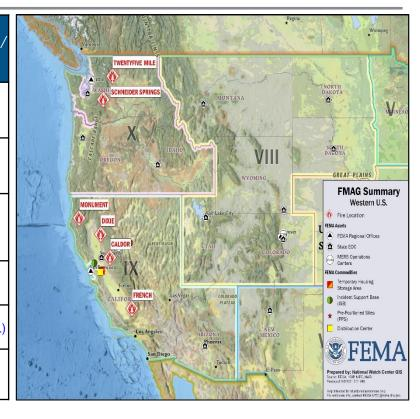






Wildfire Summary

Fire Name	FMAG #	Acres Burned	Percent Contained	Francisco	Structur	Fatalities /		
(County, ST)				Evacuations	Threatened	Damaged	Destroyed	Injuries
Dixie	5400-FM-CA	865,703 (+18.4k)	55% (+3)	M: 3,897 (-3)	H: 12,707	H: 56	H: 704	0/8
(Plumas, CA)				V: 0	0:31	0: 36	0: 578	
Monument	5412-FM-CA	176,463 (+1.7k)	30% (+1)	M: 750 (-550)	H: 5,780	H: 3	H: 20	0/6
(Trinity, CA)	0 122 1 111 0/1			V: 0	0: 4,800	0: 0	0: 30	
Caldor (El Dorado, CA)	5413-FM-CA	210,893 (+2.9k)	27% (+4)	M: 49,763 (-1.4k)	H: 30,878 (-486)	H: 29 (+3)	H: 649 (+54)	0/3
				V: 0	0: 1,023	0: 14	0: 196 (+11)	
French	5416-FM-CA	25,871 (+17)	43%	M: 706	H: 329	H: 3	H: 19	1 / 10
(Kern, CA)	5416-FIVI-CA			V: 0	0: 443 (+10)	0: 2	0:31	1 / 19
Twentyfive Mile	5414-FM-WA	14,119 (+201)	37%	M: 1,028	H: 688	H: 0	H: 2 (+1)	0/6(+1)
(Chelan, WA)				V: 0	0: 84	0: 0	0: 12	
Schneider	5415-FM-WA	/A 84,509 (+862)	10% (+2)	M: 240	H: O	H: 0	H: 0	_
Springs (Yakima, WA)				V: O	0: 0	0: 0	0: 0	0/7



(Evacuations: M = Mandatory / V = Voluntary; Structures: H = Homes and Mixed Commercial/Residential / O = Non-residential Commercial/Other Minor Structures)



Caldor Fire - California

Fire Name	I FMAG#		Percent Contained	Evacuations	Struct	Fatalities /		
(County, ST)					Threatened	Damaged	Destroyed	Injuries
Caldor		010 903 (10 01)	270/ (+4)	M: 49,763 (-1.4k)	H: 30,878 (-486)	H: 29 (+3)	H: 649 (+54)	0 / 3
(El Dorado, CA)	5413-FM-CA	210,893 (+2.9k)	27% (+4)	V: 0	0: 1,023	0: 14	0: 196 (+11)	0/3

<u>Situation:</u>, The fire has reached the neighborhoods on the outskirts of South Lake Tahoe, but the urban areas are not currently burning.

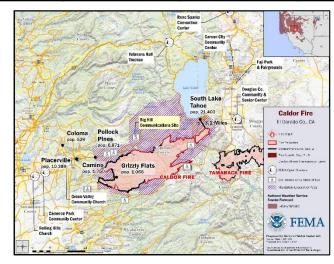
Impacts:

- · Safety and Security:
 - Mandatory evacuations in effect for nearly 50,000 people from the Tahoe Basin into Nevada (ICS 209)
 - Public safety facilities threatened include Pioneer Protection district Stations, Amador-El Dorado Unit Headquarters, and the El Dorado National Forest-Pacific Ranger Station
- · Food, Water, Shelter:
 - 9 (-2) congregate shelters open with 380 (-6) occupants (both CA and NV) (Region IX SLB as of 8:00 p.m. ET Sep.2)
 - 2 non-congregate shelters open with 6 occupants (Region IX SLB as of 8:00 p.m. ET Sep.2)
- Energy: 2,234 customers (1.87%) remain without power in El Dorado County (DOE, Eagle-I as of 7:45 a.m. ET)
- Communications: Critical fiber-optic infrastructure is threatened, affecting essential for 911 systems and numerous cell towers
- Transportation: Numerous road closures remain in effect

State/Local Response:

- CA EOC at Full Activation (Wildfires and COVID); Governor issued a State of Emergency for El Dorado, Alpine, Amador and Placer counties
- NV EOC at Full Activation (Wildfires and COVID); Governor issued a State of Emergency





Federal/FEMA Response:

- Region IX RWC continues to monitor
- Region IX IMAT-1 and IMAT-2 deployed to CA EOC in Sacramento
- LNOs deployed to CA and NV
- FEMA Logistics Staging Management Team (SMT) deployed to Travis AFB, CA;
- Incident Support Base (IS) team deployed to Naval Air Station in Fallon, CA
- NWC is monitoring; NRCC at Level 1, 24/7 (TC Ida)
- FEMA-4610-DR-CA was approved August 24 for CA Wildfires
- FEMA-3571-EM-CA was approved September 1 for Caldor Fire
- RX IMAT deployed to NV EOC, Carson City, NV

Joint Preliminary Damage Assessments

Dodina	State /	Institute	IA	IA Number of Counties		Chamb Final	
Region Location	Incidents	PA	Requested	Complete	Start - End		
		Severe Storms and Flooding	IA	0	0	N/A	
	NH	Jul 29-30	PA	2	0	TBD – TBD	
,	I INFI	Severe Storms and Flooding	IA	0	0	N/A	
'		Jul 17-19	PA	3	2	8/4 - TBD	
	MA	Severe Storms and Flooding	IA	0	0	N/A	
	IVIA	Jul 16-21	PA	5	0	8/10 - TBD	
	II NY	Tropical Storm Fred	IA	1	0	8/31 - TBD	
l II		Aug 19	PA	0	0	N/A	
IV/	IV NC	Severe Weather	IA	3	2	8/25 - TBD	
l IV		Aug 16	PA	7	2	8/25 - TBD	
V	Red Lake	Tornado	IA	1	1 (+1)	8/30 - 9/1	
V V	Nation	Jul 26	PA	1	0	8/30 - TBD	
	UT	Flooding	IA	7	0	8/24 - TBD	
		Jul 15-Aug 19	PA	7	0	8/24 - TBD	
\////	VIII MT	Richard Spring Wildfire	IA	0	0	9/7- TBD	
VIII		Jun 15 and continuing	PA	3	0	9/7- TBD	
	СО	Flooding	IA	0	0	N/A	
		Jul 20-Aug 2	PA	1	0	8/31 - TBD	
V	X OR	Bootleg Fire	IA	2	0	9/7 - TBD	
Δ.		Jul 6	PA	0	0	N/A	



Declaration Request - Arizona

Declaration Type: Major Disaster Declaration

Requested: September 2

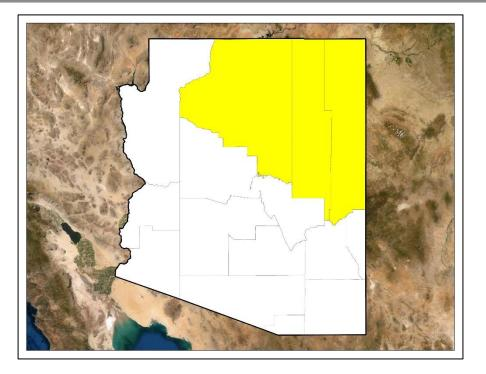
Incident: Severe Storms and Flooding

Incident Period: July 22-24

Requested:

PA: 3 counties

Hazard Mitigation: Statewide





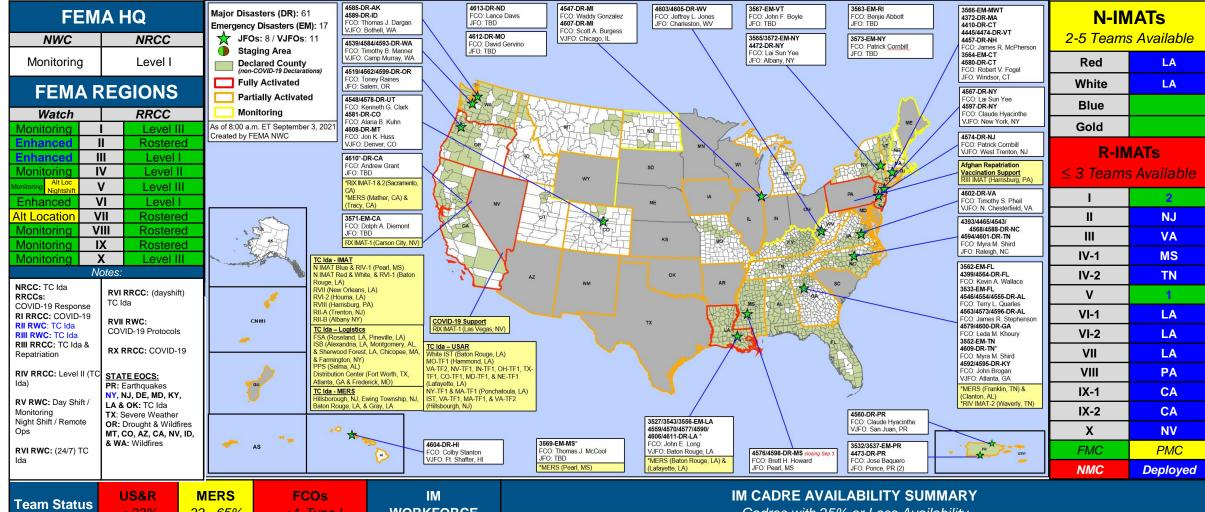


Declaration Requests in Process - 5

State / Tribe / Territory - Incident Description	Туре	IA	PA	НМ	Requested
Fort Peck Assiniboine & Sioux Tribes – Severe Storm, Straight-line Winds, and Flooding	DR	Χ		Х	Aug 3
NE – Severe Storms and Straight-line Winds	DR		Х	Х	Aug 18
KY – Severe Storm and Flooding	DR	Х		Х	Aug 19
NC -Tropical Storm Fred	DR	Χ	Х	Х	Aug 27
AZ – Severe Storm and Flooding	DR		X	X	Sep 2
NY - Severe Storm and Flooding - APPROVED Sep 2	EM		X		Sep 2
NJ - Remnants of Ida - APPROVED Sep 2	DR	X	X	X	Sep 2



FEMA Common Operating Picture



Team Status	US&R ≤33%	MERS 33 - 65%	FCOs <u><</u> 1 <i>Type I</i>	IM Workforce	
Assigned:	28	36	57	14,282 (+29)	
Unavailable	4 (+1)	0	2	3,534 (+98)	
Deployed:	15 (-1)	14 (-2)	44 (-3) (27 (+3) FCOR)	6,943 (+79)	
Available:	Available: 9 (-1) 22		11 (+3)	27% (+1) / 3,805 (+42)	

Cadres with 25% or Less Availability

Civil Rights: 9% (10/113); **Disability Integration:** 15% (9/62); **External Affairs:** 23% (120/530); **Field** Leadership: 17% (25/149); Hazard Mitigation: 20% (259/1,303); Human Resources: 25% (51/205); Information Technology: 22% (134/609); Logistics 18% (255/1,439); Operations: 19% (69/370); Public

Assistance: 21% (611/2,848);

Planning: 5% (25/456); Safety: 11% (9/79)



Helping people before, during, and after disasters.



Scan to subscribe to this briefing.