FEMA National Watch Center

Daily Operations Briefing

Monday, September 13, 2021 8:30 a.m. ET



National Current Ops / Monitoring

New Significant Incidents / Ongoing Ops

- Tropical Storm Nicholas
- Tropical Cyclone Ida Recovery FINAL
- Wildfire Activity Western U.S.
 - Caldor Fire CA

Hazard Monitoring

- Heavy rain and flash flooding possible western Gulf Coast
- Severe thunderstorms possible Upper Mississippi Valley to Great Lakes; Mid-Atlantic Tropical Activity
 - Atlantic:
 - Tropical Storm Nicholas
 - Disturbance 1: High (80%)
 - Disturbance 2: Medium (50%)
 - Eastern Pacific:
 - Disturbance 1: Medium (40%)

Disaster Declaration Activity

- Approved: Major Disaster Declaration -PA
- Approved: Major Disaster Declaration -CA
- 4 Amendments issued

Event Monitoring

United Nations General Assembly



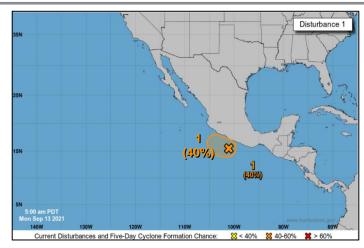
Tropical Outlook - Five Day

Central Pacific



 No new tropical cyclones are expected during the next five days

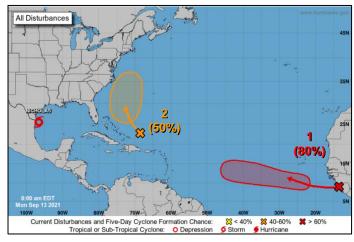
Eastern Pacific



Disturbance 1 (as of 8:00 a.m. ET)

- Located more than 100 miles southwest of Acapulco, Mexico
- Tropical depression could form during the next couple of days while it moves W or WNW just offshore of the coast of southern Mexico
- Formation chance: 48 hours: Medium (40%); 5 days: Medium (40%)

Atlantic



<u>Tropical Storm Nicholas</u> (Advisory #5A, as of 8:00 a.m. ET)

See following graphic

Disturbance 1 (as of 8:00 a.m. ET)

- Emerged off the west coast of Africa near the coasts of Guinea and Sierra Leone
- Tropical depression likely to form by late this week
- Formation chance: 48 hours: Low (30%); 5 days: High (80%)

Disturbance 2 (as of 8:00 a.m. ET)

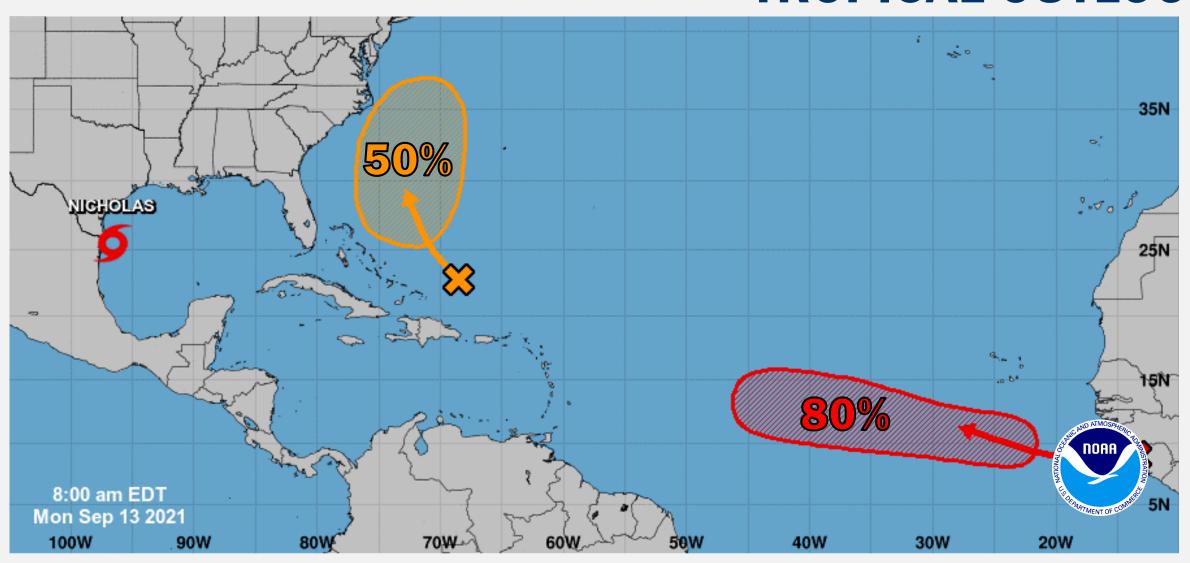
- Forecast to form by midweek a couple hundred miles N of the southeastern or central Bahamas
- Formation chance: 48 hours: Low (near 0%); 5 days: Medium (50%)



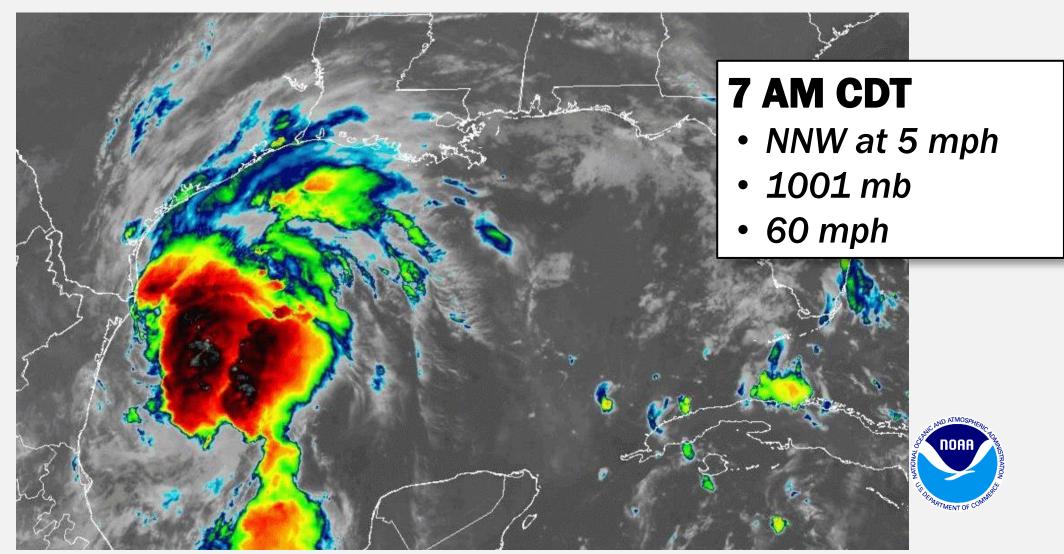
East Pacific Overview TROPICAL OUTLOOK



Atlantic Overview TROPICAL OUTLOOK



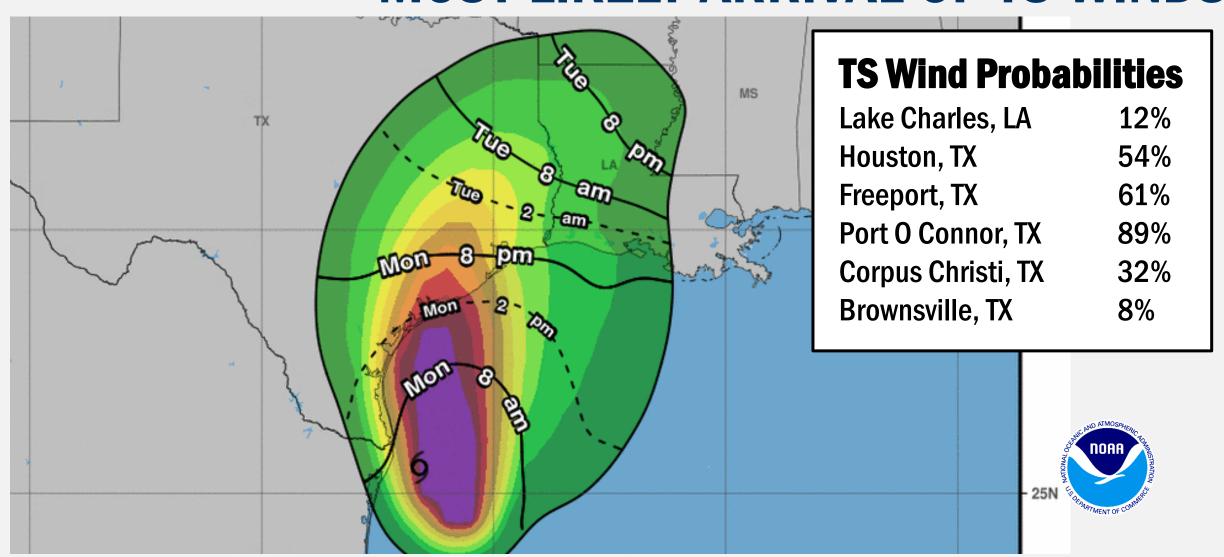
Tropical Storm Nicholas SATELLITE LOOP



Tropical Storm Nicholas FORECAST TRACK



Tropical Storm Nicholas Most Likely Arrival of TS WINDS

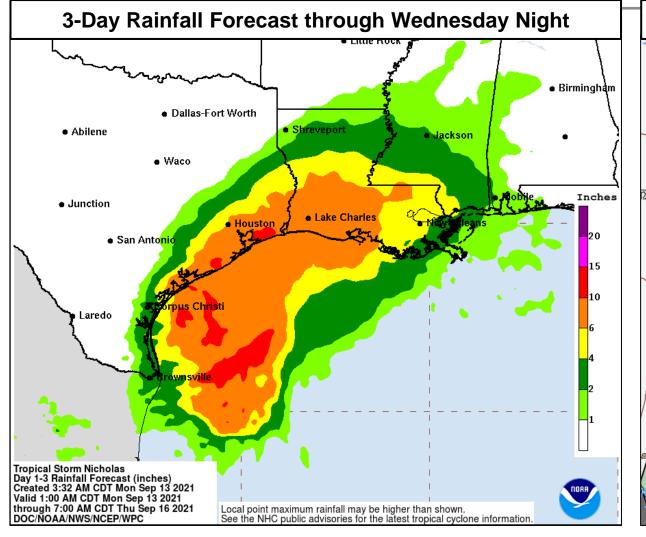


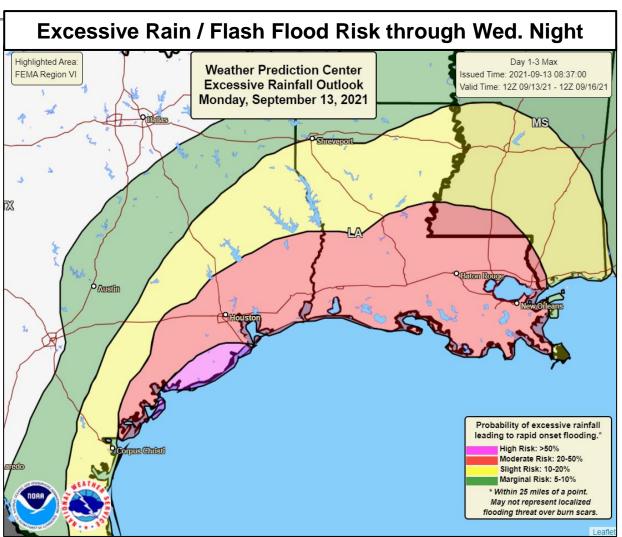
Tropical Storm Nicholas PEAK STORM SURGE FORECAST



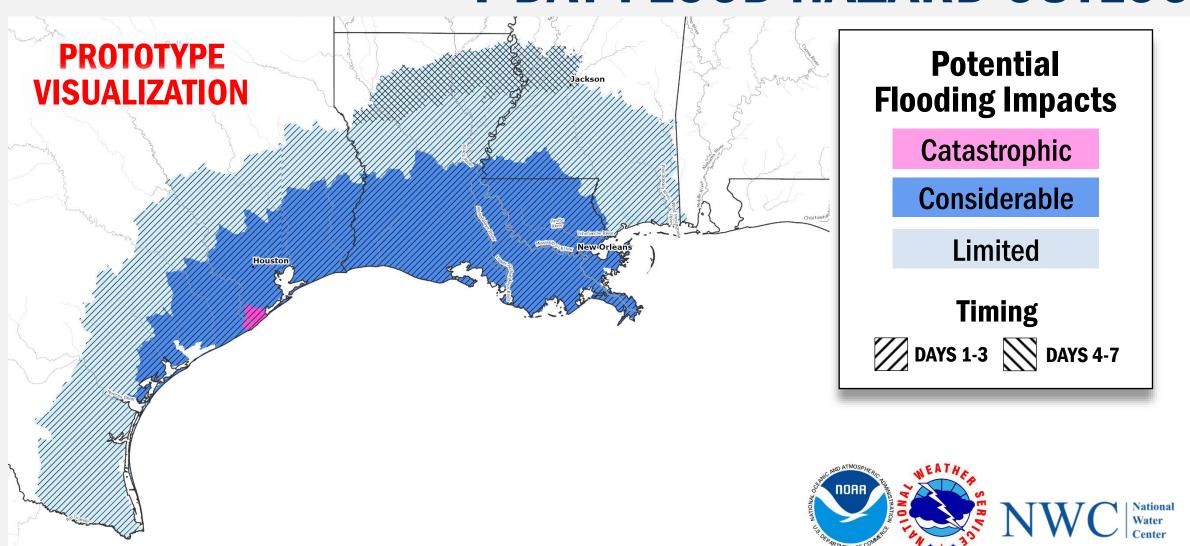
NWS Weather Prediction Center

Updated 6:00 am EDT, Monday, September 13, 2021





Tropical Storm Nicholas 7-DAY FLOOD HAZARD OUTLOOK



Tropical Storm Nicholas

Tropical Storm Nicholas (Advisory #5A as of 8:00 a.m. ET)

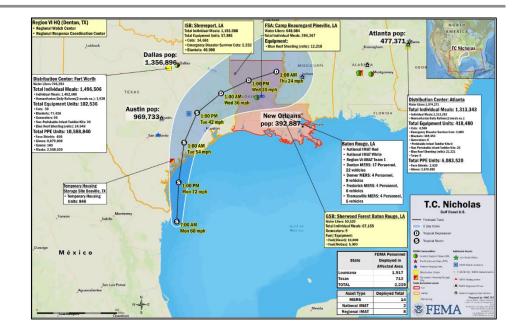
- 40 miles SE of mouth of the Rio Grande
- Maximum sustained winds 60 mph
- Moving NNW at 5 mph
- On the forecast track, the center will pass near or just offshore the coasts of northeastern Mexico and south Texas this morning, and move onshore along the coast of south or central Texas late this afternoon or evening
- Nicholas could reach the northwest Gulf coast as a hurricane
- Tropical-storm-force winds extend 115 miles

Watches and Warnings:

- Hurricane Watch for Port Aransas to Freeport, TX
- Tropical Storm Warning for mouth of the Rio Grande to High Island, TX; Barra el Mezquital to the U.S./Mexico border
- Tropical Storm Watch for east of High Island, TX to Sabine Pass
- Storm Surge Warning for Port Aransas to San Luis Pass, TX; Aransas Bay, San Antonio Bay, and Matagorda Bay
- Storm Surge Watch for mouth of the Rio Grande to Port Aransas, TX; San Luis Pass, TX to Rutherford Beach, LA including Galveston Bay; Baffin Bay and Corpus Christi Bay

Hazards Affecting Land:

- Storm total rainfall of 8-16 inches with isolated maximum of 20 inches across portions of the middle and upper TX coastal areas through the middle of the week
- Rainfall of 5-10 inches expected for the rest of coastal TX into southwest LA



Response:

- TX EOC at Partial Activation
- LA EOC at Full Activation; Governor declared a State of Emergency
- Region VI RRCC at Level III, RWC is monitoring; IMAT-2 deployed to Austin, TX
- Region IV RWC is monitoring
- Region VII IMAT and National IMATs Red and White deployed to LA



Tropical Cyclone Ida – FINAL



Lifeline Impacts: (Tropical Cyclone Ida SLB as of 6:00 p.m. ET, Sep 12)

Food, Water, Shelter:

- LA: 86 (-5) Boil Water Advisories in effect impacting 318k (-8k) people; 19 (+1) water system outages affecting 20k people
- LA: 11 (-4) shelters open with 1,006 (-149) occupants (ARC Midnight Shelter Count as of 7:00 a.m. ET)
- USACE temporary roofing mission Rights of Entry: 51,380 (+1,180) registered, 3,022 (+675) assessed, 276 (+168) blue roofs installed

Health and Medical:

LA: 15 hospitals fully evacuated; 11 (-1) hospitals on generator power; 10 nursing homes fully evacuated; 11 (-1) nursing homes on generators; 23 (-11) assisted living facilities fully evacuated, 8 on generators

Energy:

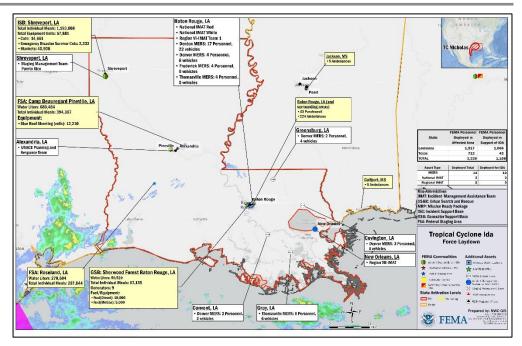
LA: 149k (-20k) (7%) customers without power (DOE Eagle-I as of 6:30 a.m. ET)

State / Local Response:

LA EOC at Full Activation (TC Ida and COVID)

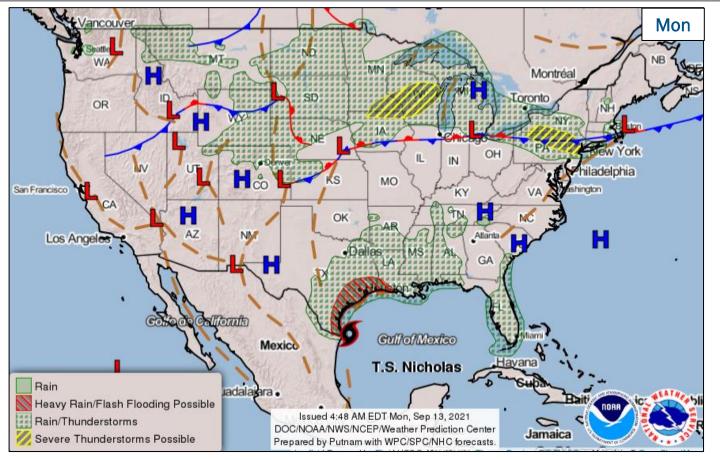
FEMA RVI Response:

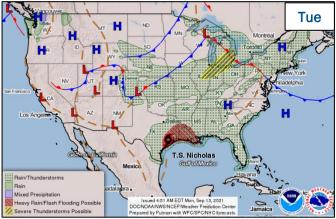
- RRCC at Level III, day shift only
- IMAT-1 deployed to Baton Rouge, LA
- IMAT-2 deployed to Austin, TX
- Region VII and National IMATs Red and White deployed to LA

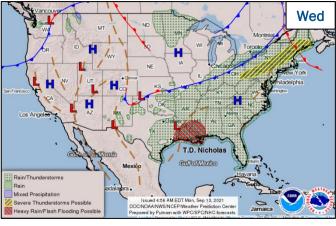




National Weather Forecast








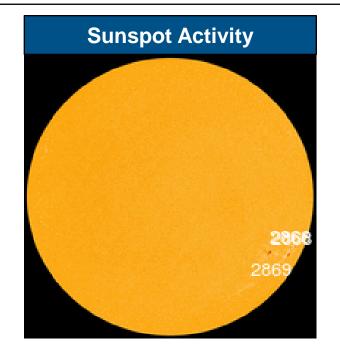


Space Weather Outlook

	Space Weather Activity	Geomagnetic Storms	Solar Radiation	Radio Blackouts	
Past 24 Hours	None	None	None	None	
Next 24 Hours	None	None	None	None	

For further information on NOAA Space Weather Scales refer to: http://www.swpc.noaa.gov/noaa-scales-explanation
For further information on Sunspot Activity refer to: https://www.swpc.noaa.gov/phenomena/sunspotssolar-cycle

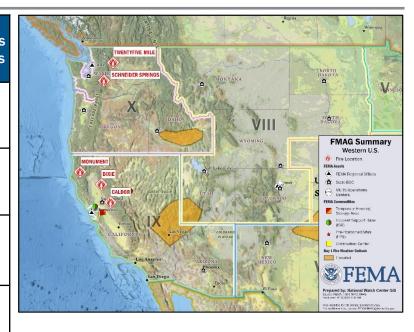






Wildfire Summary

Fire Name (County, ST)	EN440 #	Acres	Percent	Evacuations	Structur	Fatalities		
	FMAG #	Burned	Contained		Threatened	Damaged	Destroyed	/ Injuries
Dixie	5400-FM-CA	960,335 (+122)	67% (+2)	M: 426	H: 1,440 (-825)	H: 56	H: 744	1/10
(Plumas, CA) -	340011000			V: 0	0: 31	0: 39	0: 585	
Monument	Monument (Trinity, CA) 5412-FM-CA	210,617 (+1,330)	43%	M: 8,050 (-100)	H: 5,780	H: 3	H: 20	0/9
(Trinity, CA)				V: 0	0: 4,800	0: 0	0: 30	
Caldor	E 442 EM CA	219,267 (+503)	65%	M: 3,258 (-4,013)	H: 16,025 (-7,666)	H: 53	H: 782	0 / 15 (+1)
(El Dorado, CA)	5413-FM-CA			V: 0	0: 585 (-371)	0: 28	0: 221	
Twenty-five Mile	Milo	21,186		M: 0	H: 688	H: 0	H: 2	
(Chelan, WA) - FINAL	(+56)	50% (+9)	V: 0	0: 84	0: 0	0: 12	0/19	
Schneider Springs	5415-FM-WA	102,047 (+414)	17%	M: 240	H: 1,658*	H: 0	H: 0	0/9
(Yakima, WA)	J-TJ-I W-WA			V: O	0: 0	0: 0	0: 0	0/3



(Evacuations: M = Mandatory / V = Voluntary; Structures: H = Homes and Mixed Commercial/Residential / O = Non-residential Commercial/Other Minor Structures)



^{*}Structures are a mix of residential, commercial, and other minor structures*

Caldor Fire - California

CA: OF CASE OF

<u>Situation</u>: Fire remained active with the warm and dry conditions. Active fire behavior with isolated torching was observed in the interior islands and pockets of timber. Scattered heat is still detected near control lines, posing a threat. Smokes are still popping up well interior leading to service calls. Warm and dry conditions will continue through mid-week. (ICS 209 as of 8:45 p.m. ET, Sep 12)

Impacts:

Safety and Security:

- Evacuation orders continue to be downgraded or lifted (Caldor Fire SLB as of 11:00 p.m. ET) Food, Water, Shelter:
- 12 congregate shelters with 62 (-9) occupants; 2 (-1) non-congregate shelters with 4 (-2) occupants across CA and NV (ARC Midnight Shelter Count as of 7:00 a.m. ET)

Energy:

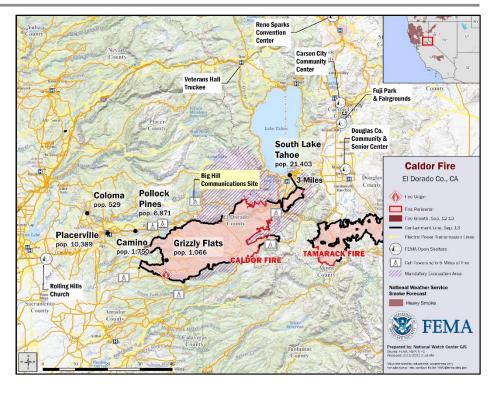
1,193 (+12)(1.%) customers without power in El Dorado County (DOE Eagle-I as of 6:30 a.m. ET)

State / Local Response:

- CA & NV EOCs at Full Activation (Wildfires and COVID-19); Governors issued States of Emergency
- Governor requested Major Disaster Declaration on Sep 10 for Caldor Fire

FEMA / Federal Response:

- Region IX RWC monitoring; IMAT-1 & IMAT-2 deployed to CA; LNOs deployed to CA and NV
- Region X IMAT deployed to NV
- FEMA Logistics Staging Management Team (SMT) deployed to Travis AFB, CA
- Incident Support Team (IST) deployed to Naval Air Station Fallon, NV
- NWC monitoring; NRCC at Level III, 24/7 (COVID-19)
- FEMA-4610-DR-CA approved for CA Wildfires; FEMA-3571-EM-CA approved for Caldor Fire; FEMA-4619-DR-CA approved for Caldor Fire





Joint Preliminary Damage Assessments

Dogion	Region State / Location	Incident	IA Number of Co		Counties	Start - End	
Region		modent	PA	Requested Complete			
	NH	Severe Storms and Flooding	IA	0	0	N/A	
1 .	INFI	Jul 29-30	PA	2	0	TBD – TBD	
'	MA	Severe Storms and Flooding	IA	0	0	N/A	
		Jul 16-21	PA	5	0	8/10 - TBD	
	DE	Tropical Depression Ida	IA	1	1	9/9 - 9/9	
		Sep 1 and continuing	PA	1	0	TBD	
"	III MD	Tropical Depression Ida Sep 1	IA	2	0	9/13 - TBD	
			PA	2	0	TBD	
1\(\triangle \)	IV MS	MS Tropical Cyclone Ida Aug 29	IA	8	4	9/9 – TBD	
IV			PA	0	0	N/A	
\/III	VIII MT	MT Richard Spring Wildfire Aug 10 and continuing		0	0	N/A	
VIII				3	0	9/7- TBD	



Declaration Approved – Pennsylvania

Declaration Type: Major Disaster Declaration FEMA-4618-DR-PA

Requested: Sep 8 Approved: Sep 10

Incident: Remnants of Tropical Storm Ida Incident Period: Aug 31 – Sep 5, 2021

Provides:

IA: 6 counties

PA: Under review

Hazard Mitigation: Entire commonwealth

FCO: E. Craig Levy, Sr.







Declaration Approved - California

Declaration Type: Major Disaster Declaration FEMA-4619-DR-CA

Requested: Sep 10 Approved: Sep 12

Incident: Caldor Fire

Incident Period: Aug 14, 2021 and continuing

Provides:

PA: 1 county

Hazard Mitigation: Statewide

FCO: Andrew Grant



PA



Declaration Requests in Process – 2

State / Tribe / Territory - Incident Description	Туре	IA	PA	НМ	Requested	
Fort Peck Assiniboine & Sioux Tribes – Severe Storm, Straight-line Winds, and Flooding	DR	Χ		Х	Aug 3	
AZ – Severe Storms and Flooding	DR		Χ	Х	Sep 2	
CA - Caldor Fire - APPROVED	DR	X	X	Х	Sep 10	

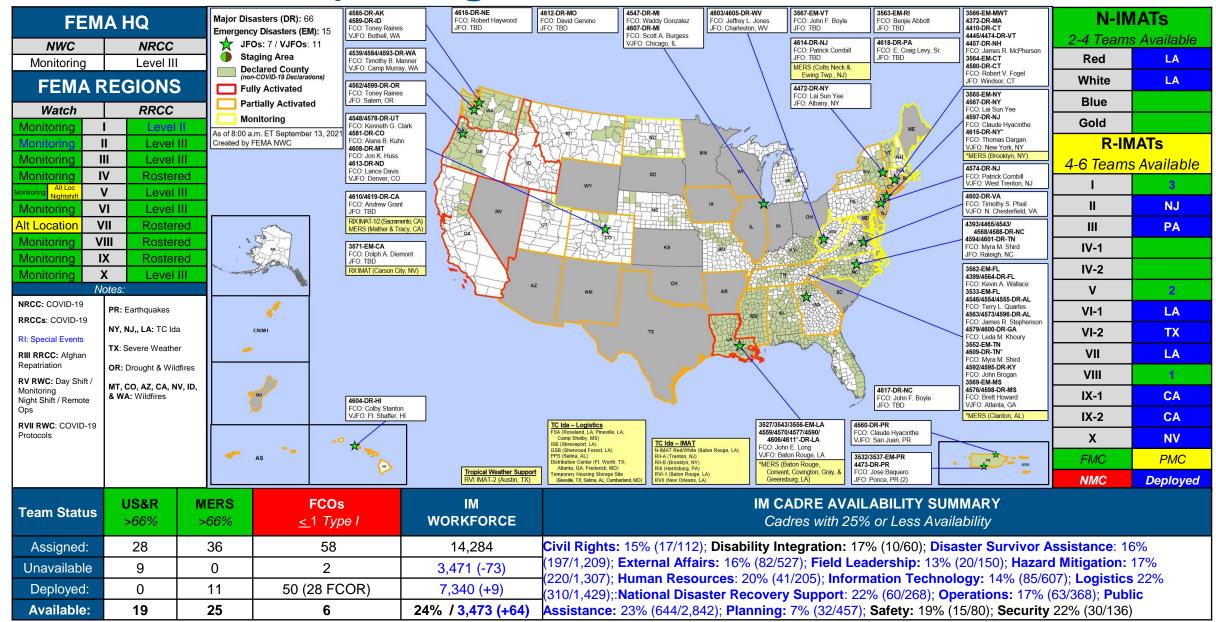


Declaration Amendments

Declaration	Number	Issued	Action
FEMA-4614-DR-NJ	1	Sep 10	Adds 4 counties for Individual and Public Assistance
FEMA-4615-DR-NY	1	Sep 10	Adds 1 county for Individual and Public Assistance
FEMA-4614-DR-NJ	2	Sep 11	Adds 1 county for Individual and Public Assistance
FEMA-4615-DR-NY	2	Sep 12	Adds 1 county for Individual and Public Assistance Adds 1 county for Public Assistance



FEMA Common Operating Picture





Helping people before, during, and after disasters.



Scan to subscribe to this briefing.