FEMA National Watch Center Daily Operations Briefing Tuesday, September 29, 2021

Tuesday, September 28, 2021 8:30 a.m. ET



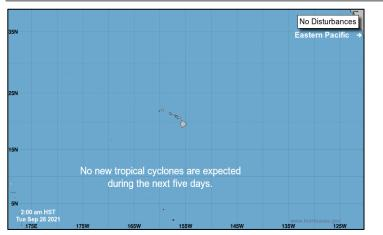
National Current Ops / Monitoring

 New Significant Incidents / Ongoing Ops Hurricane Sam 	 Hazard Monitoring Critical Fire Weather - Northern Plains Severe Thunderstorms - Mid-Atlantic Tropical Activity: Atlantic: Hurricane Sam (CAT 4) Disturbance 1: High (80%) Disturbance 2: High (90%) Disturbance 3: Medium (50%) Eastern Pacific: Disturbance 1: Medium (40%)
 Disaster Declaration Activity Request: Major Disaster Declaration – Maryland 2 Amendments Issued 	 Event Monitoring None



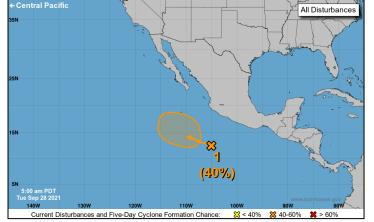
Tropical Outlook – Five Day

Central Pacific



 No new tropical cyclones are expected during the next five days

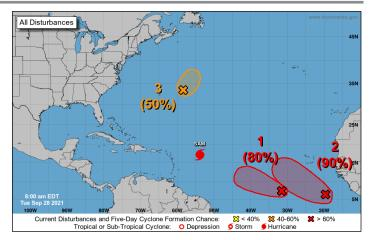
Eastern Pacific



Disturbance 1 (as of 8:00 a.m. ET)

- Located a few hundred miles SSW of Manzanillo, Mexico
- Tropical depression could form by the weekend
- Formation chance through 48 hours: Low (near 0%); 5 days: Med (40%)

Atlantic



Hurricane Sam (CAT 4) (Advisory 23 as of 5:00 a.m. ET)

See following graphic

Disturbance 1 (as of 8:00 a.m. ET)

- Located several hundred miles SW of the Cabo Verde Islands
- Tropical depression likely to form during next couple of days
- Formation chance: 48 hours: High (70%); 5 days: High (80%)

Disturbance 2 (as of 8:00 a.m. ET)

- Located over far eastern tropical Atlantic
- Tropical depression likely to form in a day or two
- Formation chance: 48 hours: High (80%); 5 days: High (90%)

Disturbance 3 (as of 8:00 a.m. ET)

- Located about 350 miles east-northeast of Bermuda
- Could become a short-lived tropical depression
- Formation chance: 48 hours: Med (50%); 5 days: Med (50%)

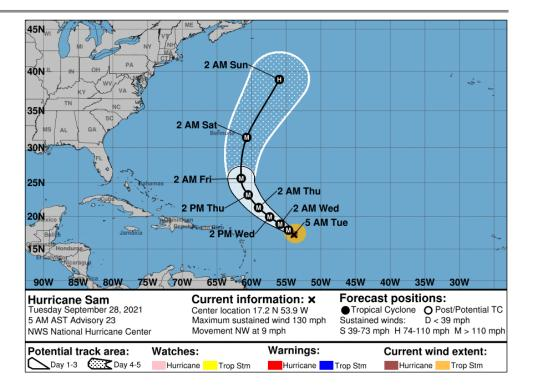
National Watch Center



Hurricane Sam – Atlantic

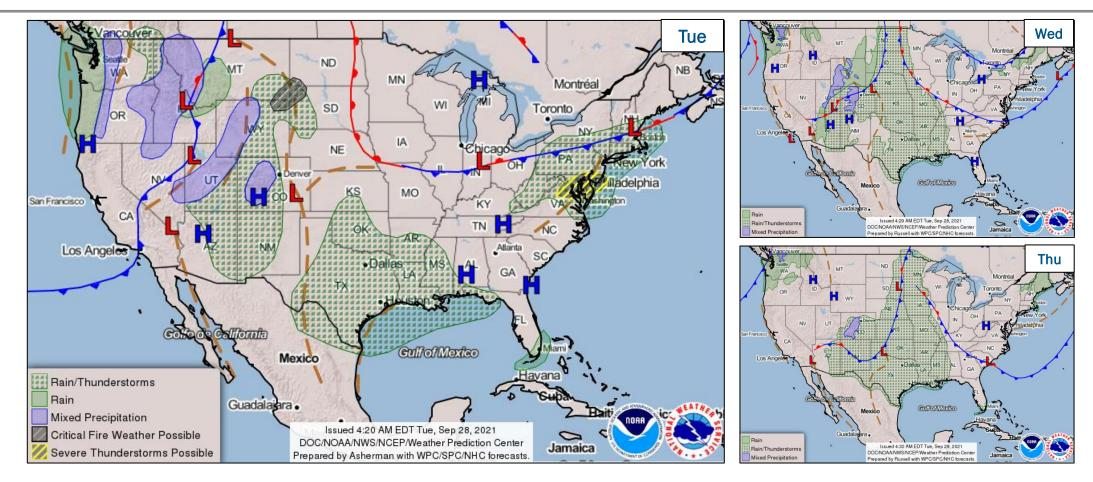
Situation: (Advisory 23 as of 5:00 a.m. ET)

- 810 miles E of the northern Leeward Islands
- Moving NW at 9 mph
- Maximum sustained winds 130 mph
- Hurricane-force winds extend outward 40 miles
- Tropical-storm-force winds extend outward up to 125 miles
- Sam is forecast to pass well northeast of the northern Leeward Islands on Wednesday and Thursday



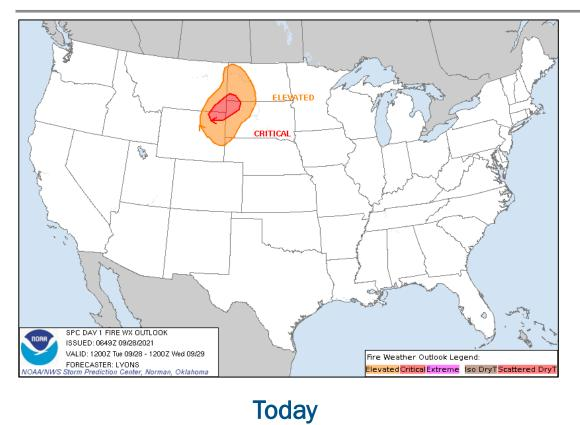


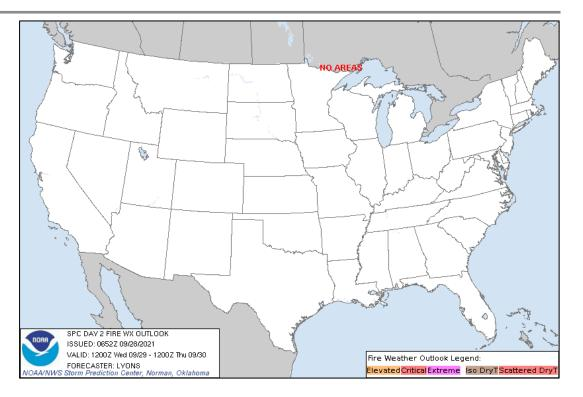
National Weather Forecast





Fire Weather Outlook





Tomorrow



Joint Preliminary Damage Assessments

Region	State / Location	Incident	IA	Number of (Start End	
			PA	Requested	Complete	Start – End
MA	N4.0	Severe Storms and Flooding	IA	0	0	N/A
	Jul 16-21	PA	5	0	8/10 - TBD	
і СТ	OT	Tropical Cyclone Ida	IA	4	0	9/27 – TBD
	CI	Sep 1	PA	4	0	9/27 – TBD
RI		Tropical Cyclone Henri Aug 20-24	IA	0	0	N/A
	RI		PA	2	0	9/23 - TBD
III DE MD	Tropical Cyclone Ida	IA	1	1	9/9 - 9/9	
	Sep 1	PA	1	0	TBD	
	MD	Tropical Cyclone Ida	IA	2	2	9/13 - 9/13
	MD	Sep 1	PA	2	0	TBD
IV	MS	Tropical Cyclone Ida	IA	8	8	9/9 - 9/12
	IVIO	Aug 29	PA	21 & MBCI*	6	9/20 - TBD

*MBCI – Mississippi Band of Choctaw Indians



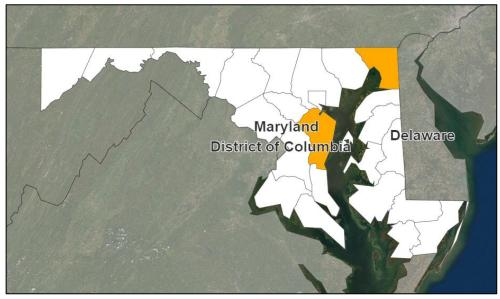
Declaration Request – Maryland

Declaration Type: Major Disaster Declaration **Requested:** Sep 27

Incident: Remnants of Hurricane Ida Incident Period: Aug 31 – Sep 4

Requested:

- IA: 2 counties
- Hazard Mitigation: Statewide







Declaration Requests in Process – 9

State / Tribe / Territory – Incident Description	Туре	IA	PA	НМ	Requested
KY – Severe Storm and Flooding (Appeal)	DR	Х		X	Sep 9
NH – Severe Storms and Flooding	DR		X	X	Sep 11
VT – Severe Storms and Flooding	DR		X	X	Sep 13
MT – Richard Spring Fire	DR		X	X	Sep 17
DE – Remnants of Hurricane Ida	DR	X	X	X	Sep 17
NY – Remnants of Tropical Storm Fred	DR	X	X	X	Sep 17
NH – Severe Storms and Flooding	DR		X	X	Sep 20
TX – Ongoing Border Crisis	EM		X		Sep 20
MD – Remnants of Hurricane Ida	DR	X		X	Sep 27

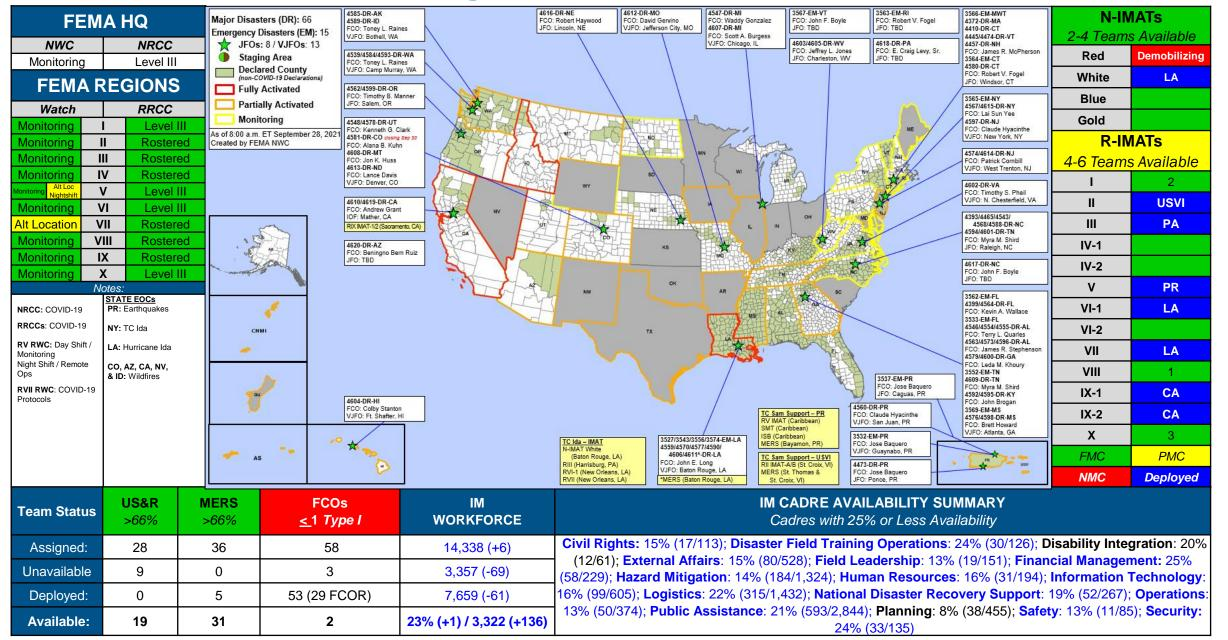


Declaration Amendments

Declaration	Number	Issued	Action
FEMA-3563-EM-RI	2	Sep 27	Appoints Robert V. Fogel as the Federal Coordinating Officer for this disaster
FEMA-4613-DR-ND	1	Sep 27	Adds one county for Public Assistance



FEMA Common Operating Picture





Helping people before, during, and after disasters.



Scan to subscribe to this briefing.