FEMA National Watch Center Daily Operations Briefing Tuesday, January 17, 2023

8:30 a.m. ET



National Current Ops / Monitoring

| New Significant Incidents / Ongoing Ops Heavy rain and flooding – California Severe weather recovery – Southeast | Hazard Monitoring Heavy snow - Central Great Basin, Southwest, Central Rockies, and Central Plains Freezing rain - Central Plains, Great Lakes to Northeast |
|---|---|
| Disaster Declaration Activity Major Disaster Declaration approved – CA Major Disaster Declaration approved – AL Major Disaster Declaration approved – GA Four Amendments issued | Event Monitoring No significant events |



Heavy Rain and Flooding – California

<u>Situation:</u> Widespread rain and mountain snow continued overnight. Most river gauges have crested and are below flood stage. One last fast-moving storm will bring some additional rain and mountain snow across northern and central California Jan 18-19. Travel impacts will likely return for the mountains with a quick accumulation of additional snow.

Lifeline Impacts: (DR-4683-CA and EM-3591-CA SLB as of 10:00 p.m. ET, Jan 16) Safety and Security:

Evacuations for 4,295 (+295) people continue across 10 counties

Food, Water, Shelter: 25 (-1) shelters open with 777 (-113) occupants

Health and Medical:

- 20 confirmed storm-related fatalities
- 2 health care facilities evacuated (San Mateo and Stanislaus counties)

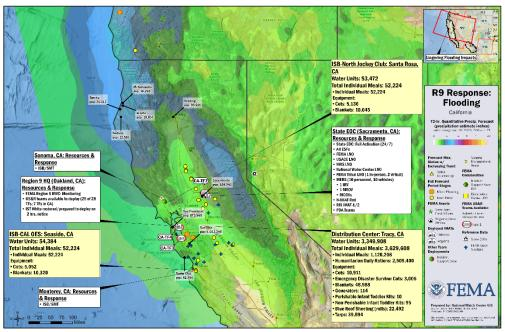
Energy: (DOE Eagle-I, as of 6:15 a.m. ET)

15k (-15k) (0.1%) customers without power statewide; county most affected: El Dorado: 7k (10%)

Transportation: 39 (-8) roads closed statewide

State / Local Response:

- CA EOC: Full Activation; Governor Declared a State of Emergency; 31 (-5) County/City EOCs activated; Tuolumne Band of Mi-Wuk Indians declared a State of Emergency
- 156 CA National Guard personnel deployed to Sacramento and Santa Clara counties



FEMA / Federal Response:

- Major Disaster Declaration FEMA-4683-DR-CA approved Jan 14
- Region IX IMAT 1 & 2 and National IMAT RED deployed to CA EOC
- 5 FEMA/SBA/State teams conducting Joint PDAs in Sacramento, Sutter, and Yolo counties; 2 PDA teams deployed to Ventura County to conduct Joint IA PDAs
- ISB and SMT teams deployed to Monterey and Sonoma counties
- US&R: Team White rostered and prepared to deploy on 2-hour notice
- 3 FEMA Tribal LNOs, 1 USACE LNO, and 1 NWS LNO deployed to CA EOC
- 10 Bothell MERS personnel, 1 IRV, 1 MEOV deployed to CA EOC; 5 MCOVs at DC Tracy, 2 MCOVs at Mather, CA; 3 additional MCOVs preparing to deploy to CA
- National Watch Center and Region IX RWC continue to monitor



Severe Weather – Southeast

<u>Situation</u>: Severe thunderstorms moved through the Southeast on Jan 12; long-track tornadoes caused significant damage across portions of Alabama and Georgia. Recovery operations continue.

Lifeline Impacts: (FEMA Region IV Status Update 4:21 p.m. ET, Jan 16) Safety and Security:

- AL: 144 structures destroyed; 116 structures with major damage; 104 with minor damage
- GA: Damage assessments ongoing; VOADs providing support in local jurisdictions

Food, Water, Shelter: (ARC Midnight Shelter Count as of 6:47 a.m. ET)

• Shelters – AL: 1 open with 15 (-11) occupants; GA: 4 (+1) open with 84 (+2) occupants

Health and Medical:

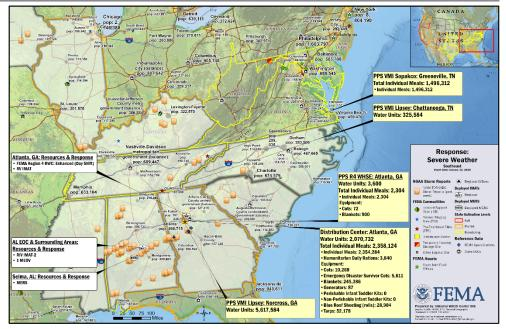
AL: 7 confirmed storm-related fatalities; GA: 3 confirmed storm-related fatalities

Energy: (DOE Eagle-I, as of 6:15 a.m. ET)

- Minimal power outages throughout the impacted area
- Power has been restored to customers that can receive power

State / Local Response:

- AL EOC: Monitoring; Governor declared a State of Emergency for 6 counties
 - AL National Guard personnel on standby
- GA EOC: Partial Activation; Governor declared a State of Emergency

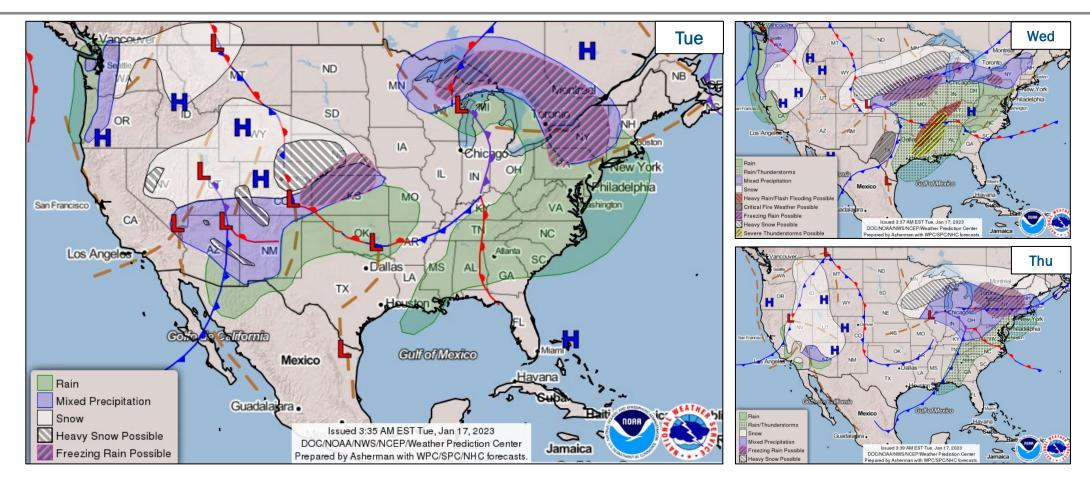


FEMA / Federal Response:

- Region IV RWC at Enhanced Watch (day shift)
- Region IV IMAT-2 deployed to AL EOC; Region V IMAT deployed to Region IV RRCC
- 1 MEOV deployed to AL
- CAP flights completed Jan 14 for AL; analysis is ongoing; CAP Mission flights for GA were scheduled Jan 16
- Major Disaster Declaration FEMA-4684-DR-AL approved
- Expedited Major Disaster Declaration FEMA-4685-DR-GA approved on Jan 16
- FEMA NWC continues to monitor National Watch Center

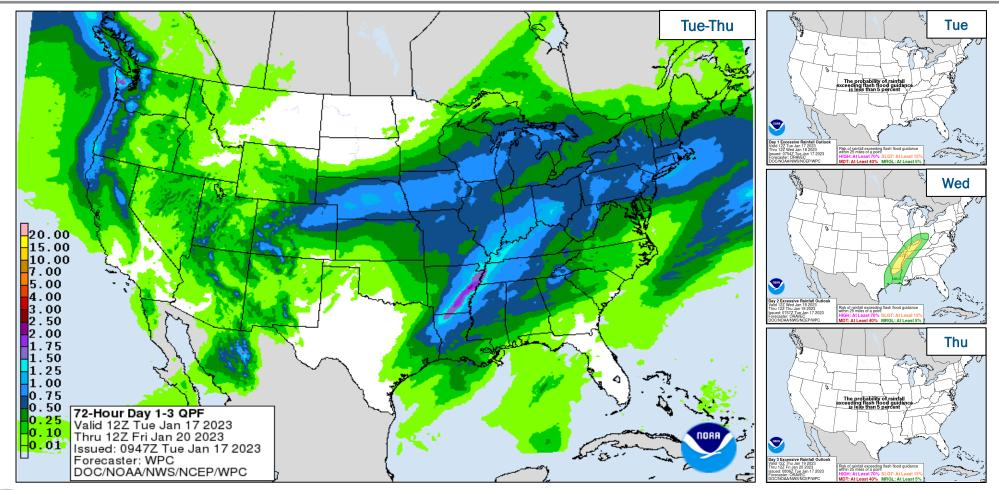


National Weather Forecast



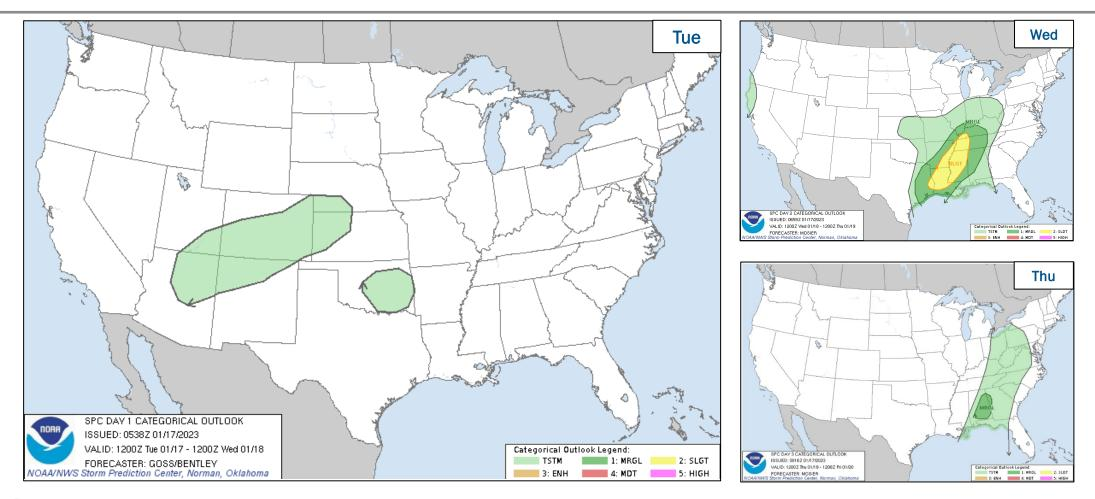


Precipitation & Excessive Rainfall



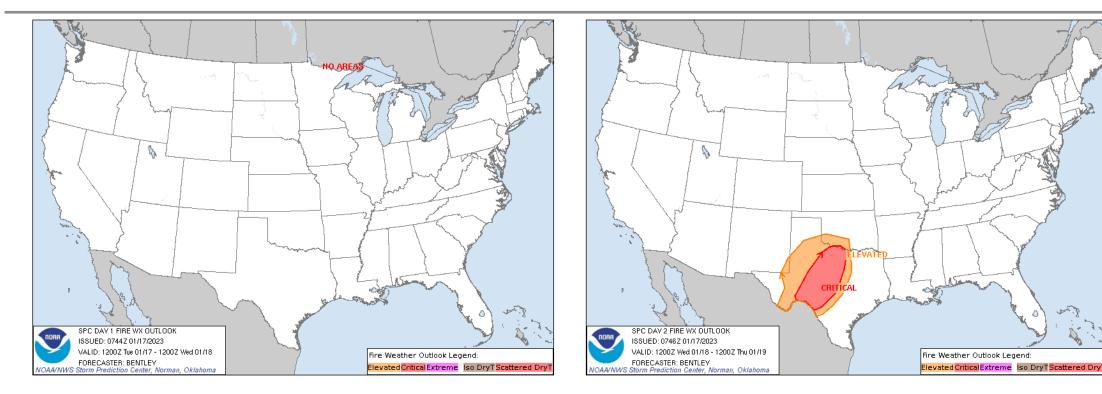


Severe Weather Outlook





Fire Weather Outlook

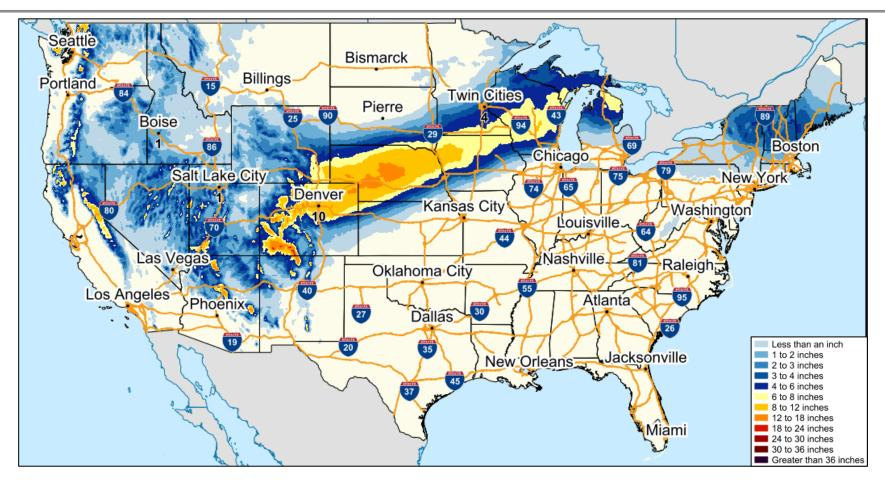


Today

Tomorrow

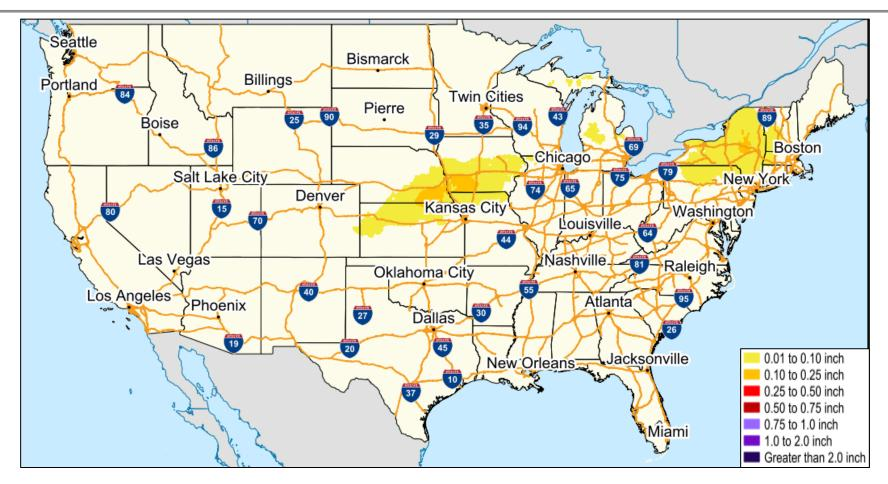


Snowfall Forecast



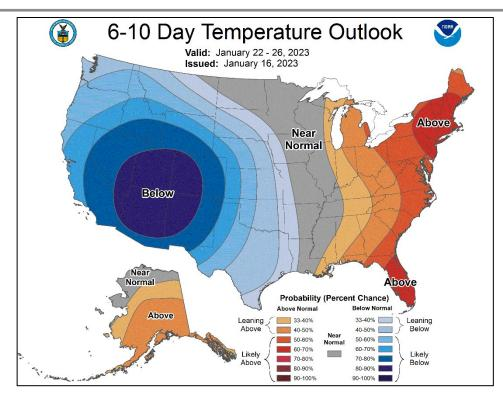


Ice Accumulation Forecast

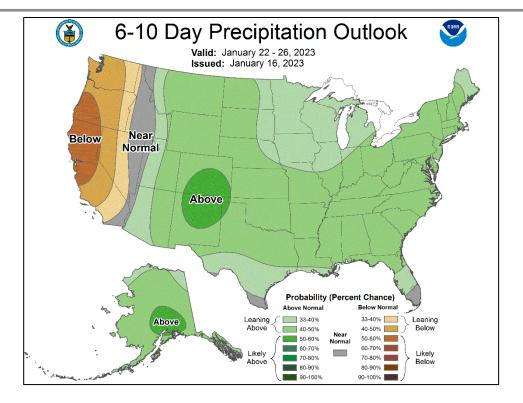




Long Range Outlooks – Jan 22-26



6-10 Day Temperature Probability



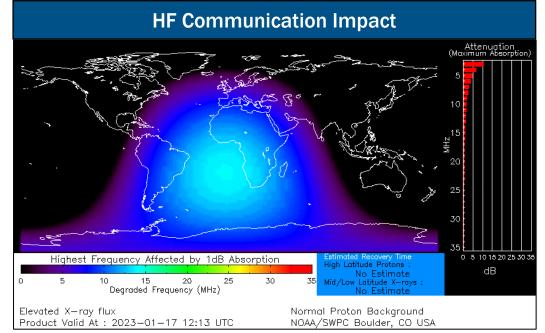
6-10 Day Precipitation Probability

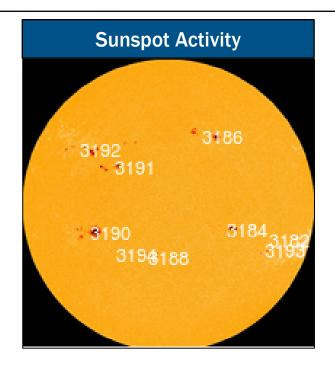


Space Weather Outlook

| | Space Weather Activity | Geomagnetic Storms | Solar Radiation | Radio Blackouts | | |
|---|-------------------------|--------------------|--------------------|--------------------|--|--|
| Past 24 Hours | None | None | None | None | | |
| Next 24 Hours | 4 Hours Minor None None | | R1 | | | |
| For further information on NOAA Space Weather Scales refer to: http://www.swpc.noaa.gov/noaa-scales-explanation | | | | | | |

For further information on Sunspot Activity refer to: <u>https://www.swpc.noaa.gov/phenomena/sunspotssolar-cycle</u>



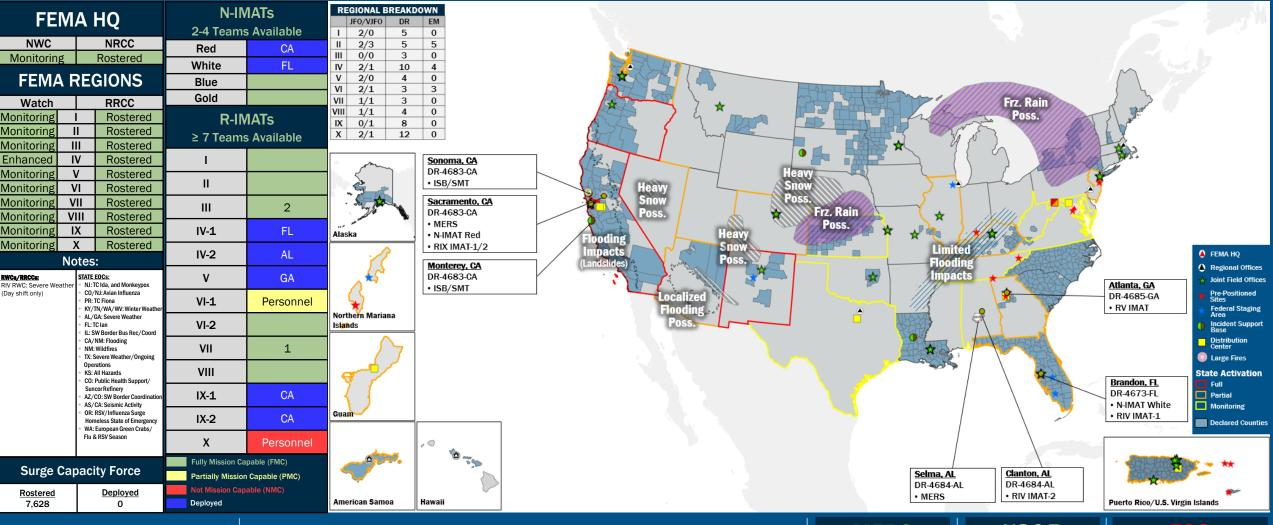






FEMA Common Operating Picture

1495712TuesdayJoint Field
OfficesVirtual Joint
Field Offices57122January 17, 2023DisastersDisastersDeclarations8:30 a.m. ET



IM Workforce

13,308 (+4) Assigned 3,539 (-66) Unavailable 5,595 (+55) Deployed

31% / 4,174 (+15) Available

IM Cadre Availability ≤ 25% Availability

Disability Integration: 16% (10/64); Environmental Planning and Historic Preservation: 21% (178/833); Field Leadership: 24% (35/145); Hazard Mitigation: 19% (236/1,228); Logistics: 25% (351/1,383); Operations: 25% (92/372); Public Assistance: 18% (402/2,195); Planning: 20% (97/478); Safety 7% (5/74)

| MERS | US&R | FCO |
|---------------|---------------|-----------------------|
| ≥ 66% | ≥ 66% | |
| 36 Assigned | 28 Assigned | 50 Assigned |
| 0 Unavailable | 3 Unavailable | 2 Unavailable |
| 2 Deployed | 0 Deployed | 42 (26 FCOR) Deployed |
| 34 Available | 25 Available | 6 Available |

Joint Preliminary Damage Assessments

| Dertien | State / | | IA | IA Number of Counties | | | |
|---------|--|-----------------------|----|-----------------------|------------|-------------|--|
| Region | Location | Incident | PA | Requested | Complete | Start – End | |
| | | Winter Storm | IA | 0 | 0 | N/A | |
| ME | Dec 23-24 | PA | 7 | 0 | 1/9 - TBD | | |
| | | Winter Storm | IA | 0 | 0 | N/A | |
| I NH | Dec 23-25 | PA | 8 | 0 | 1/18 - TBD | | |
| | | Winter Storm | IA | 0 | 0 | N/A | |
| VT | Dec 23 and continuing | PA | 9 | 0 | 1/13 - TBD | | |
| IV | | Severe Winter Weather | IA | 4 | 0 | 1/23 - TBD | |
| IV TN | Dec 22-27 | PA | 0 | 0 | N/A | | |
| | IX Bear River Band IX of the Rohnerville Rancheria | nerville Dec 20 | IA | 0 | 0 | N/A | |
| | | | PA | 1 | 0 | 1/11 - TBD | |



Declaration Amendments

| Declaration | Number | Issued | Action | |
|-----------------|--------|--------|---------------------------------|--|
| FEMA-4521-DR-NE | 9 | Jan 9 | Appoints Andrea Spillars as FCO | |
| FEMA-4504-DR-KS | 9 | Jan 9 | Appoints Andrea Spillars as FCO | |
| FEMA-4490-DR-MO | 9 | Jan 9 | Appoints Andrea Spillars as FCO | |
| FEMA-4483-DR-KS | 9 | Jan 9 | Appoints Andrea Spillars as FCO | |



Declaration Approval – California

Declaration: Major Disaster Declaration FEMA-4683-DR – CA **Date Requested:** Jan 12

Date Approved: Jan 14 Incident: Severe Winter Storms, Flooding, Landslides, and Mudslides Incident Period: Dec 27 and continuing

Provides:

- IA: 3 counties
- PA: 3 counties (debris removal and emergency protective measures [Categories A and B])
- Hazard Mitigation: Statewide

FCO: Andrew F. Grant







Declaration Approved – Georgia

Declaration: Major Disaster Declaration FEMA-4685-DR-GA Date Requested: Jan 16

Date Approved: Jan 16 Incident: Severe Storms, Straight-line Winds, and Tornadoes Incident Period: Jan 12

Provides:

- IA: 7 counties
- PA: 7 counties (debris removal and emergency protective measures [Categories A and B])
- Hazard Mitigation: Statewide

FCO: John F. Boyle







Declaration Approval – Alabama

Declaration: Major Disaster Declaration FEMA-4684-DR – AL Date Requested: Jan 13

Date Approved: Jan 15 Incident: Severe Storms, Straight-line Winds, and Tornadoes Incident Period: Jan 12

Provides:

- IA: 2 counties
- PA: 2 counties (debris removal and emergency protective measures [Categories A and B])
- Hazard Mitigation: Statewide

FCO: Kevin A. Wallace, Jr



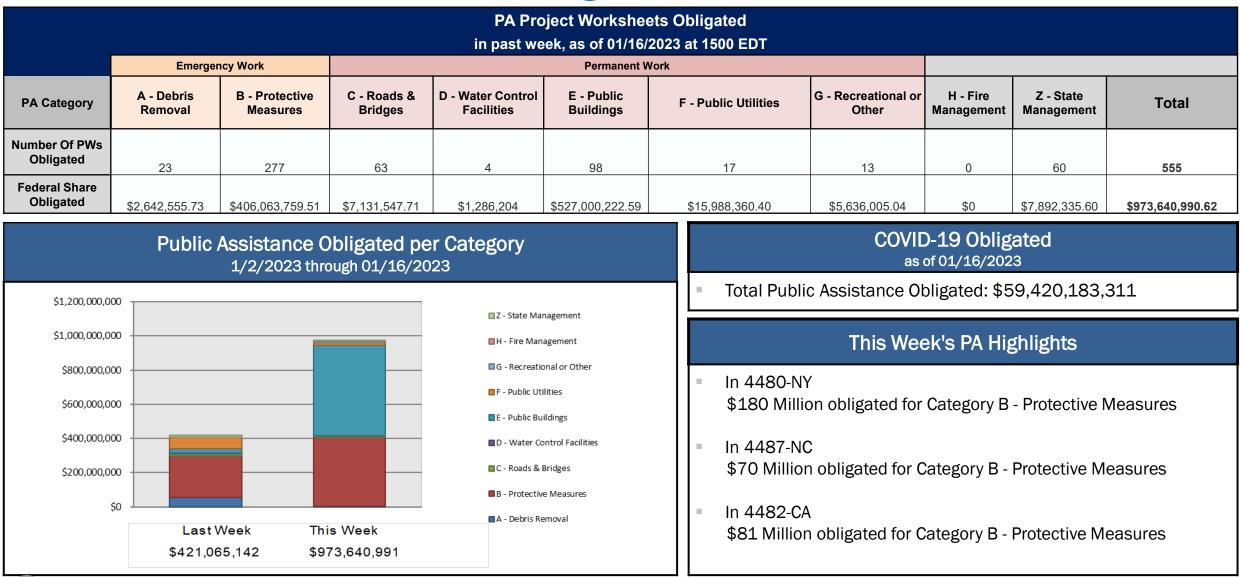


Declaration Requests in Process – 4

| State / Tribe / Territory – Incident Description | Туре | IA | PA | HM | Requested |
|---|------|----|----|----|-----------|
| UT – Severe Storms and Flooding | DR | | Х | Х | Oct 19 |
| CA – Heat Dome and Wildfires | DR | Х | Х | Х | Oct 26 |
| Choctaw Nation of Oklahoma - Tornadoes | DR | | Х | Х | Jan 3 |
| ND – Severe Winter Storms, Snowstorm, and Straight-line Winds | DR | | Х | Х | Jan 10 |
| CA – Severe Winter Storms, Flooding, Landslides, Mudslides, and Debris Flows – APPROVED | DR | Х | Х | Х | Jan 12 |
| AL – Severe Storms, Straight-Line Winds, and Tornadoes – APPROVED | DR | Х | Х | Х | Jan 13 |
| GA – Severe Winter Storms, Straight-line Winds, and Tornadoes – APPROVED | DR | Х | Х | Х | Jan 16 |

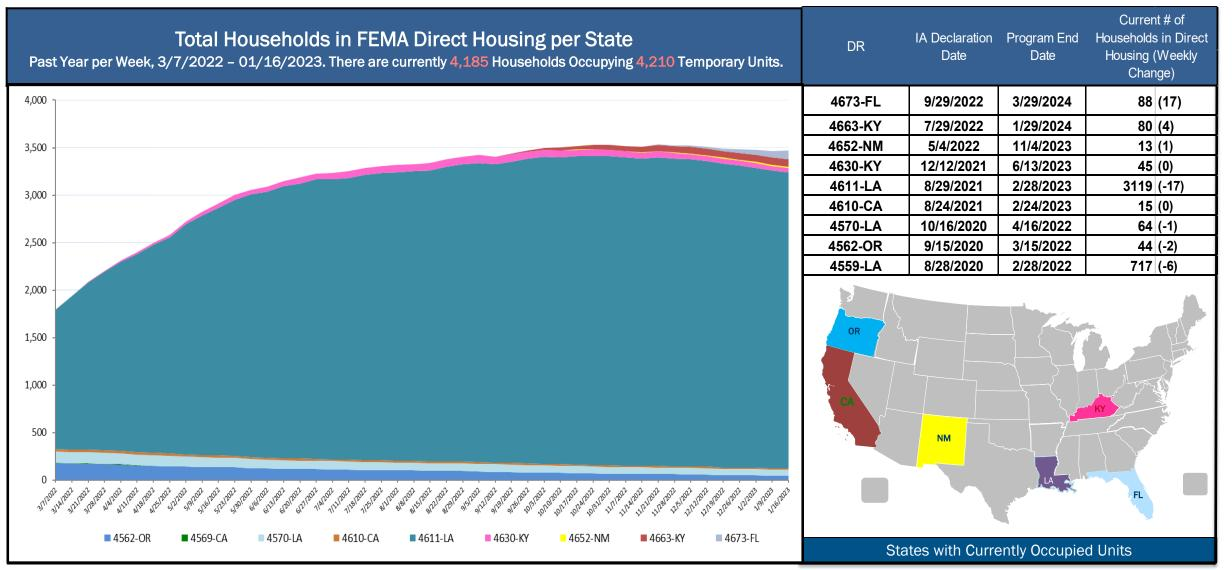


Public Assistance Grant Program





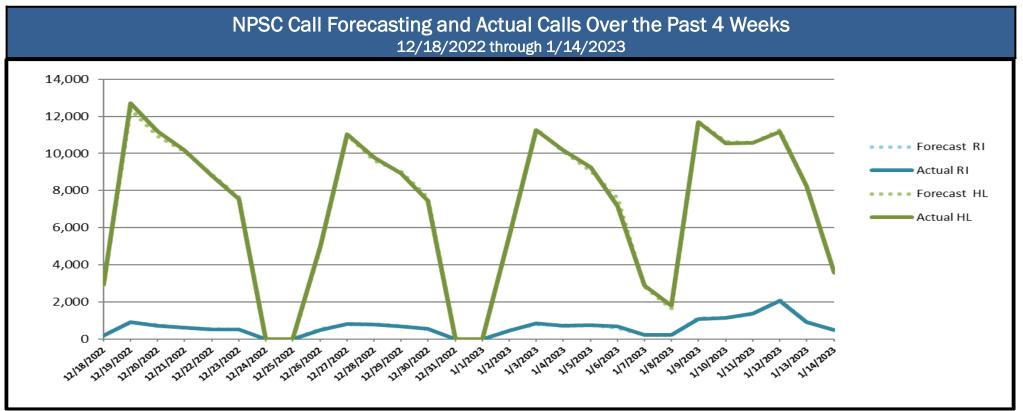
Direct Housing





NPSC Call Activity

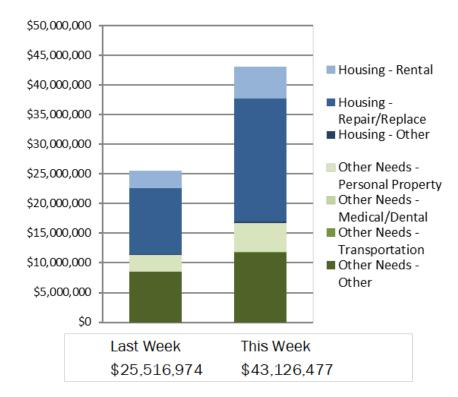
| NPSC Call Activity in the Past Week | | | | |
|-------------------------------------|--------------------|--------------|--|--|
| 1/08/2023 through 1/14/2023 | | | | |
| Call Type | Projected Calls | Actual Calls | | |
| Registration Intake: | 3,572 | 3,610 | | |
| Helpline: | 46,414 | 46,273 | | |
| Combined: | 49,986 | 49,883 | | |





Individual Assistance Activity

IHP Approved per Category in the Past 2 Weeks – 01/02/2023 through 01/16/2023







Helping people before, during, and after disasters.



Scan to subscribe to this briefing.