### **FEMA National Watch Center**

# Daily Operations Briefing

Thursday, January 19, 2023 8:30 a.m. ET



# **National Current Ops / Monitoring**

New Significant Incidents / Ongoing Ops  Flooding Recovery - California	Hazard Monitoring  Severe Weather possible – Great Lakes  Heavy Snow – California to the Northern Intermountain
	<ul> <li>and Middle Mississippi Valley to the Northeast</li> <li>Freezing Rain – Great Lakes to Northeast and Mid-Atlantic</li> </ul>
Disaster Declaration Activity 2 Amendments issued	Event Monitoring  2023 State of the Union – Washington DC – Feb 7



# Flooding Recovery - California

<u>Situation:</u> The potential for new or renewed flooding impacts in the state continues to wane with no significant additional rainfall in the forecast. New or renewed riverine flooding is not anticipated over the next several days and slow recessions will continue in the rivers throughout the state. Currently, there are no major rivers observed above Flood Stage in California.

### <u>Lifeline Impacts:</u> (SLB: DR-4683-CA & EM-3591-CA as of 3:00 p.m. ET, Jan 18) Safety and Security:

Evacuations in effect for 1,434 people across 7 counties

#### Food, Water, Shelter:

20 (+3) shelters open with 621 (+59) occupants

#### Health and Medical:

- 20 confirmed storm-related fatalities
- 0 (-4) counties with impacted health care

#### Energy: (DOE Eagle-I, as of 8:00 a.m. ET)

Minimal power outages (5k) statewide

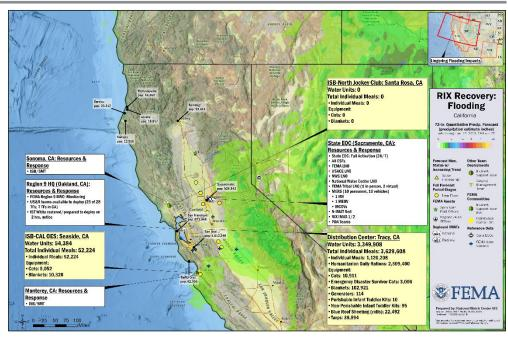
#### **Transportation:**

- 87 roads damaged with total repair estimates of \$132M
- 30 (-4) Roads remain closed statewide

#### State / Local Response:

- CA EOC: Full Activation (Flooding); Governor declared a State of Emergency
- California National Guard (CNG): No longer conducting SAR operations

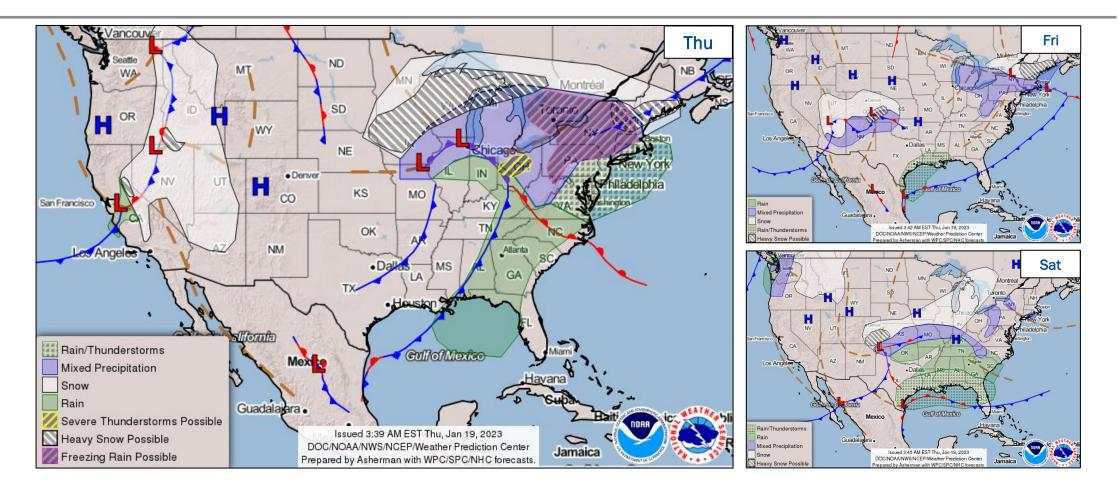




#### **FEMA / Federal Response:**

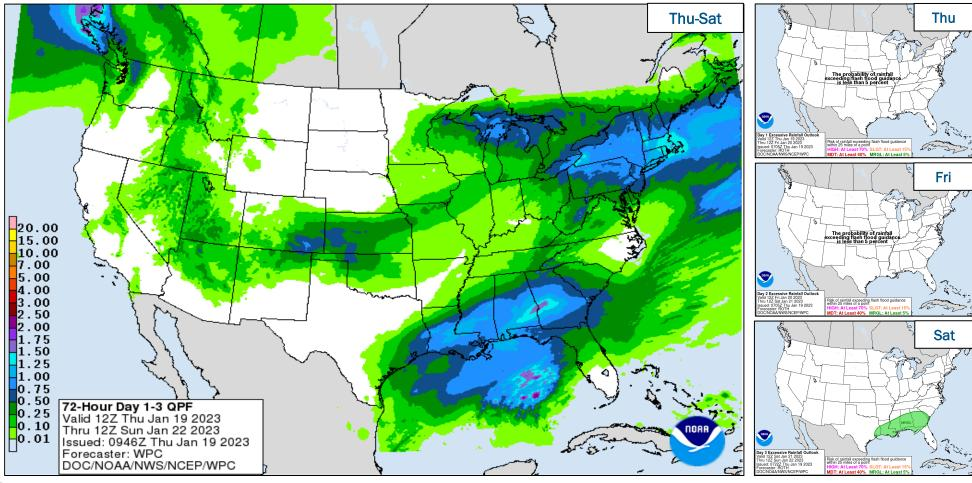
- FEMA-4683-DR-CA approved Jan 14; FEMA-3591-EM-CA approved Jan 9
   Amendment No. 2 to DR-4683-CA issued Jan 18th; adds one county for IA
- FEMA Region IX IMAT-1 & 2 and National IMAT RED deployed to CA EOC
- ISB and SMT teams deployed to Monterey and Sonoma counties
- 3 FEMA Tribal LNOs and 1 USACE LNO deployed to CA EOC
- Bothell MERS personnel, 1 IRV and 1 MEOV deployed to CA EOC; 5 MCOVs are at DC Tracy, 2 MCOVs in Mather, CA; 3 MCOVs preparing to deploy to CA
- National Watch Center and FEMA Region IX RWC continue to monitor

### **National Weather Forecast**



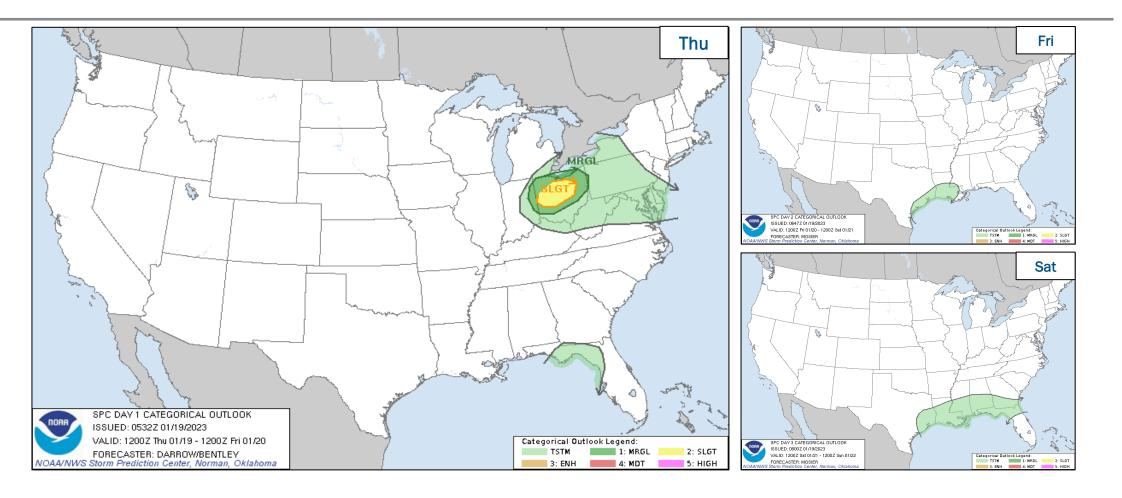


# **Precipitation & Excessive Rainfall**



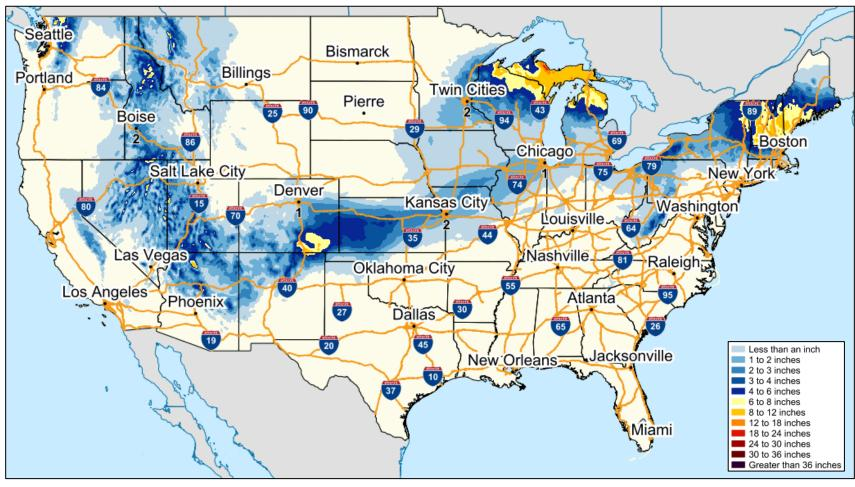


### **Severe Weather Outlook**



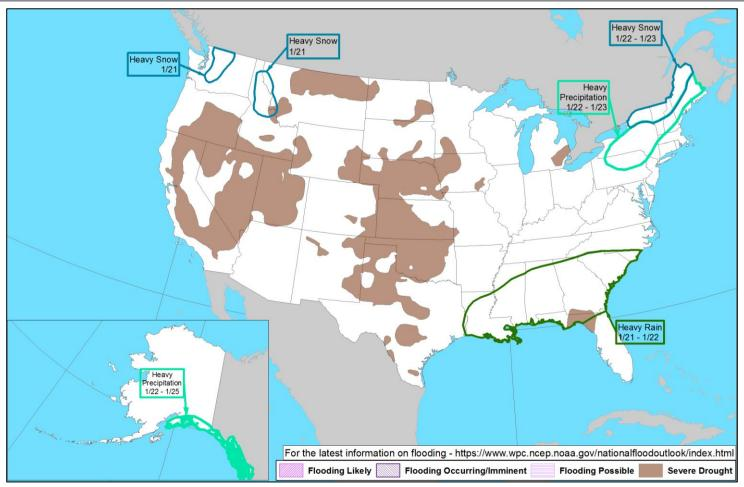


### **Snowfall Forecast**





### Hazards Outlook - Jan 21-25

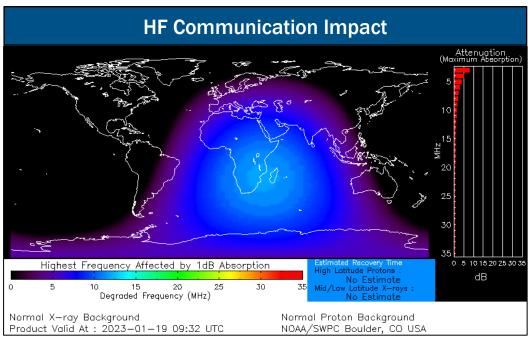





## **Space Weather Outlook**

	Space Weather Activity	Geomagnetic Storms	Solar Radiation	Radio Blackouts
Past 24 Hours	Minor	None	None	R1
Next 24 Hours	None	None	None	None

For further information on NOAA Space Weather Scales refer to: <a href="http://www.swpc.noaa.gov/noaa-scales-explanation">http://www.swpc.noaa.gov/noaa-scales-explanation</a>
For further information on Sunspot Activity refer to: <a href="https://www.swpc.noaa.gov/phenomena/sunspotssolar-cycle">https://www.swpc.noaa.gov/phenomena/sunspotssolar-cycle</a>







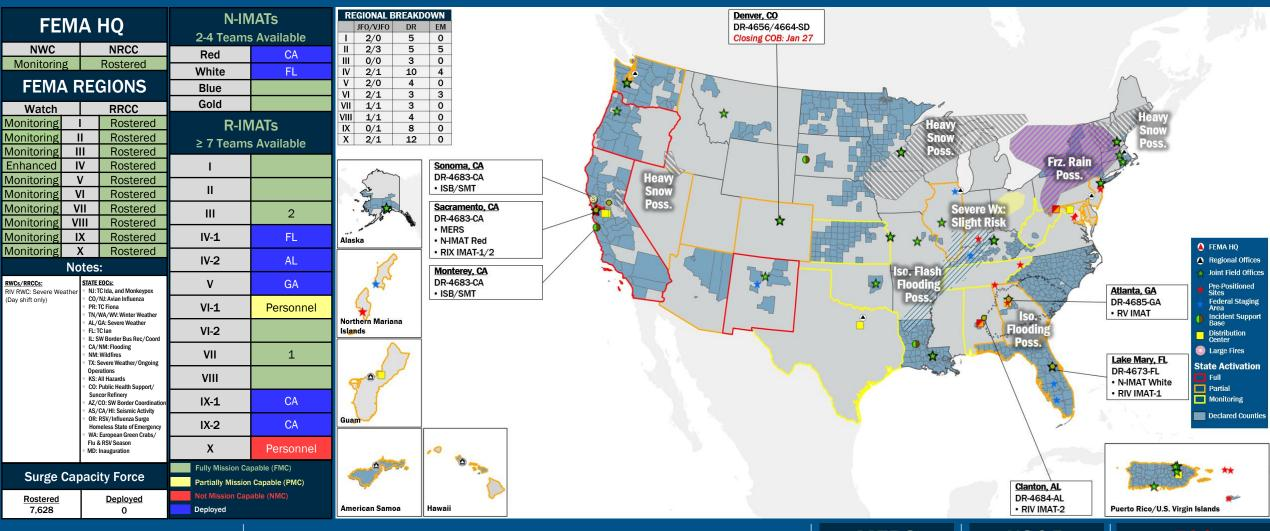
# **FEMA Common Operating Picture**

Joint Field Offices

Virtual Joint Field Offices

Major Disasters

Emergency Declarations Thursday January 19, 2023 8:30 a.m. ET



### **IM Workforce**

13,321 (+8) Assigned 3,835 (-296) Unavailable 5,898 (+303) Deployed

27% / 3,588 (-586) Available

### IM Cadre Availability ≤ 25% Availability

Civil Rights: 13% (16/120); Disability Integration: 13% (8/64);

Environmental Planning and Historic Preservation: 20% (169/834); Field Leadership: 21% (30/145);

Hazard Mitigation: 17% (214/1,233); Human Resource: 25% (40/161);

Individual Assistance: 25% (633/2,521); Logistics: 22% (306/1,387); Operations: 20% (76/371);

Public Assistance: 16% (358/2,197); Planning: 18% (86/479); Safety 0% (0/74)

#### **MERS**

36 Assigned 0 Unavailable 2 Deployed

34 Available

#### US&R

28 Assigned 3 Unavailable 0 Deployed

25 Available

#### FCC ≤ 1 Type

50 Assigned 2 Unavailable 42 (27) FCOR) Deployed

6 Available

# **Joint Preliminary Damage Assessments**

Region State / Location	State /	lo al dant	IA	Number o	Chart Frad	
	Location	Incident	PA	Requested	Complete	Start - End
	NAT.	Winter Storm Dec 23-24	IA	0	0	N/A
	ME		PA	8	0	1/9 - TBD
		Winter Storm	IA	0	0	N/A
I   NH	Dec 23-25	PA	8	0	1/17 - TBD	
	VT	Winter Storm	IA	0	0	N/A
VT	Dec 23 and continuing	PA	9	0	1/13 - TBD	
IV	1)/	Severe Winter Weather	IA	0	0	N/A
IV TN	Dec 22-27	PA	12	0	1/23 - TBD	
	Bear River Band	ne Rohnerville	IA	0	0	N/A
IX of the Rohnervi Rancheria	of the Rohnerville Rancheria		PA	1	0	1/11 - TBD



### **Declaration Amendments**

Declaration	Number	Issued	Action			
FEMA-4677-DR-SC	2	Jan 18	Adds two counties for Public Assistance			
FEMA-4683-DR-CA	2	Jan 18	Adds one county for Individual Assistance			



# **Declaration Requests in Process – 3**

State / Tribe / Territory - Incident Description	Туре	IA	PA	НМ	Requested
CA - Heat Dome and Wildfires	DR	Χ	Χ	Х	Oct 26
Choctaw Nation of Oklahoma - Tornadoes	DR		Χ	Х	Jan 3
ND – Severe Winter Storms, Snowstorm, and Straight-line Winds	DR		Х	Х	Jan 10





Helping people before, during, and after disasters.



Scan to subscribe to this briefing.