# FEMA National Watch Center Daily Operations Briefing

## Sunday, January 29, 2023 8:30 a.m. ET

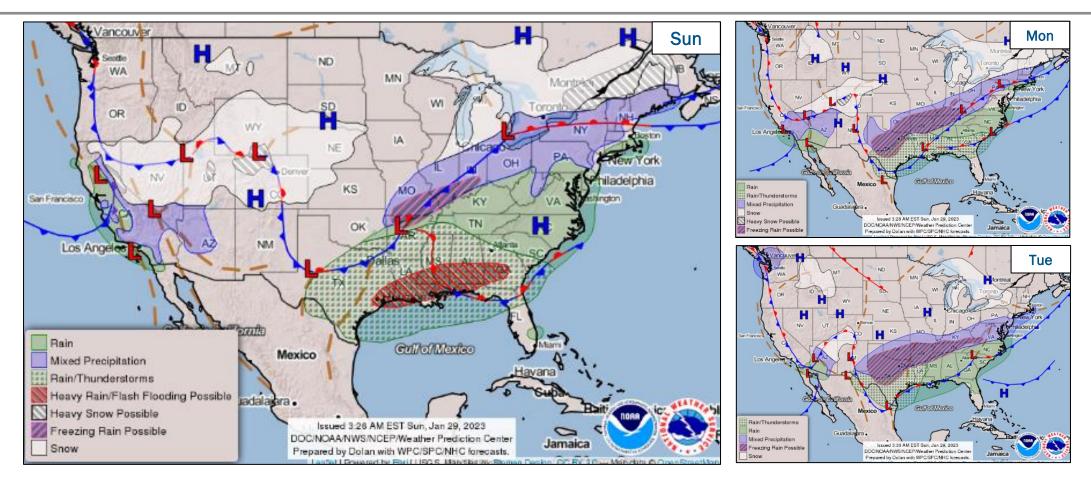


## **National Current Ops / Monitoring**

<ul> <li>New Significant Incidents / Ongoing Ops</li> <li>No significant incidents / operations</li> </ul>	<ul> <li>Hazard Monitoring</li> <li>Heavy Rain / Flash Flooding possible – Southern Plains to the Southeast</li> <li>Heavy Snow – Great Basin to the Central Rockies and the Great Lakes to the Northeast</li> <li>Wintry Mix – California to the Southwest and the Mississippi Valley to the Northeast</li> </ul>					
<ul> <li>Disaster Declaration Activity</li> <li>No new declaration activity</li> </ul>	<ul> <li>Event Monitoring</li> <li>2023 State of the Union – Washington DC – Feb 7</li> </ul>					

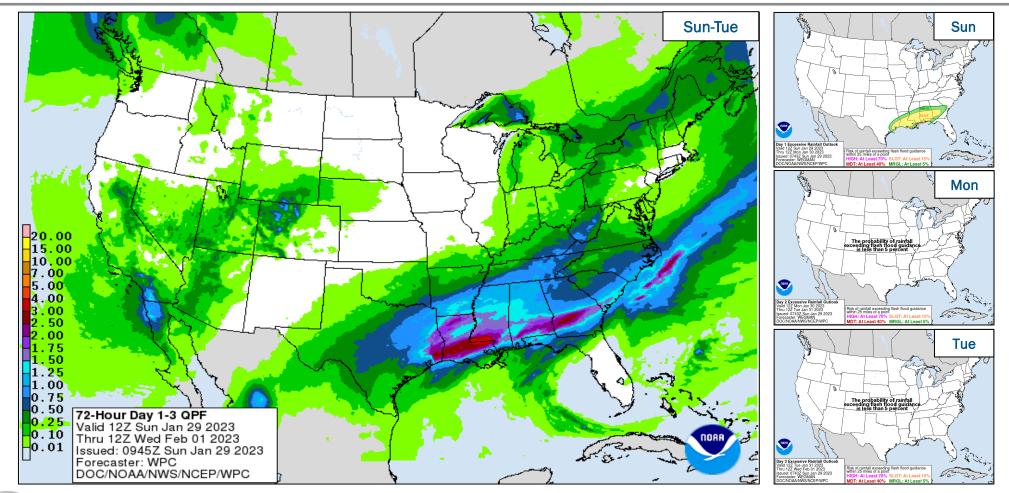


#### **National Weather Forecast**





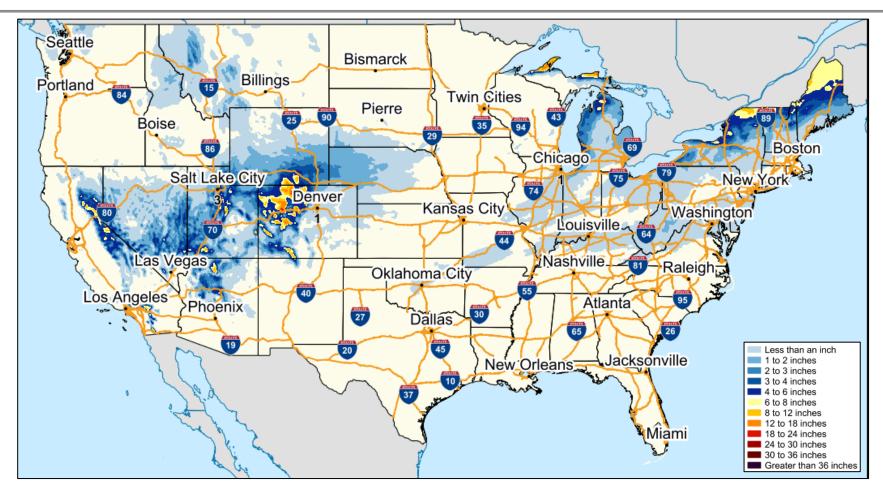
#### **Precipitation & Excessive Rainfall**





**National Watch Center** 

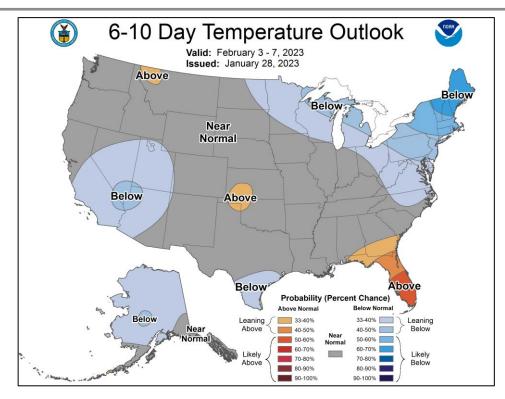
#### **Snowfall Forecast**



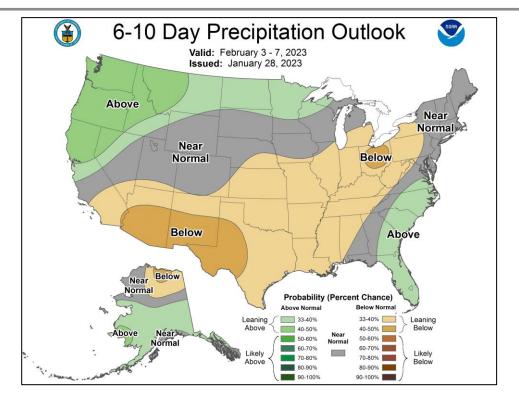


**National Watch Center** 

#### Long Range Outlooks – Feb 3-7



6-10 Day Temperature Probability



6-10 Day Precipitation Probability



**National Watch Center** 

### **FEMA Common Operating Picture**

1.395411Joint FieldVirtual JointMajorEmergencyOfficesField OfficesDisastersDeclarations

Sunday January 29, 2023 8:30 a.m. ET

FEMA HQ NWC NRCC Monitoring Rostered FEMA REGIONS	N-IMATs 2-4 Teams Available Red CA White Demobilizing Blue Gold	REGIONAL BREAKDOWN           JF0/VJF0         DR         EM           1         2/0         5         0           II         2/3         5         4           III         0/0         3         0           IV         2/1         10         4           V         2/0         4         0           VI         1/1         2         3	Jefferson City, MO DR-4665-M0 - Closing Jan 31
WatchRRCCMonitoringIRosteredMonitoringIIIRosteredMonitoringIIIRosteredMonitoringIVRosteredMonitoringVRosteredMonitoringVIRosteredMonitoringVIIRosteredMonitoringVIIIRosteredMonitoringVIIIRosteredMonitoringVIIIRosteredMonitoringIXRostered	4-6 Teams4-6 Teams121211NJ111111V-1FL	VII         1/1         3         0           VIII         1/1         2         0           IX         0/1         8         0           X         2/1         12         0           Sacramento DR-4683-CA           MERS         •         MERS           •         NLIMAT Re         •         RIX IMAT-3	
Monitoring X Rostered Notes: RWCa/RRCCa: STATE EOC: - NJ: TC Ida and Monkeypox - CO/MJ: Avian Influenza - TV, VMA/NJ: Winter Weather - AL/GA: Severe Weather - AL/GA: Severe Weather - IL: SW Border Bus Rec & Coord - CA/MM: Flooding - TM: Windfres - Tc Ongoing Operations - Tc Ongoing Operations	IV-2ALVGAVI-1PersonnelVI-2VIIVII3	Alaska	Frz. Rain       Poss.         Poss.       Atlanta, GA         DR-4685-6A       Pre-Postlioned         Sites       Bischeral Staging         Area       Instident Support         Bischeral Staging       Pre-Postlioned         Bischeral Staging
Kis: All Hazards     CO: Public Health Support and Suncor Refinery     AZ/CO: SW Border Coordination     AS/CA: Seismic Activity     OR: RSV, Influenza Surge, and Homeless State of Emergency     WA: European Green Crabes and Flu & RSV Season     PA: First Amendment Activity     HI: Flash Flooding     Surge Capacity Force	VIII IX-1 CA IX-2 CA X Personnel Fully Mission Capable (FMC) Partially Mission Capable (PMC)	Guam	RIV IMAT-1      Partial     Monitoring     Declared Counties      Ctanton, AL     DR-4684-AL     DR-4684-AL
RosteredDeployed7,6290	Not Mission Capable (NMC) Deployed	American Samoa Hawaii	RIV IMAT-2     MERS     Puerto Rico/U.S. Virgin Islands

#### **IM Workforce**

13,349 Assigned 3,913 (-1) Unavailable 5,920 (-67) Deployed

26% / 3,448 (+68) Available

#### IM Cadre Availability < 25% Availability

Civil Rights: 10% (12/119); Disaster Field Training Operations: 23% (21/191); Disability Integration: 8% (5/64); External Affairs: 23% (116/494); Environmental Planning and Historic Preservation: 20% (166/836); Field Leadership: 15% (22/145); Hazard Mitigation: 15% (185/1,242); Human Resources: 19% (30/161); Logistics: 20% (280/1,399); Operations: 16% (61/374); Public Assistance: 17% (370/2,176); Planning: 18% (87/480); Safety 15% (12/78); Security: 15% (21/144)

<b>MERS</b>	<b>US&amp;R</b>	<b>FCO</b>
≥ 66%	≥ 66%	≤ 1 Type I
36 Assigned	28 Assigned	50 Assigned
O Unavailable	4 Unavailable	2 Unavailable
1 Deployed	0 Deployed	46 (27 FCOR) Deployed
35 Available	24 Available	2 Available

### **Joint Preliminary Damage Assessments**

Declar	State /	tate /		Number			
Region	Location	Incident	PA	Requested	Complete	Start – End	
	МГ	Winter Storm	IA	0	0	N/A	
	ME	Dec 23-24	PA	8	1	1/9 - TBD	
	NUL	Winter Storm Dec 23-25	IA	0	0	N/A	
I	NH		PA	8	0	1/17 – TBD	
		Winter Storm Dec 23	IA	0	0	N/A	
VT	VI		PA	9	0	1/13 - TBD	
		Severe Winter Storm Dec 23	IA	0	0	N/A	
II NY	INY		PA	2	0	1/24 – TBD	
		Severe Winter Weather	IA	0	0	N/A	
IV TN	IN	Dec 22-27	PA	17	13 (+1)	1/19 - TBD	
VI TX	TY	Severe Storms Jan 24	IA	2	0	1/28 – TBD	
	IX		PA	0	0	N/A	
VIII	SD	Severe Winter Storms	IA	0	0	N/A	
VIII		Dec 12-16	PA	14	0	1/30 - TBD	



#### **Declaration Requests in Process – 6**

State / Tribe / Territory – Incident Description	Туре	IA	PA	НМ	Requested
CA – Heat Dome and Wildfires	DR	Х	Х	Х	Oct 26
Choctaw Nation of Oklahoma - Tornadoes	DR		Х	Х	Jan 3
ND – Severe Winter Storms, Snowstorm, and Straight-line Winds	DR		Х	Х	Jan 10
Oglala Sioux Tribe – Severe Winter Storms and Snowstorms	DR		Х	Х	Jan 19
Rosebud Sioux Tribe – Severe Winter Storms	DR		Х	Х	Jan 13
HI – Mauna Loa Volcanic Eruption	DR		Х	Х	Jan 20





#### Helping people before, during, and after disasters.



Scan to subscribe to this briefing.