FEMA National Watch Center

Daily Operations Briefing

Friday, March 17, 2023 8:30 a.m. ET



National Current Ops / Monitoring

New Significant Incidents / Ongoing Ops Heavy rain and flooding – California	Hazard Monitoring Severe thunderstorms – Lower Mississippi Valley to Southeast Heavy snow – Great Lakes
 Disaster Declaration Activity Amendment No. 1 to FEMA-3592-EM-CA 	Event MonitoringNo significant events



Heavy Rain and Flooding – California















Current Situation: Drier weather expected today providing a reprieve for flooding conditions in California. Precipitation is expected to return over the weekend; however, rainfall is expected to be light and not produce new flooding impacts. Little precipitation expected through Saturday, recessions on area rivers and streams should begin or continue unabated over that time.

Lifeline Impacts: (EM-3592-CA SLB as of Mar 16, 10:58 p.m. ET)

Safety and Security: Mandatory Evacuations Orders: 26k (-1k) residents; Evacuation Warnings: 42k (-19k) residents

Health and Medical: CA: 5 (+2) confirmed storm-related fatalities Food, Water, Shelter:

- CA: 29 (-3) shelters open / 665 (+49) occupants. Hoopa Valley Tribe housing members in 17 hotel rooms
- Water service restoration in progress as flooding recedes, meanwhile, state is delivering bottled water and meals to impacted areas

Energy: CA: Minimal power outages reported (Eagle-I, as of 5:30 a.m. ET)

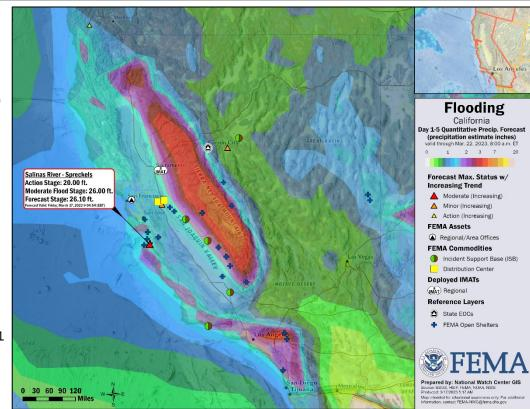
Transportation: CA: Multiple road closures due to flooding; Tule River Indian Tribe reports roads washed out and impassable due to debris and flooding

State / Local Response:

- CA EOC at Full Activation (COVID-19, Seismic Activity, Flooding); Governor declared a state of emergency for 21 counties
- NV EOC at Partial Activation (COVID-19); Governor declared a State of Emergency for 13 counties and 1 tribe

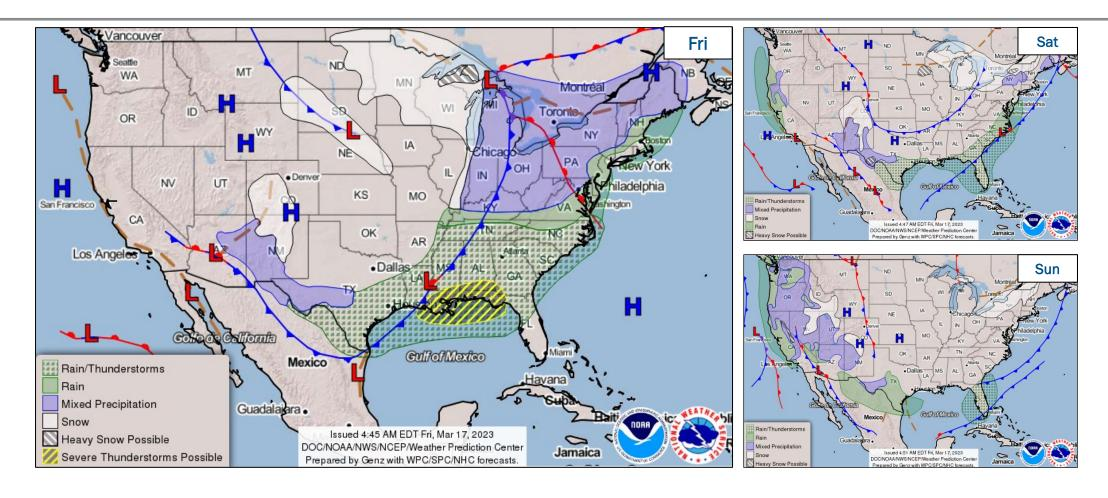
FEMA / Federal Response:

- NWC and Region IX RWC in coordination with CA & NV EOCs continue to monitor
- Region IX IMAT-1 / IMAT-2 deployed to CA EOC; 2 LNOs deployed to CA & NV; ESFs 1-12 activated
- National IMAT Red deployed to CA EOC; FEMA Region VII IMAT deployed to CA EOC
- ISB / SMT deployed to CA; ISB / SMT deployed to NV
- US&R Red IST rostered and prepared to deploy; US&R resources with full water rescue capability are available to support as required
- Emergency Declaration FEMA-3592-EM-CA approved on Mar 10 for 43 (+9) counties



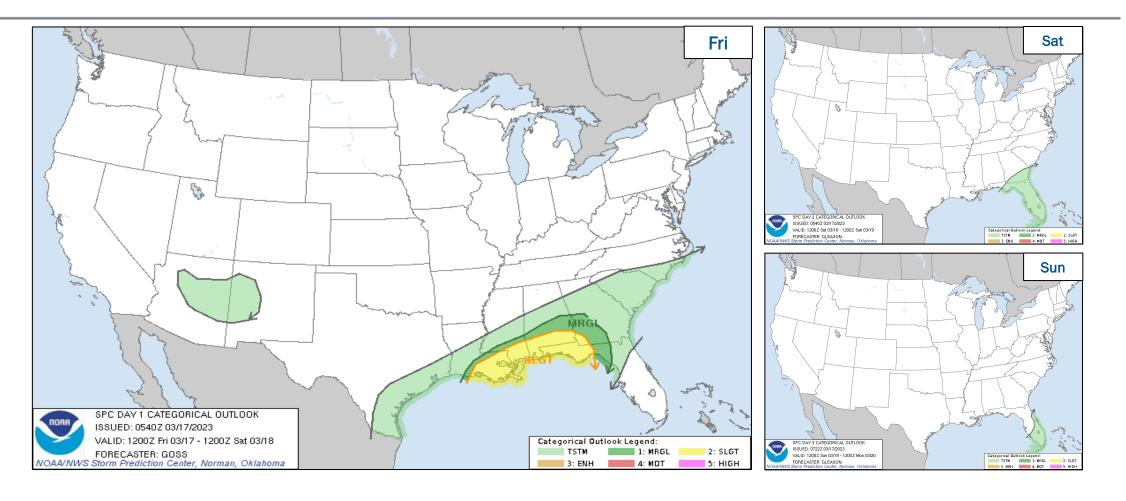


National Weather Forecast



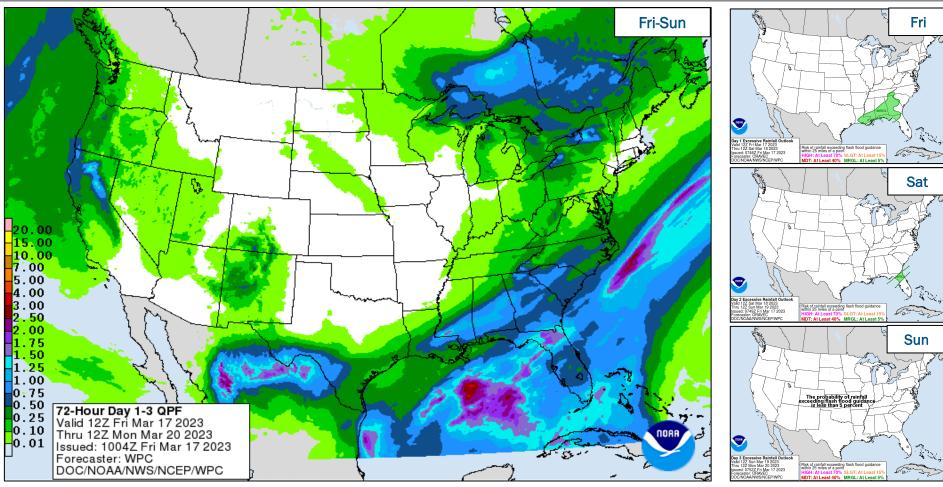


Severe Weather Outlook



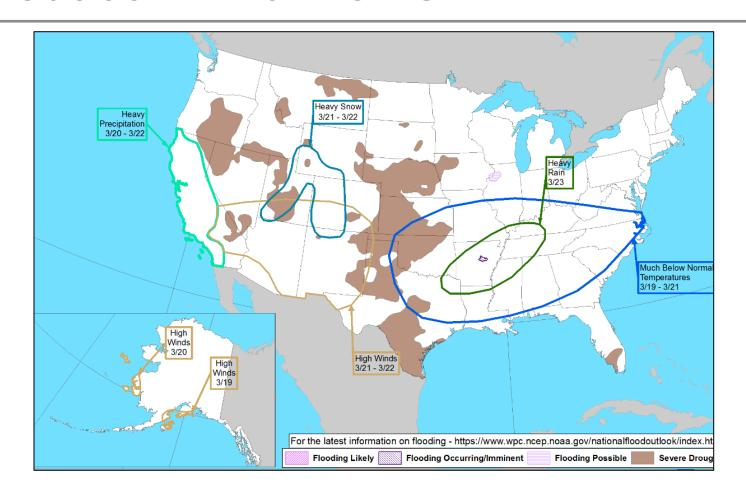


Precipitation & Excessive Rainfall





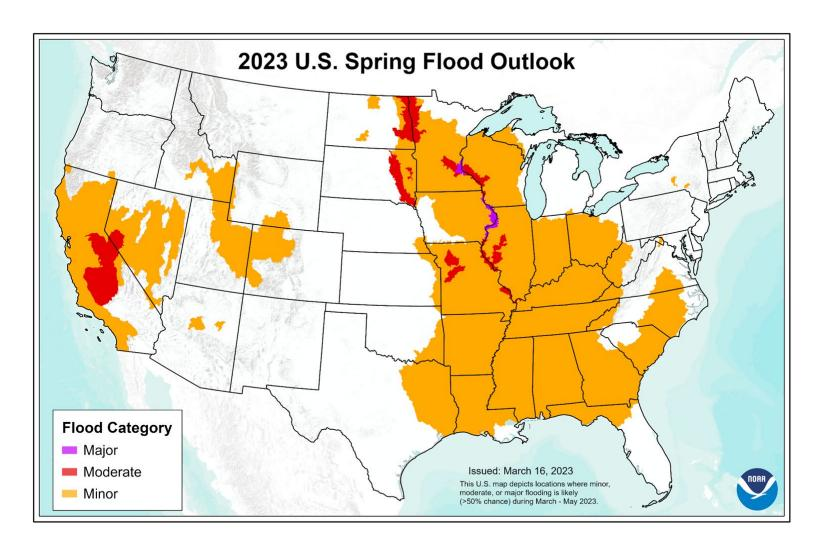
Hazards Outlook - Mar 19-23





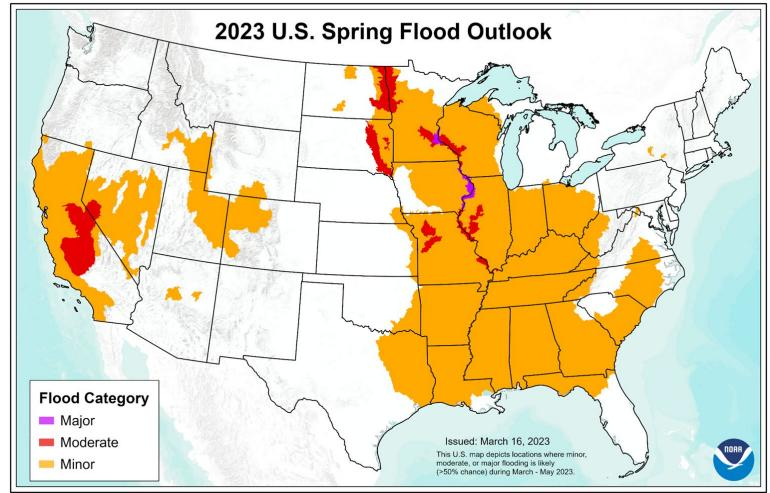


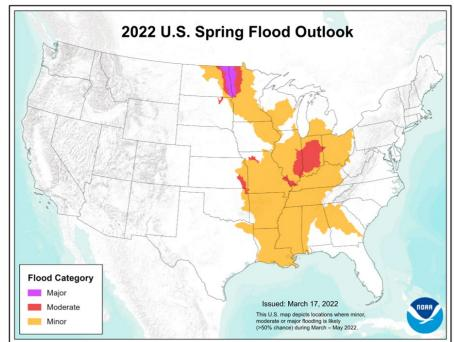
2023 Spring Flood Outlook

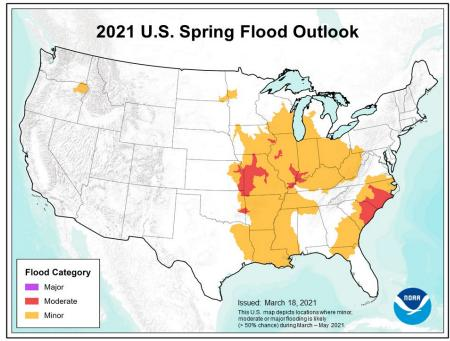


- Approximately 146 million people are at risk for flooding in their communities, with 6.4 million at risk for moderate flooding.
- Approximately 1.4 million people are at risk for major flooding
- Major flooding is possible along the upper portions of the Mississippi River

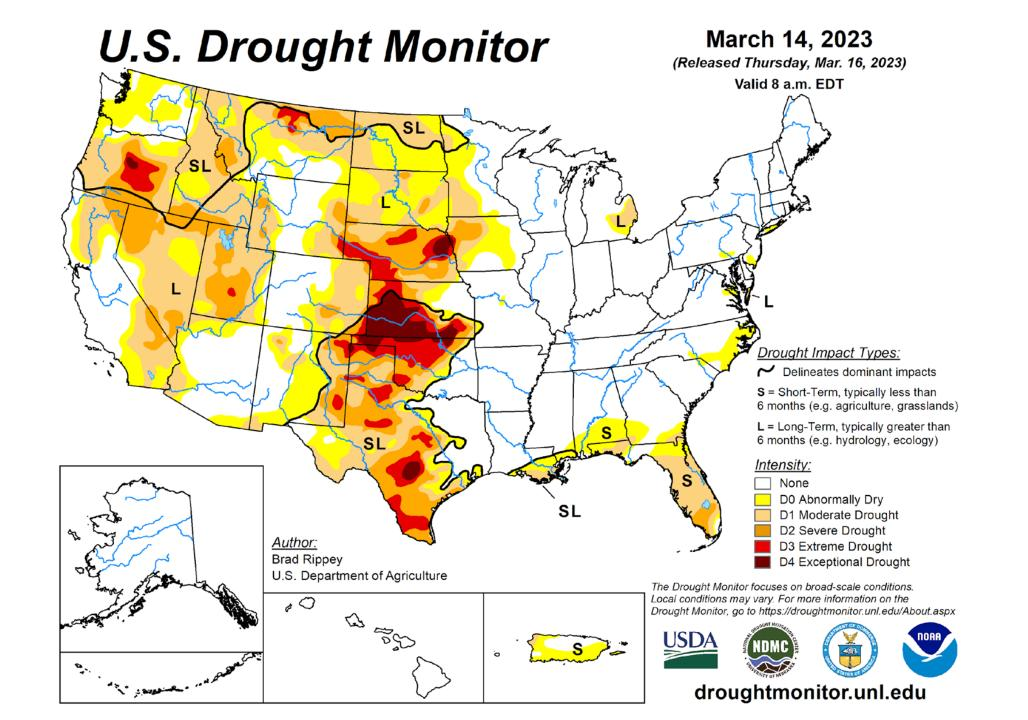
Spring Flood Outlook Comparison

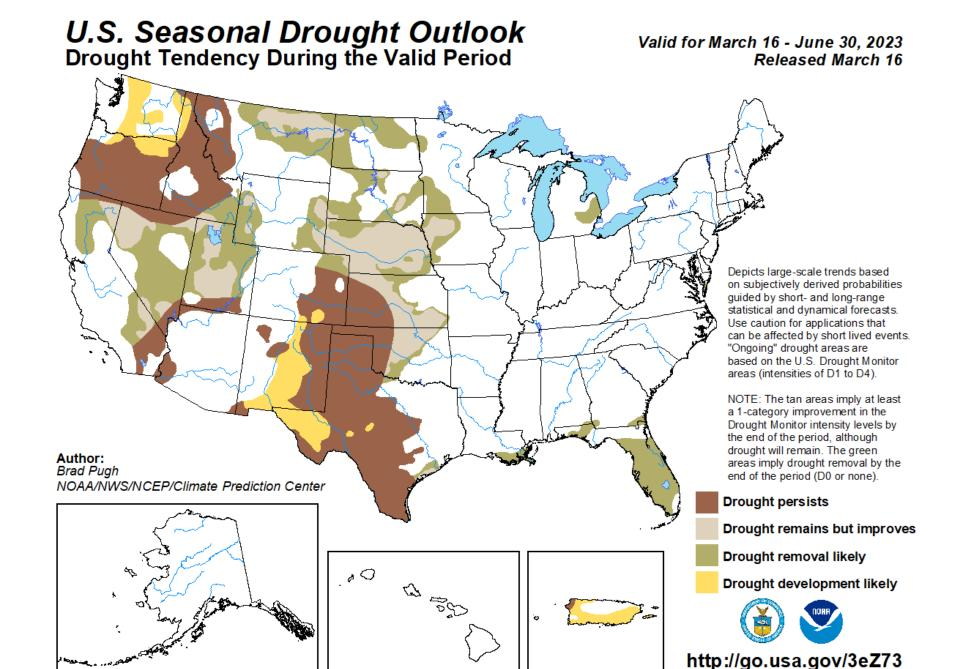


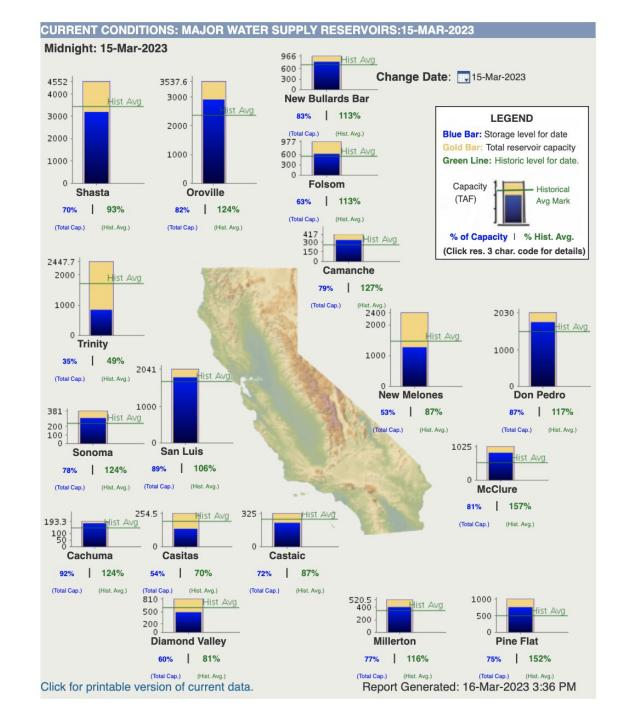








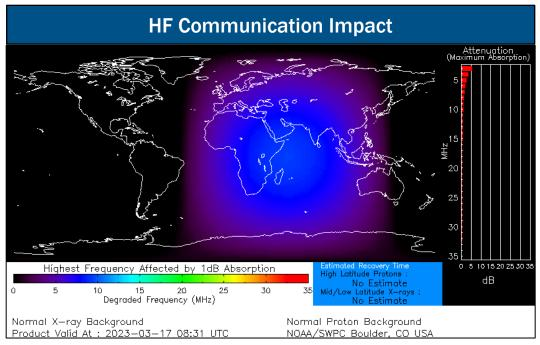


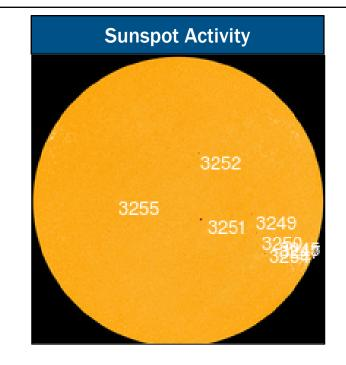


Space Weather Outlook

	Space Weather Activity	Geomagnetic Storms	Solar Radiation	Radio Blackouts	
Past 24 Hours	None	None	None	None	
Next 24 Hours	None	None	None	None	

For further information on NOAA Space Weather Scales refer to: http://www.swpc.noaa.gov/noaa-scales-explanation For further information on Sunspot Activity refer to: https://www.swpc.noaa.gov/phenomena/sunspotssolar-cycle







FEMA Common Operating Picture

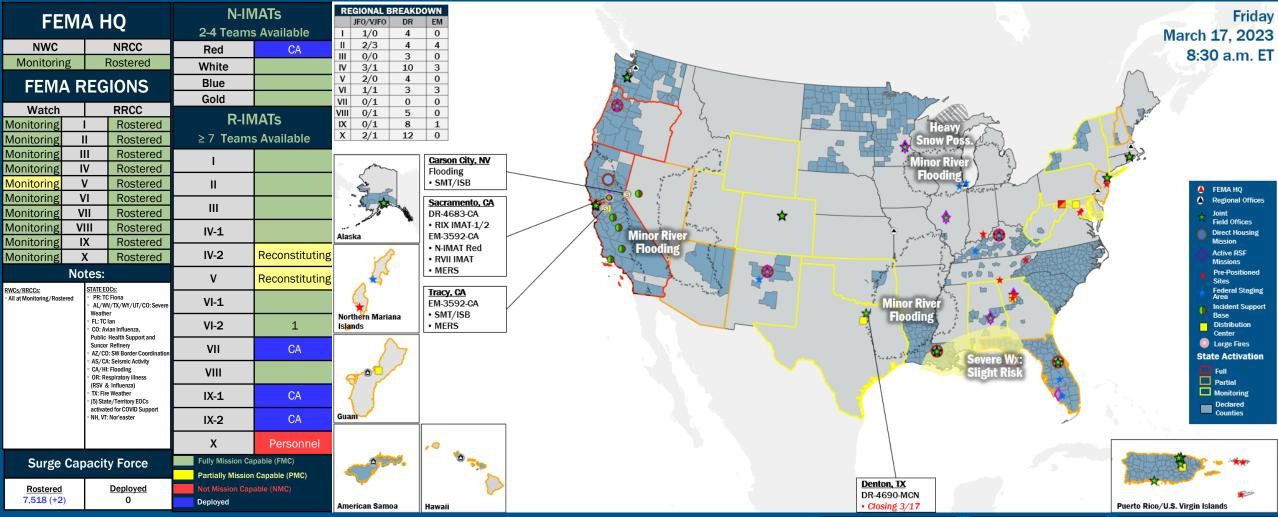
Virtual Joint Offices

Field Offices

Major **Disasters**

Emergency Declarations **Direct Housing**

RSF-Supported Missions **Disasters**



IM Workforce

13,397 (+2) Assigned 3,955 (-33) Unavailable 5,417 (+42) Deployed

30% / 4,025 (-7) Available

IM Cadre Availability ≤ 25% Availability

Civil Rights: 15% (18/120); Disability Integration: 11% (7/61); Environmental Planning and Historic Preservation: 22% (181/830); Field Leadership: 17% (24/142); Hazard Mitigation: 18% (214/1,215);

Human Resources: 22% (35/162); Logistics: 23% (331/1,443); Operations: 17% (61/357);

Public Assistance: 12% (264/2,171); Planning: 16% (73/461); Safety: 10% (8/80)

MERS

35 Assigned 0 Unavailable 1 Deployed

35 Available

US&R

28 Assigned 3 Unavailable 0 Deployed

25 Available

49 Assigned 4 Unavailable 41 (25 FCOR) Deployed

4 Available

Joint Preliminary Damage Assessments

REGION	State /	Incident	IA	Number	Chart Frad	
	Location		PA	Requested	Complete	Start - End
II		Severe Winter Storm Dec 23-25	IA	0	0	N/A
"	NY		PA	7	5	1/24 - TBD
	NV IOV	Severe Storms	IA	0	0	N/A
10.7		Feb 14-24	PA	25	24 (+2)	3/8 - TBD
IV KY	l NY	Severe Storms & Tornadoes	IA	5	0	3/20 – TBD
		Mar 3-5	PA	66	10 (+10)	3/8 - TBD
\ \ \ \ \ \ \ \ \ \ \ \ \ \ \ \ \ \ \	VI TX	Winter Storm	IA	0	0	N/A
VI		Jan 29 and continuing	PA	23	7 (+2)	3/6 – TBD
	207	NV Severe Widespread Flooding Mar 8	IA	0	0	N/A
	INV		PA	5	0	3/20 - TBD
IX	Yomba Shoshone	Yomba Shoshone Severe Widespread Flooding Tribe Mar 8	IA	0	0	N/A
	Tribe		PA	1	0	3/20 - TBD



Declaration Requests in Process - 7

State / Tribe / Territory - Incident Description			PA	НМ	Requested
Choctaw Nation of Oklahoma - Tornadoes	DR		Х	Х	Jan 3
WV – Severe Storms, Flooding, Landslides, and Mudslides (Appeal)	DR	Х	Х	Х	Jan 27
ME – Severe Storms and Flooding	DR		Х	Х	Feb 16
TX - Severe Winter Storm	DR		Х	Х	Feb 21
VT – Severe Winter Storm and Flooding	DR		Х	Х	Feb 21
OR – Severe Winter Storm, Straight-line Winds, Flooding, Landslides, and Mudslides			Х	Х	Feb 27
CA - Heat Dome and Wildfires (Appeal)	DR		Х	Х	Mar 5



Declaration Amendments

Declaration	Number	Issued	Action
FEMA-3592-EM-CA	1	Mar 16	Add 9 counties for emergency protective measures (Category B) under the Public Assistance program





Helping people before, during, and after disasters.



Scan to subscribe to this briefing.