# FEMA National Watch Center Daily Operations Briefing Friday, March 24, 2023 8:30 a.m. ET



# **National Current Ops / Monitoring**

<ul> <li>New Significant Incidents / Ongoing Ops</li> <li>No significant incidents / operations</li> </ul>	<ul> <li>Hazard Monitoring</li> <li>Severe thunderstorms – Southern Plains to the Tennessee Valley</li> <li>Heavy rain and flash flooding – Lower Mississippi to the Ohio Valleys</li> <li>Heavy snow – California, Pacific Northwest, and Rockies to the Northern Plains</li> <li>Freezing rain – Great Lakes to the Northeast</li> <li>Critical fire weather – Southern Plains</li> <li>Space Weather – Geomagnetic Storms</li> </ul>				
<ul> <li>Disaster Declaration Activity</li> <li>Approved: Major Disaster – Maine</li> </ul>	<ul> <li>Event Monitoring</li> <li>No significant events</li> </ul>				



### Severe Weather – Lower Mississippi, Ohio, and Tennessee Valleys

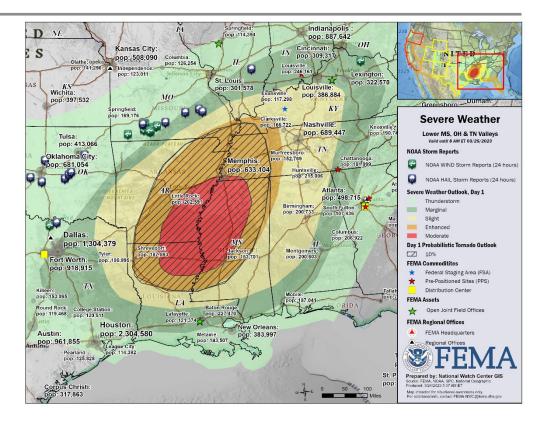
**Current Situation:** There is a moderate risk of severe thunderstorms in the Lower Mississippi Valley and an enhanced risk in the Ohio and Tennessee valleys. Supercell thunderstorms capable of tornadoes, damaging winds, and hail are possible. Weather models suggest numerous strong tornadoes could be likely, with the potential for several intense tornadoes.

### State / Local Response:

- LA, AR, MS, TN, KY EOCs at Normal Operations
- TX and AL EOCs at Monitoring

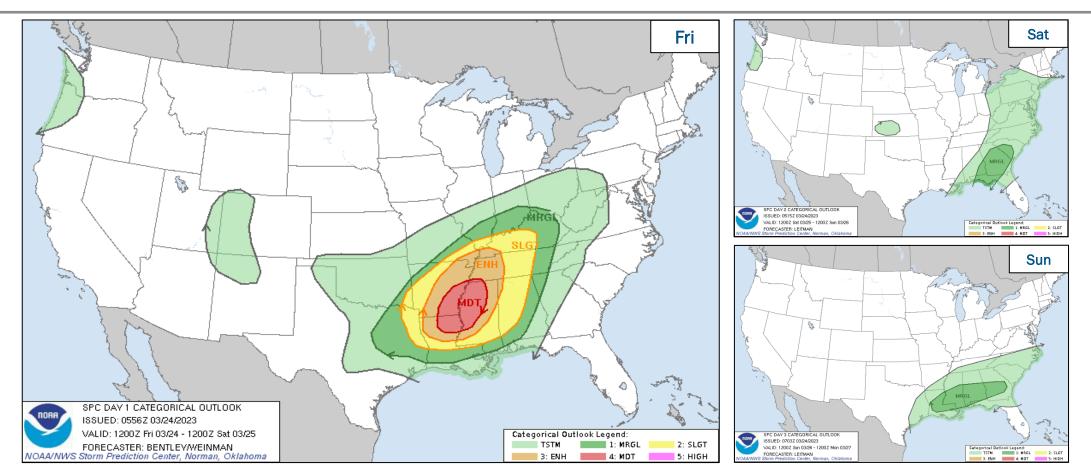
### FEMA / Federal Response:

- Region IV RWC continues to monitor and is Rostered
  - Region IV IMAT-1 and IMAT-2 are Available
- Region VI at Enhanced Watch (24/7); continues to monitor with potentially impacted states
  - Region VI IMAT-1 and IMAT-2 are Available
- NWC will continue to monitor in coordination with regional and federal partners; next update will be in the 5:00 p.m. ET National Situation Report



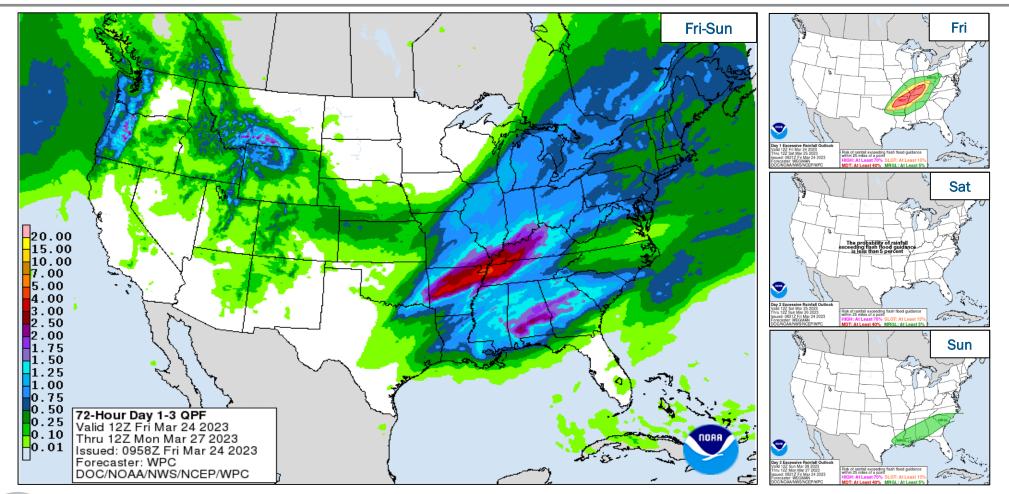


### **Severe Weather Outlook**





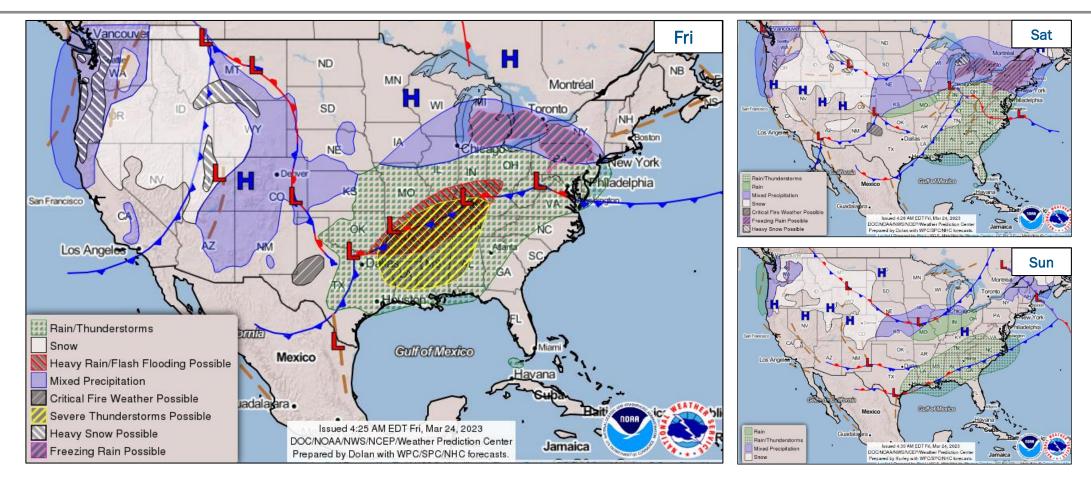
### **Precipitation & Excessive Rainfall**





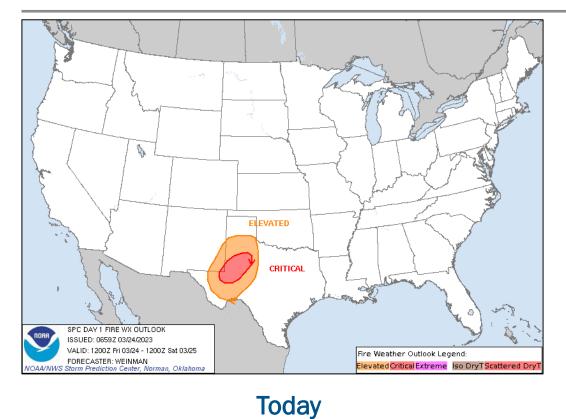
**National Watch Center** 

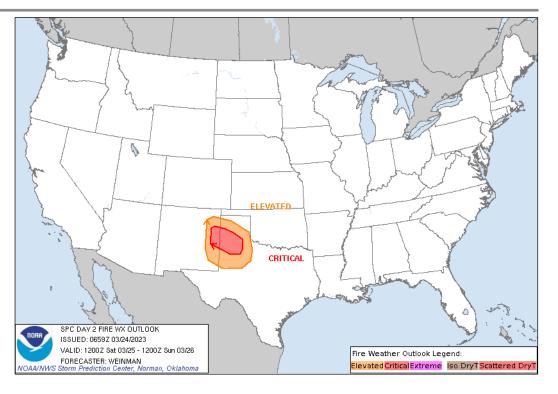
### **National Weather Forecast**





### **Fire Weather Outlook**





Tomorrow

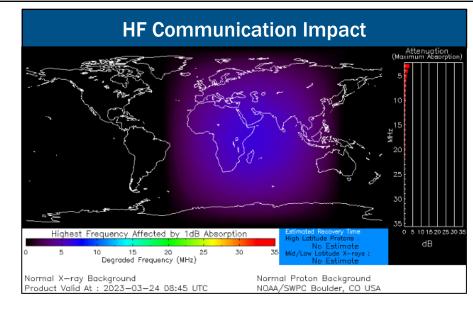


### **Space Weather Outlook**

	Space Weather Activity	Geomagnetic Storms	Solar Radiation	Radio Blackouts	
Past 24 Hours	Severe	G4	None	None	
Next 24 Hours	Strong	G3	None	None	
For further information on NOAA Space Weath	er Seales refer to: http://www.swpa.paga.gov/paga	acalas explanation			

For further information on NOAA Space Weather Scales refer to: <u>http://www.swpc.noaa.gov/noaa-scales-explanation</u> For further information on Sunspot Activity refer to: <u>https://www.swpc.noaa.gov/phenomena/sunspotssolar-cycle</u>

### NORR **NOAA Space Weather Scales** Category Physical Average Frequency measure (1 cycle = 11 years) Scale Descriptor **Geomagnetic Storms** then Kp level was met. unber of storm days) <u>Power systems</u>: widespread voltage control problems and protective system problems can occur, some grid systems may experience complete collapse or blackouts. Transformers may experience damage. Kp=9 4 per cycle (4 days per cycle) Spacecraft operations: may experience extensive surface charging, problems with orientation, uplink/downlink and tracking satellites. G 5 Other systems: pipeline currents can reach hundreds of amps, HF (high frequency) radio propagation may be mpossible in many areas for one to two days, satellite navigation may be degraded for days, low-frequency radi vigation can be out for hours, and aurora has been seen as low as Florida and southern Texas (typically 40° omagnetic lat.).\*\* 100 per cycle (60 days per cycle) ower systems: possible widespread voltage control problems and some protective systems will mistakenly trig ut key assets from the grid. Spacecraft operations: may experi ence surface charging and tracking probl G4 rientation problems Other systems: induced pipeline currents affect preventive measures, HF radio propagation sporadic, satellite avigation degraded for hours, low-frequency radio navigation disrupted, and aurora has been seen as low as labama and northern California (typically 45° geomagnetic lat.).\*\* Power systems: voltage corrections may be required, false alarms triggered on some protection devices. 200 per cycle Spacecraft operations: surface charging may occur on satellite components, drag may increase on low-Earth-or (130 days per cycle) tellites, and corrections may be needed for orientation problems. G3 Other systems: intermittent satellite navigation and low-frequency radio navigation problems may occur. HF adio may be intermittent, and aurora has been seen as low as Illinois and Oregon (typically 50° geomagnetic 600 per cycle (360 days per cycle) Power systems: high-latitude power systems may expe ≤0 ansformer damage. pacecraft operations: correct ive actions to orientation may be required by ground control; po G2 rag affect orbit predictions Other systems: HF radio propagation can fade at higher latitudes, and aurora has been seen as low as New York and Idaho (typically 55° geomagnetic lat.).\*\* <u>Power systems</u>: weak power grid fluctuations can occur. 1700 per cycle (900 days per cycle) Spacecraft operations: minor impact on satellite operations possible. <u>Other systems</u>: migratory animals are affected at this and higher levels; aurora is commonly visible at high atriduces (northern Michigan and Manie).<sup>44</sup> G 1

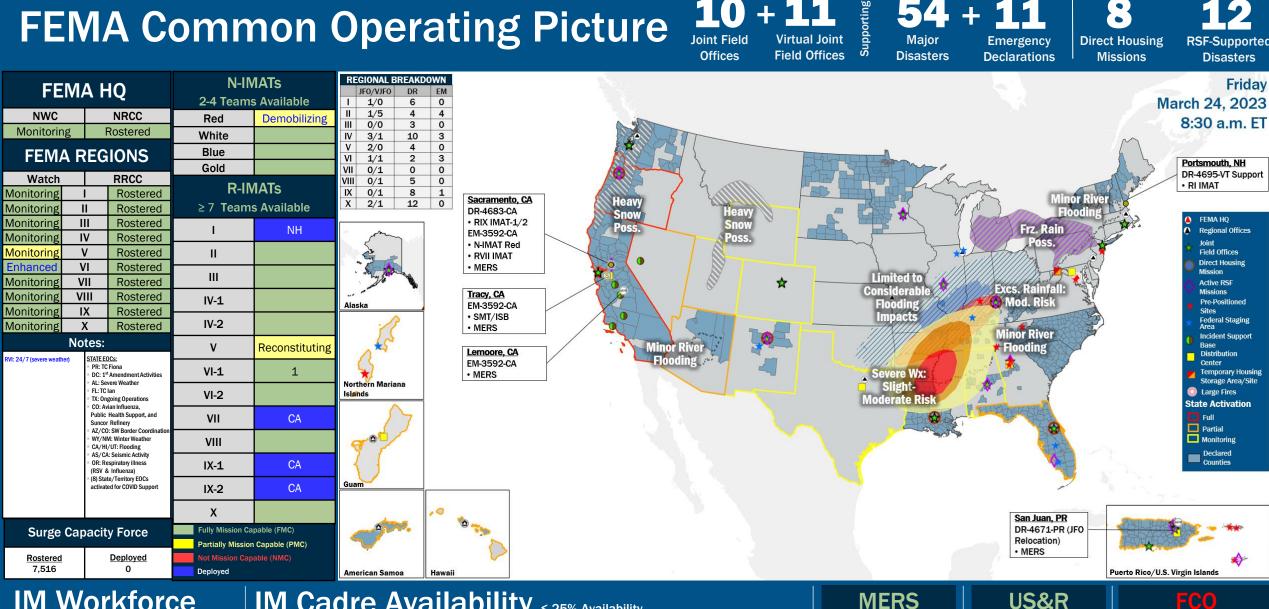


# 3260 3262 3255256



ons around the globe, use geomagnetic latitude to determine likely sightings (see www.awpe.nosa.gov/A

### **FEMA Common Operating Picture**



10 +

Virtual Joint

Major

Emergency

Joint Field

**Direct Housing** 

49 Assigned

4 Unavailable

7 Available

38 (24 FCOR) Deployed

**RSF-Supported** 

### **IM Workforce**

13.421 Assigned 4,000 (-45) Unavailable 5,284 (+49) Deployed

31% / 4.137 (-4) Available

### IM Cadre Availability ≤ 25% Availability **MERS** US&R ≥ 66% ≥ 66% Civil Rights: 20% (24/120); Disability Integration: 13% (8/61); 36 Assigned 28 Assigned Environmental Planning and Historic Preservation: 19% (156/829); Field Leadership: 18% (26/142); 0 Unavailable 2 Unavailable Hazard Mitigation: 18% (221/1,215); Human Resources: 20% (33/162); Operations: 17% (63/360); 1 Deployed 0 Deployed Public Assistance: 11% (244/2,177); Planning: 13% (60/458); Safety: 9% (7/80); **35** Available 26 Available Security: 25% (37/147)

## **Joint Preliminary Damage Assessments**

Region	State / Location	Incident	IA	Number	Otout Find	
			PA	Requested	Complete	Start – End
11 II	NY	Severe Winter Storm	IA	0	0	N/A
	INT	Dec 23-25	PA	7	5	1/24 – TBD
		Severe Storms & Tornadoes	IA	6 (+1)	4	3/20 – TBD
IV KY	Mar 3-5	PA	89 (+8)	61	3/8 – TBD	
IV		Severe Storms and Flooding Mar 1-3	IA	0	0	N/A
	TN		PA	45	0	3/28 – TBD
	VI TX	Winter Storm Jan 29 and continuing	IA	0	0	N/A
VI			PA	23	3	3/6 - TBD
ND /	NV	Severe Widespread Flooding Mar 8	IA	0	0	N/A
	NV		PA	5	0	3/20 - TBD
Tribe	Yomba Shoshone Severe Widespread Flooding	IA	0	0	N/A	
	Tribe	Mar 8	PA	1	0	3/20 – TBD
IX	Hoopa Valley Tribe	Severe Widespread Flooding Feb 14-Mar 7	IA	0	0	N/A
			PA	1	0	3/23 - TBD
	Tule River	Tule RiverSevere Widespread FloodingTribeMar 10 and continuing	IA	1	0	3/22 – TBD
Т	Tribe		PA	1	0	3/22 - TBD



# **Declaration Approved – Maine**

Declaration: Major Disaster Declaration FEMA-4696-DR-ME Date Requested: Feb 16

Date Approved: Mar 22 Incident: Severe Winter Storm and Flooding Incident Period: Dec 23-24, 2022

### **Provides:**

- PA: 6 counties
- Hazard Mitigation: Statewide
- FCO: William F. Roy





## **Declaration Requests in Process – 8**

State / Tribe / Territory – Incident Description	Туре	IA	PA	HM	Requested
Choctaw Nation of Oklahoma - Tornadoes	DR		Х	Х	Jan 3
WV – Severe Storms, Flooding, Landslides, and Mudslides (Appeal)	DR	Х	Х	Х	Jan 27
ME – Severe Storms and Flooding - APPROVED	DR		Х	Х	Feb 16
TX – Severe Winter Storm	DR		Х	Х	Feb 21
OR – Severe Winter Storm, Straight-line Winds, Flooding, Landslides, and Mudslides	DR		x	X	Feb 27
CA – Heat Dome and Wildfires (Appeal)	DR		Х	Х	Mar 5
Navajo Nation – Severe Winter Storms, Snowstorm, and Flooding	DR		Х	Х	Mar 20
AR – Severe Winter Storms	DR		Х	Х	Mar 20
ND – Severe Winter Storm	DR		Х	Х	Mar 21





### Helping people before, during, and after disasters.



Scan to subscribe to this briefing.