FEMA National Watch Center

Daily Operations Briefing

Thursday, May 4, 2023 8:30 a.m. ET



National Current Ops / Monitoring

New Significant Incidents	/ Ongoing Ops

No new significant incidents / operations

Hazard Monitoring

- Mixed Precipitation California, Central Great Basin to Central Rockies, and Northeast
- Severe Thunderstorms Central / Southern Plains

Disaster Declaration Activity

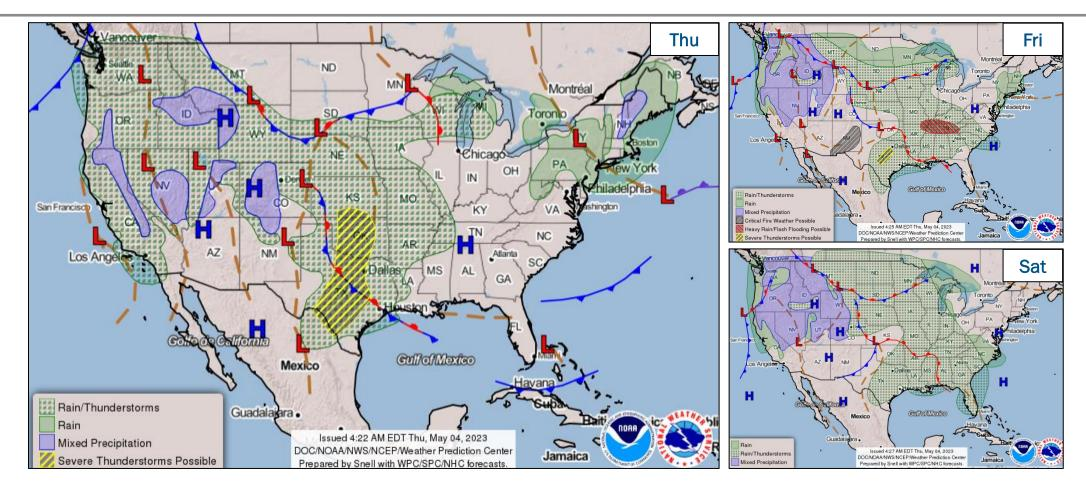
No new declaration activity

Event Monitoring

No significant events

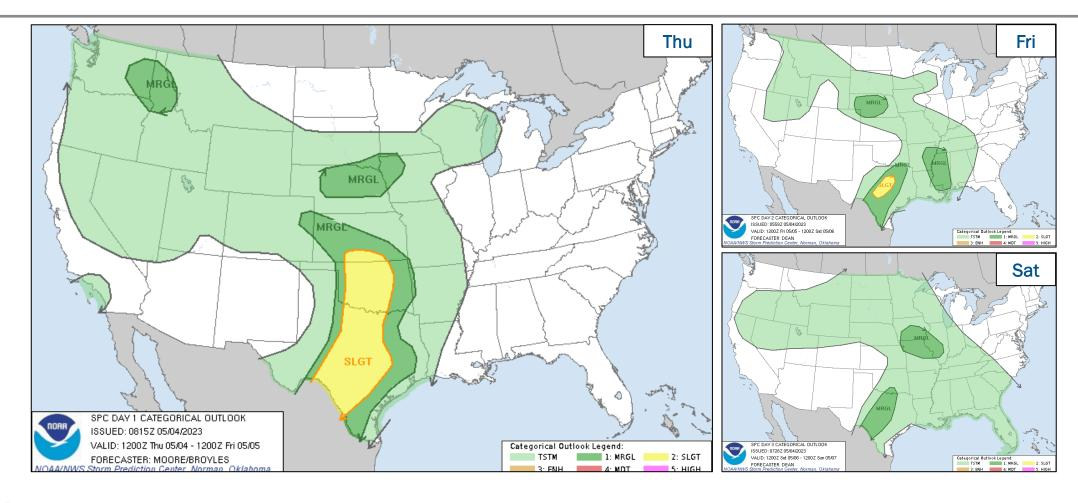


National Weather Forecast



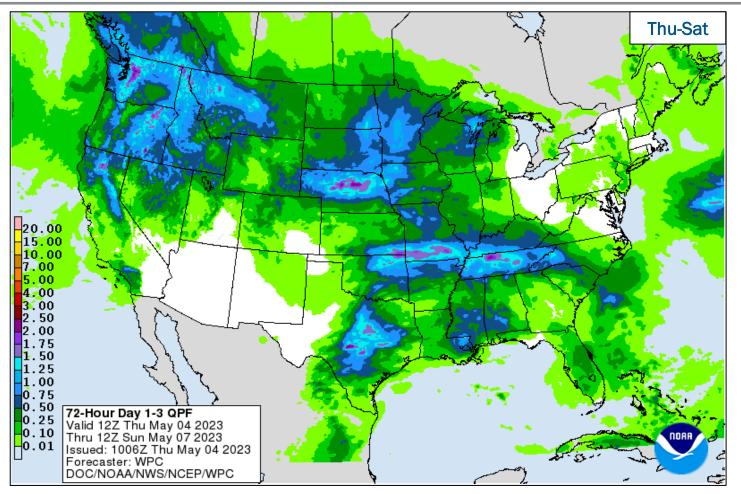


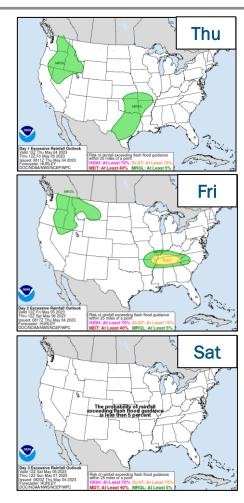
Severe Weather Outlook





Precipitation & Excessive Rainfall



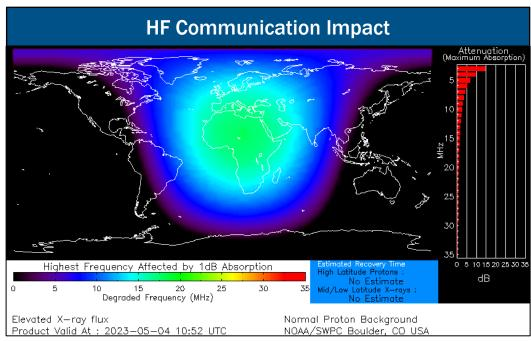





Space Weather Outlook

	Space Weather Activity	Geomagnetic Storms	Solar Radiation	Radio Blackouts
Past 24 Hours	Minor	None	None	R1
Next 24 Hours	Minor	None	None	R1

For further information on NOAA Space Weather Scales refer to: http://www.swpc.noaa.gov/noaa-scales-explanation
For further information on Sunspot Activity refer to: https://www.swpc.noaa.gov/phenomena/sunspotssolar-cycle







FEMA Common Operating Picture

10 + 7

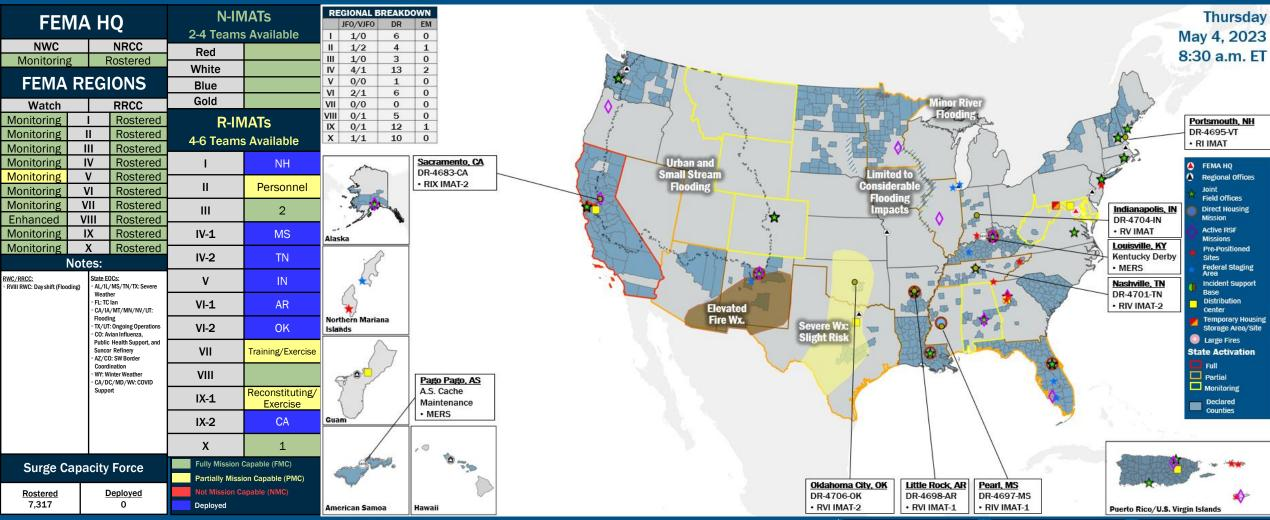
Field Offices

Major Disasters

Emergency
Declarations

Direct Housing
Missions

RSF-Supported Disasters



IM Workforce

13,420 (-4) Assigned 4,466 (+9) Unavailable 5,933 (+56) Deployed

IM Cadre Availability ≤ 25% Availability Civil Rights: 17% (22/130); Disaster Field Training Operations: 23% (21/92); Disability Integration: 0% (0/58); External Affairs: 22% (109/498); Environmental Planning and Historic Preservation: 14% (113/827);

External Affairs: 22% (109/498); Environmental Planning and Historic Preservation: 14% (113/827); Field Leadership: 12% (17/137); Hazard Mitigation: 12% (146/1,220); Human Resources: 14% (23/164); Interagency Recovery Coordination: 16% (47/303); Information Technology: 16% (101/616); Logistics: 21% (309/1,467); Operations: 13% (44/347); Public Assistance: 10% (225/2,188); Planning: 11% (49/447); Safety: 3% (2/80); Security: 13% (18/143)

MERS

36 Assigned

0 Unavailable 0 Deployed

36 Available

US&R

28 Assigned 2 Unavailable

0 Deployed

26 Available

FCO < 1 Type I

48 Assigned 6 (+1) Unavailable 36 (-1) (26 FCOR) Deployed

6 Available

23% / 3,021 (-69) Available

Joint Preliminary Damage Assessments

Pogion	State /	Incident	IA	IA Number of Counties		Start - End
Region	Location		PA	Requested	Complete	Start - Enu
		Snow Storm Mar 13-15	IA	0	0	N/A
1	NH		PA	3	0	4/10 - TBD
	NY	Severe Winter Storm Dec 23-25	IA	0	0	N/A
l II			PA	7	5	1/24 - TBD
\ \ \ \ \ \ \ \ \ \ \ \ \ \ \ \ \ \ \	TX	TX Winter Storm Jan 29 and continuing	IA	0	0	N/A
VI			PA	29	18	3/6 – TBD
	Trinidad Danaharia	inidad Rancheria Severe Weather Mar 18 and continuing	IA	0	0	N/A
IX	Trinidad Rancheria		PA	1	0	5/2 - TBD

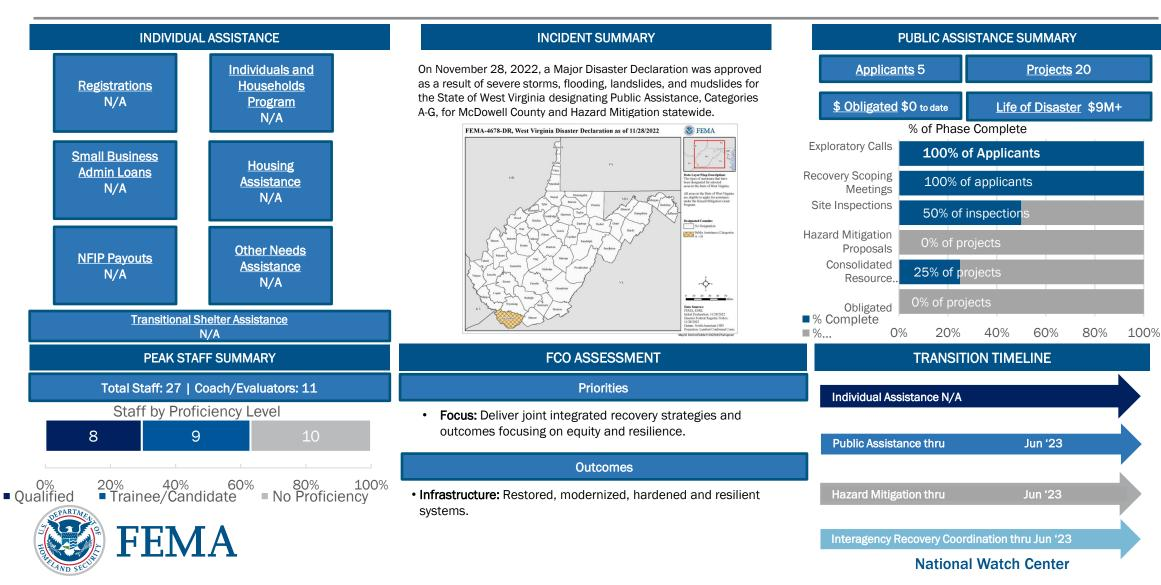


Declaration Requests in Process - 9

State / Tribe / Territory - Incident Description			PA	НМ	Requested
Choctaw Nation of Oklahoma - Tornadoes	DR		Х	Х	Jan 3
CA - Heat Dome and Wildfires (Appeal)	DR		Х	Х	Mar 5
ND - Severe Winter Storms	DR		Х	Х	Mar 21
KY – Severe Storms, Straight-line Winds, Flooding, Landslides, and Mudslides	DR		Х	Х	Mar 27
IL – Severe Storm, Straight-line Winds, and Tornadoes	EM		Х		Apr 5
SBLI* - Severe Winter Storm and Flooding	DR		Х	Х	Apr 21
SBLI* – Severe Storm and Flooding	DR		Х	Х	Apr 21
AL – Severe Storm, Straight-line Winds, and Tornadoes	DR	Х	Х	Х	Apr 25
TN – Severe Storms, Straight-Line Winds, and Tornadoes	DR		X	Х	Apr 27

^{*}Soboba Band of Luiseño Indians





Recovery Support Functions (RSF)

		Recovery Outcomes
	Hous	ing: Adequate, resilient, accessible, and affordable housing
) g	1	All survivors whose primary residences were damaged or destroyed or were displaced by the disaster have returned and re-established residence in permanent housing within the affected community
Housing	2	Survivors can afford post-disaster permanent housing units within the affected community without post-disaster assistance
	3	Post-disaster permanent housing units in the affected community meet or exceed recognized residential codes and standards and incorporate recommended mitigation measures appropriate to the area's hazards (e.g., flooding, fire, high winds), or include resiliency measures

	Econ	omic: Sustainable, diversified and resilient economy
	1	Business activities are resumed and restored, including those local and marginalized businesses and major employers
Economic	2	Local and state government ability to facilitate and regulate business activities is restored
<u>6</u>	3	Tax base and revenue streams from businesses are restored
"	4	Communities have Comprehensive Economic Development Strategies that measures the recovery process
	5	Financial activities essential to credit and insurance coverage and flows are restored

	Com	nunity Recovery: Resilient recovery of SLTT communities
م	1	Community Conditions Assessment + Community Profiles
Recovery	2	Status of emergency plans, such as the Mitigation plan and Pre-Disaster Recovery Plan
	3	Community engagement and communication strategy is in place for long-term recovery plan or strategy
Community	4	Mitigation and recovery projects have been implemented
	5	Inclusive communications strategy developed for long-term recovery planning or strategy

SEPARTMENT OF THE SECOND SECON	FEMA

		Recovery Outcomes
	Infra	structure: Restored, modernized, hardened and resilient systems
	1	Power systems and fuel delivery services have been repaired, modernized, and strengthened for future disasters
ucture	2	Water systems, dams, levees, and service capacities have been repaired, modernized, and strengthened for future disasters
Infrastructure	3	Communication systems and services have been repaired, modernized, and strengthened against future disasters
ı	4	Public and private transportation systems, to include those supporting marginalized areas are repaired and reliable
	5	Government and PNP facilities have been repaired, modernized and strengthened for future disasters

	HSS	S: Sustainable and resilient health education and social service systems
Services	1	Households have safe drinking water and no hazardous and toxic materials
	2	Healthcare providers have resumed capacity to meet chronic or long-term health needs, as well as primary and emergency care
Social	3	Ensure survivors are provided necessary behavioral health and disaster case management services.
Health &	4	Social Assistance programs that support vulnerable populations, e.g., have resumed delivery of financial and other materiel support and services to vulnerable segments of the community's population
_	5	Schools are fully operational & providing full academic programs and can provide a safe, sanitary, and supportive environment

8	NCI	R: Restored, preserved, risk-resistant and resilient resources
Resources	1	Natural resources in the affected community, to include socially marginalized, have been restored to protect people and ecosystems
Cultural R	2	Resources associated with entertainment, education, recreation, and tourism have been repaired, and public accessibility restored
Natural Cult	3	Access to raw material and other commodities that sustain the local economy has been restored
	4	Sites and artifacts associated with the community's heritage and identity have been stabilized/protected, and public accessibility to these sites has been restored

Recovery Outcomes

Infrastructure: Restored, modernized, hardened and resilient systems

Outcome Indicator (I2): Impacted infrastructure is repaired, rebuilt, or built to enhance resiliency and mitigate future risks.

- City of War high SVI (0.90) and poverty levels (33.1%); former coal community with MHI of \$17,643; damages (roads, park, sewer) in small geographic area.
- Regional Planning & Development Council providing project management support for this impoverished community utilizing eligible FEMA funding.
- Targeted staff support to vulnerable county with frequent flooding; meet with applicant at their convenience.
- Civil Rights (CR) fully embedded with program staff; attended focused Applicant Briefing for PNPs and Houses of Worship; added CR messaging to RSM agenda.



Recovery Outcomes

Infrastructure: Restored, modernized, hardened and resilient systems

Outcome Indicator (I4): Public and private transportation systems, to include those supporting marginalized areas are repaired and reliable.

- City of War Vehicular and pedestrian bridges severely damaged by flood waters reduced access to city's post office and 23 homes creating a hardship for residents.
 - City's post office serves as the only food bank for residents within the community.
- Potential 406 Mitigation proposal to replace the walking bridge with a low-rise arch to place it above the Base Flood Elevation significantly reducing future damages.
- Mitigation proposals for bridges may prevent over \$1.4 million in future impacts.





Helping people before, during, and after disasters.



Scan to subscribe to this briefing.