

Michigan April 26, 2020

Mobility changes

This dataset is intended to help remediate the impact of COVID-19. It shouldn't be used for medical diagnostic, prognostic, or treatment purposes. It also isn't intended to be used for guidance on personal travel plans.

Each Community Mobility Report dataset is presented by location and highlights the percent change in visits to places like grocery stores and parks within a geographic area.

Location accuracy and the understanding of categorized places varies from region to region, so we don't recommend using this data to compare changes between countries, or between regions with different characteristics (e.g. rural versus urban areas).

We'll leave a region out of the report if we don't have statistically significant levels of data. To learn how we calculate these trends and preserve privacy, read About this data.

Retail & recreation

-42%

compared to baseline



Mobility trends for places like restaurants, cafes, shopping centers, theme parks, museums, libraries, and movie theaters.

Grocery & pharmacy

-19%

compared to baseline



Sun Apr 5

Sun Apr 26

-40%

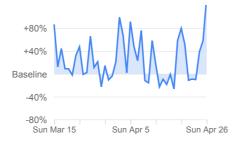
-80% Sun Mar 15

Mobility trends for places like grocery markets, food warehouses, farmers markets, specialty food shops, drug stores, and pharmacies.

Parks

+134%

compared to baseline

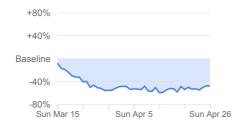


Mobility trends for places like national parks, public beaches, marinas, dog parks, plazas, and public gardens.

Transit stations

-48%

compared to baseline

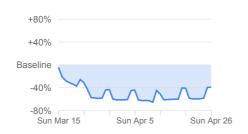


Mobility trends for places like public transport hubs such as subway, bus, and train stations.

Workplaces

-39%

compared to baseline

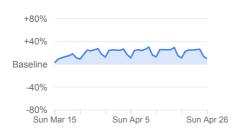


Mobility trends for places of work.

Residential

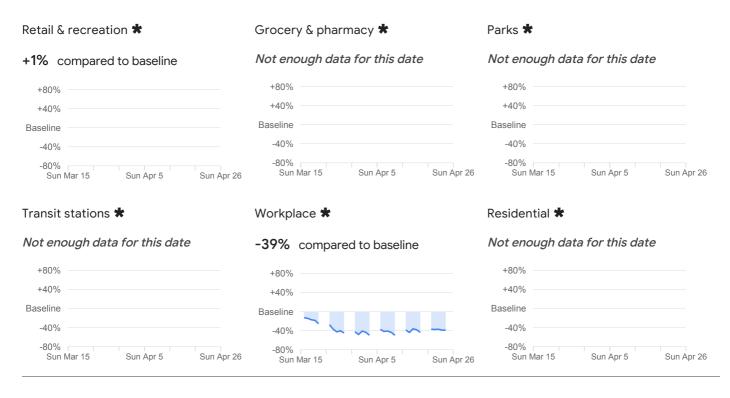
+9%

compared to baseline

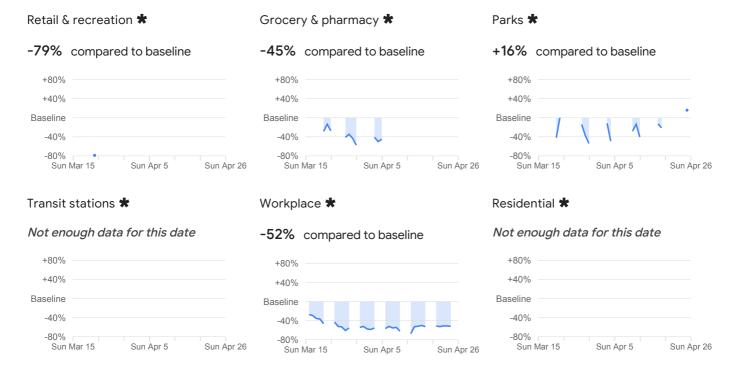


Mobility trends for places of residence.

Alcona County

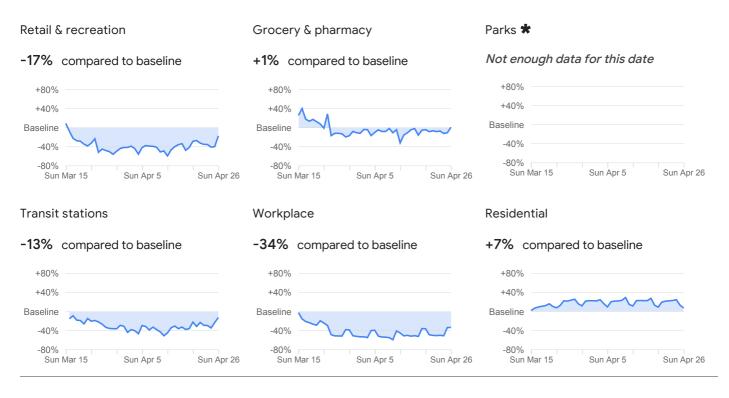


Alger County

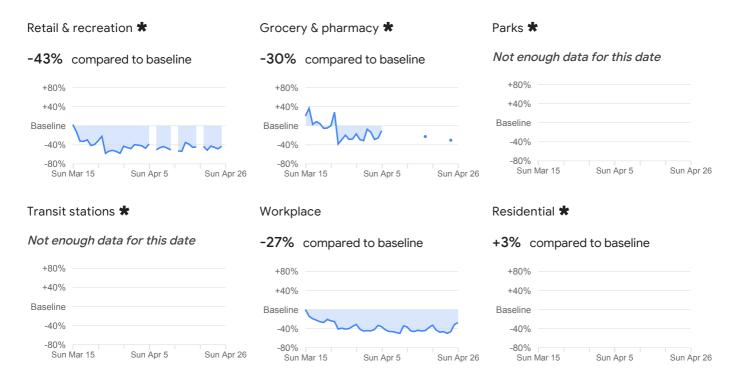


^{*} **Not enough data for this date**: Currently, there is not enough data to provide a complete analysis of this place. Google needs a significant volume of data to generate an aggregated and anonymous view of trends.

Allegan County

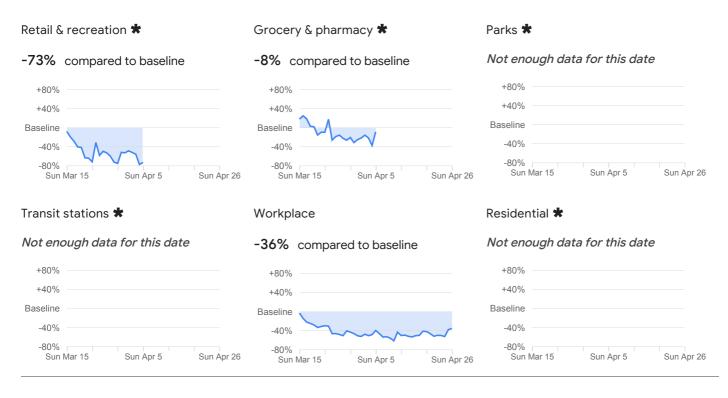


Alpena County

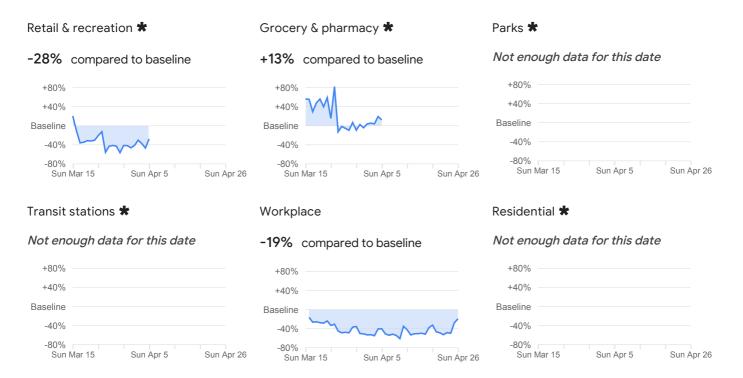


^{*} **Not enough data for this date**: Currently, there is not enough data to provide a complete analysis of this place. Google needs a significant volume of data to generate an aggregated and anonymous view of trends.

Antrim County

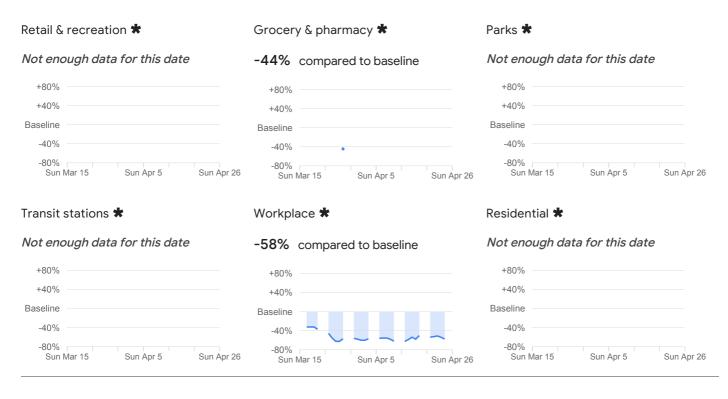


Arenac County

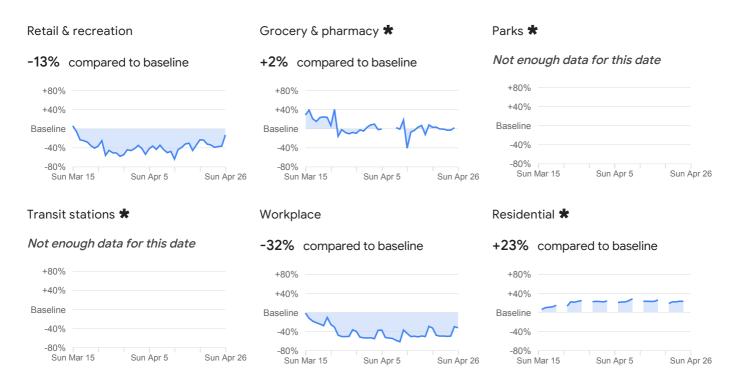


^{*} **Not enough data for this date**: Currently, there is not enough data to provide a complete analysis of this place. Google needs a significant volume of data to generate an aggregated and anonymous view of trends.

Baraga County

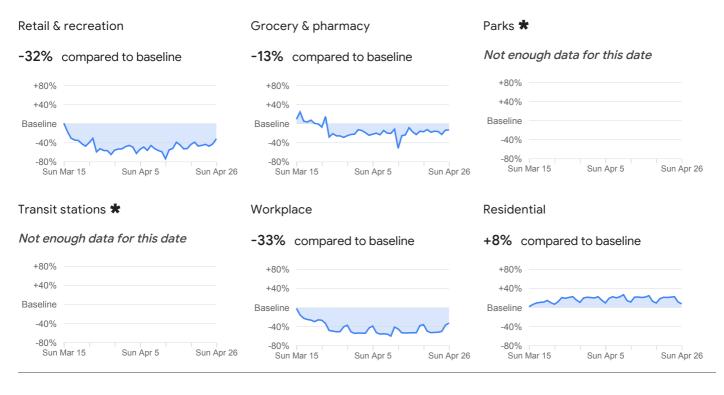


Barry County

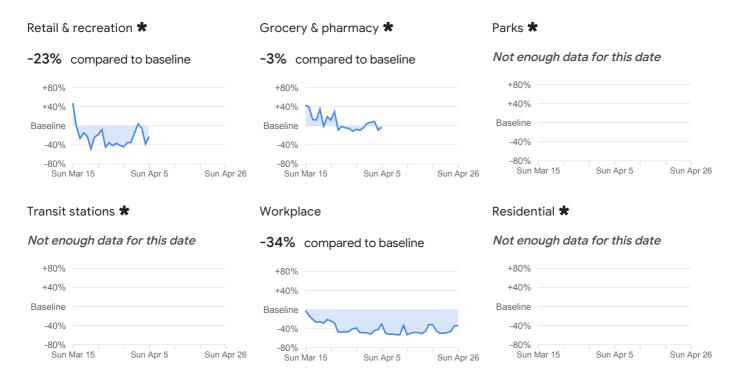


^{*} **Not enough data for this date**: Currently, there is not enough data to provide a complete analysis of this place. Google needs a significant volume of data to generate an aggregated and anonymous view of trends.

Bay County

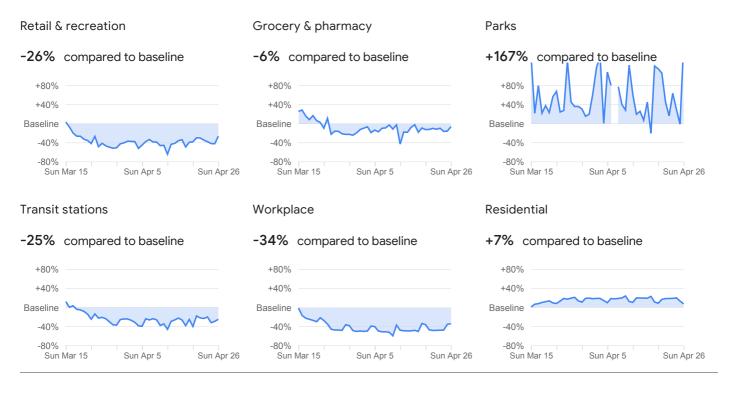


Benzie County

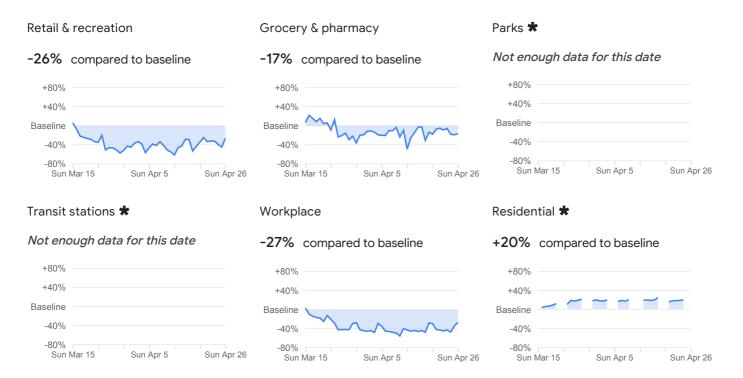


^{*} **Not enough data for this date**: Currently, there is not enough data to provide a complete analysis of this place. Google needs a significant volume of data to generate an aggregated and anonymous view of trends.

Berrien County

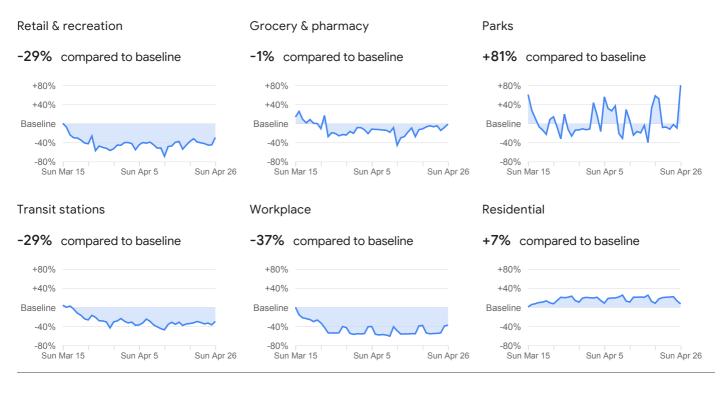


Branch County

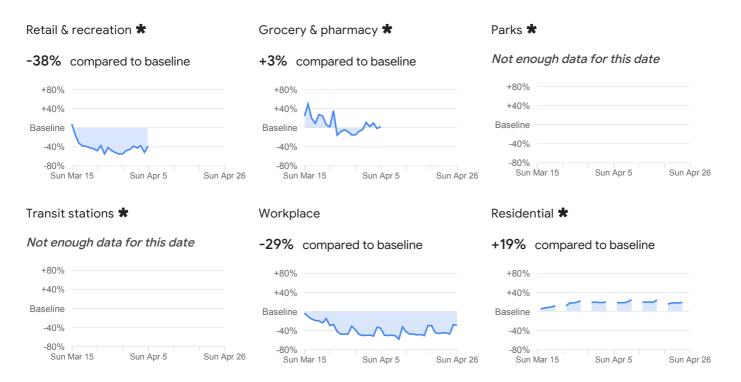


^{*} **Not enough data for this date**: Currently, there is not enough data to provide a complete analysis of this place. Google needs a significant volume of data to generate an aggregated and anonymous view of trends.

Calhoun County

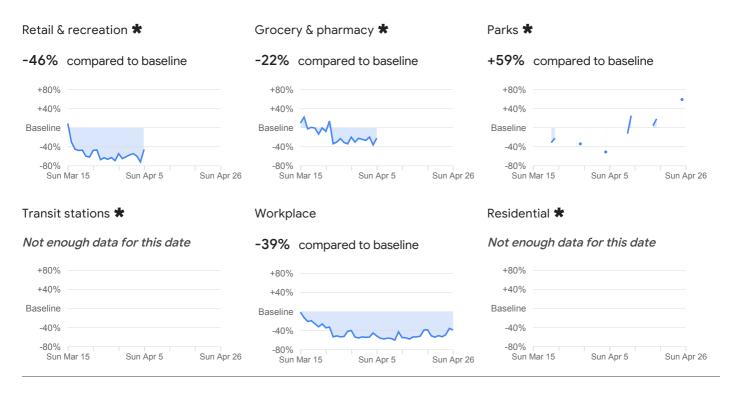


Cass County

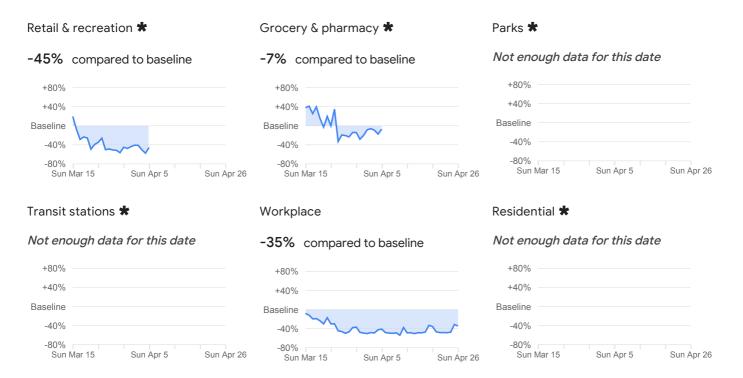


^{*} **Not enough data for this date**: Currently, there is not enough data to provide a complete analysis of this place. Google needs a significant volume of data to generate an aggregated and anonymous view of trends.

Charlevoix County

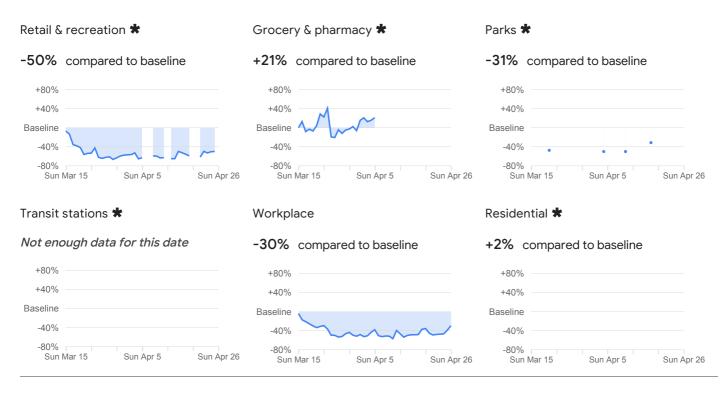


Cheboygan County

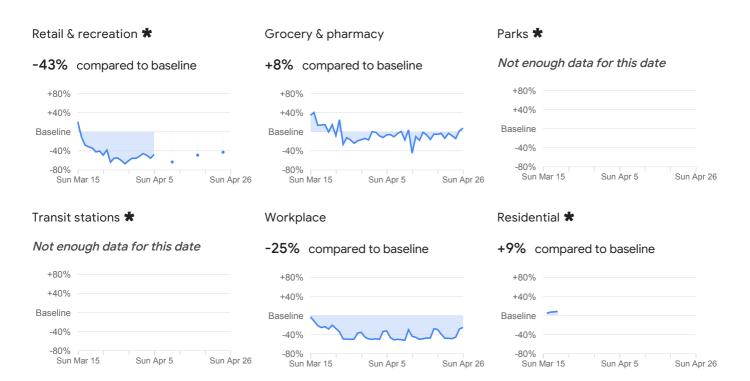


^{*} **Not enough data for this date**: Currently, there is not enough data to provide a complete analysis of this place. Google needs a significant volume of data to generate an aggregated and anonymous view of trends.

Chippewa County

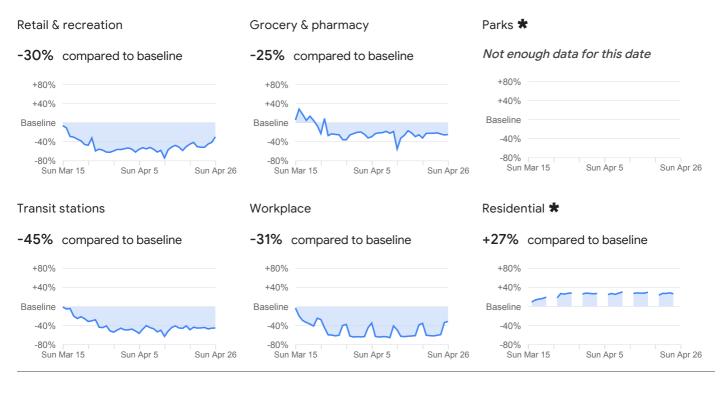


Clare County

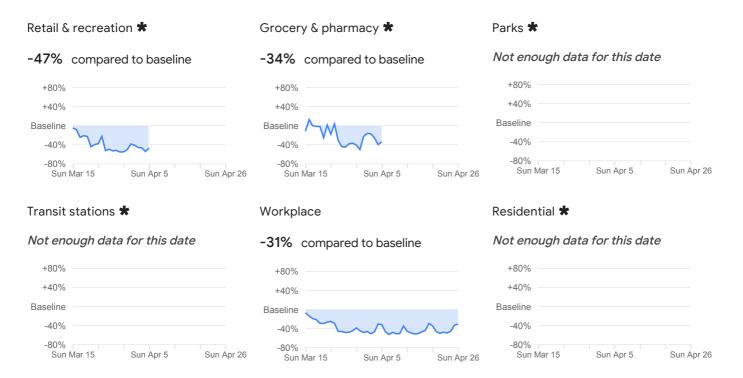


^{*} **Not enough data for this date**: Currently, there is not enough data to provide a complete analysis of this place. Google needs a significant volume of data to generate an aggregated and anonymous view of trends.

Clinton County

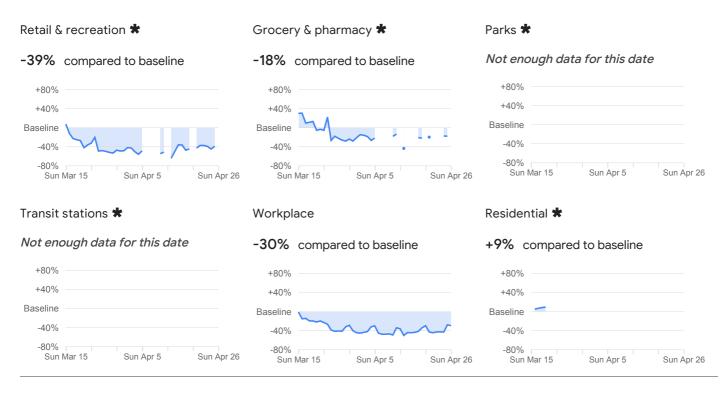


Crawford County

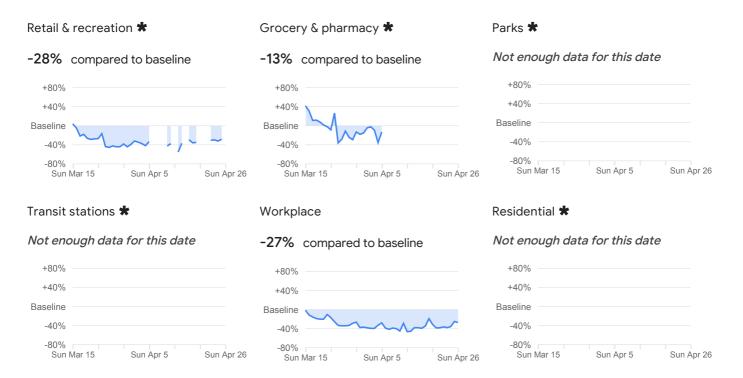


^{*} **Not enough data for this date**: Currently, there is not enough data to provide a complete analysis of this place. Google needs a significant volume of data to generate an aggregated and anonymous view of trends.

Delta County

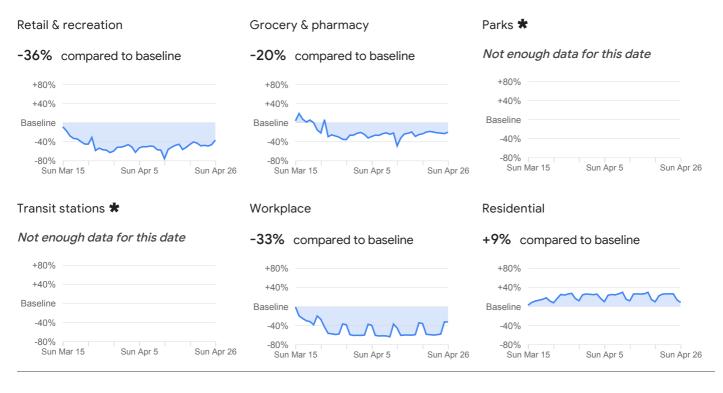


Dickinson County

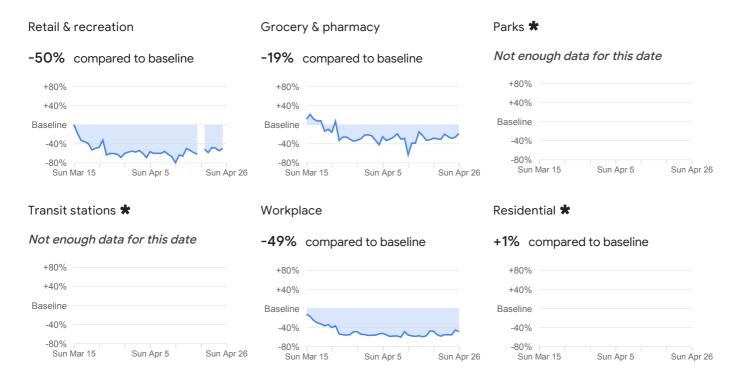


^{*} **Not enough data for this date**: Currently, there is not enough data to provide a complete analysis of this place. Google needs a significant volume of data to generate an aggregated and anonymous view of trends.

Eaton County

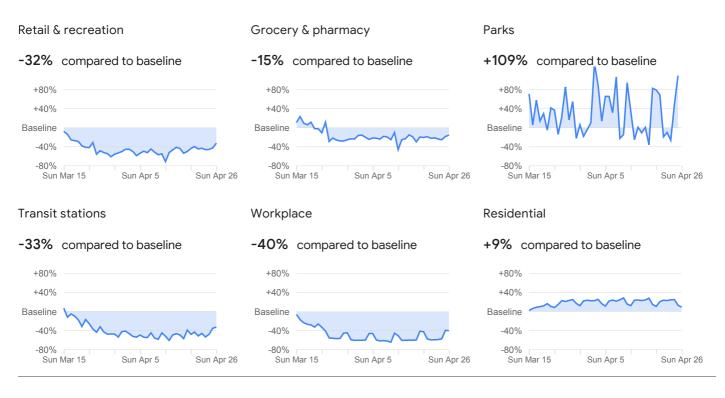


Emmet County

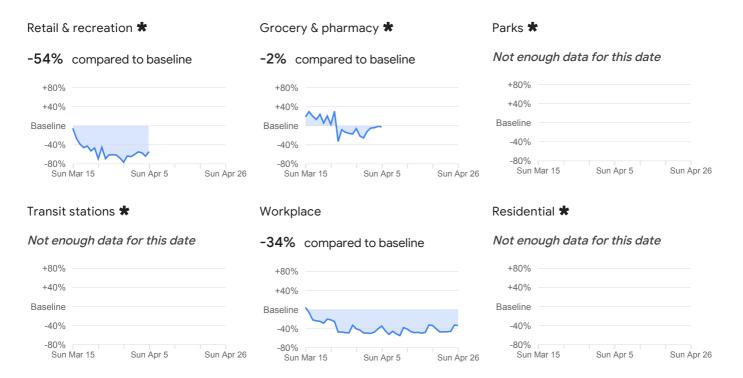


^{*} **Not enough data for this date**: Currently, there is not enough data to provide a complete analysis of this place. Google needs a significant volume of data to generate an aggregated and anonymous view of trends.

Genesee County

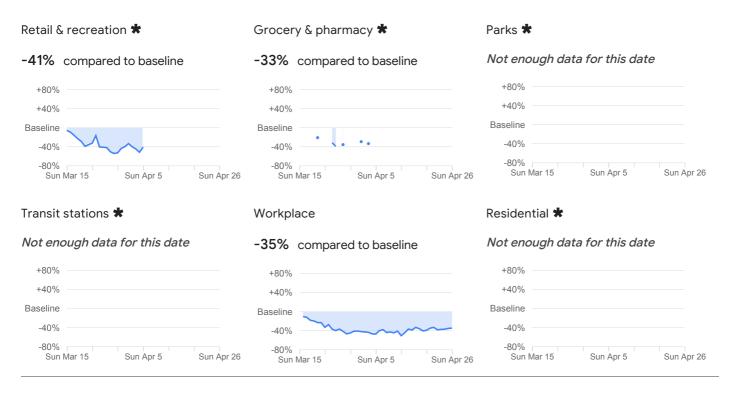


Gladwin County

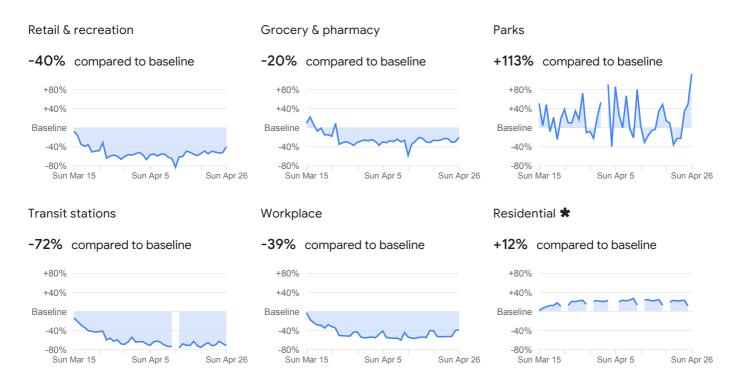


^{*} **Not enough data for this date**: Currently, there is not enough data to provide a complete analysis of this place. Google needs a significant volume of data to generate an aggregated and anonymous view of trends.

Gogebic County

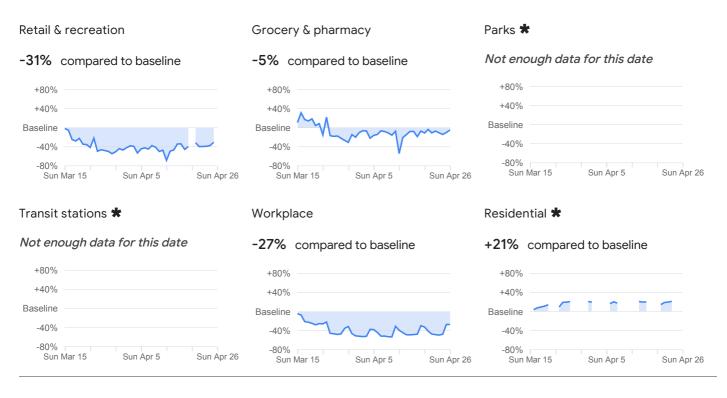


Grand Traverse County

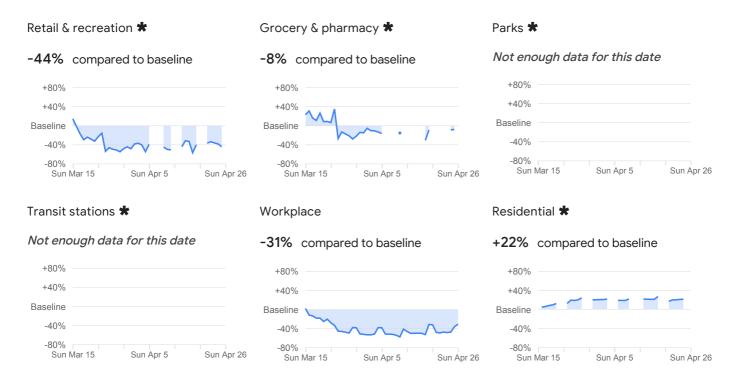


^{*} **Not enough data for this date**: Currently, there is not enough data to provide a complete analysis of this place. Google needs a significant volume of data to generate an aggregated and anonymous view of trends.

Gratiot County

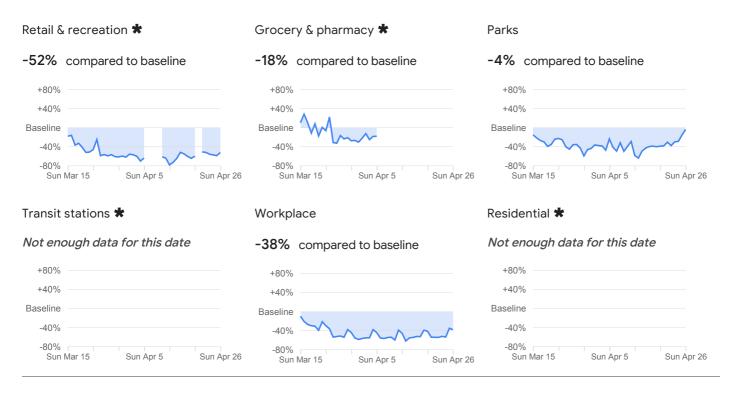


Hillsdale County

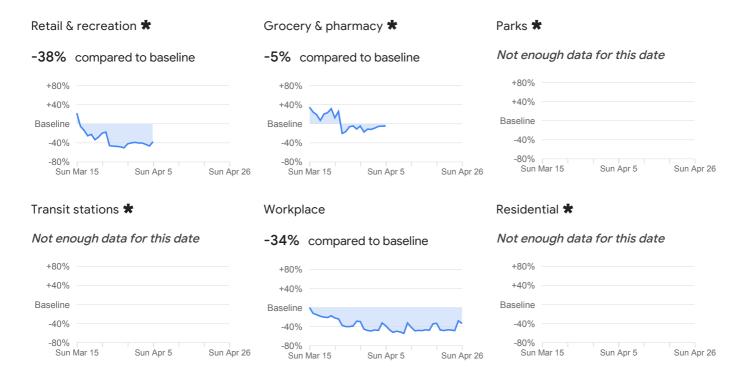


^{*} **Not enough data for this date**: Currently, there is not enough data to provide a complete analysis of this place. Google needs a significant volume of data to generate an aggregated and anonymous view of trends.

Houghton County

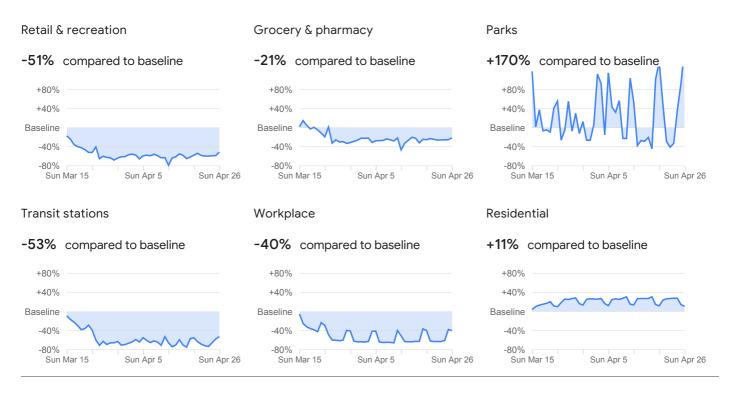


Huron County

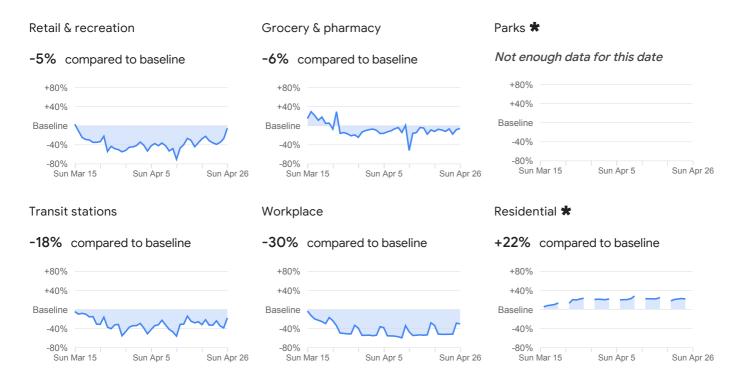


^{*} **Not enough data for this date**: Currently, there is not enough data to provide a complete analysis of this place. Google needs a significant volume of data to generate an aggregated and anonymous view of trends.

Ingham County

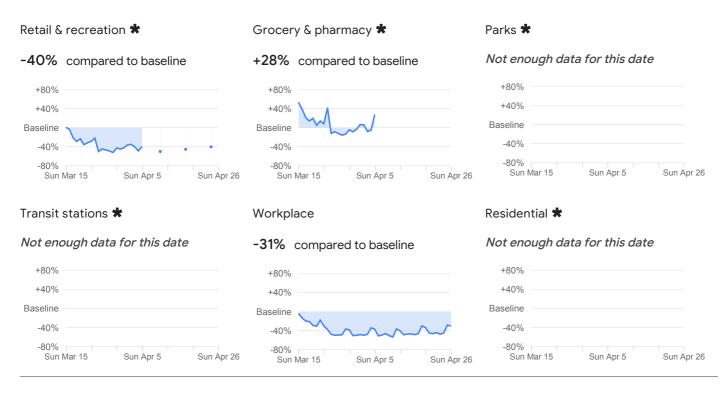


Ionia County

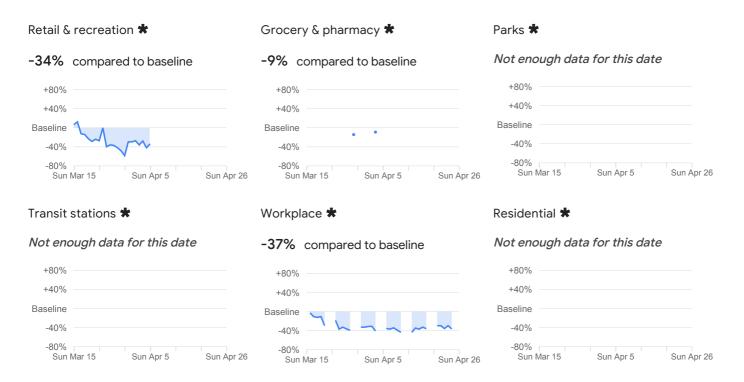


^{*} **Not enough data for this date**: Currently, there is not enough data to provide a complete analysis of this place. Google needs a significant volume of data to generate an aggregated and anonymous view of trends.

losco County

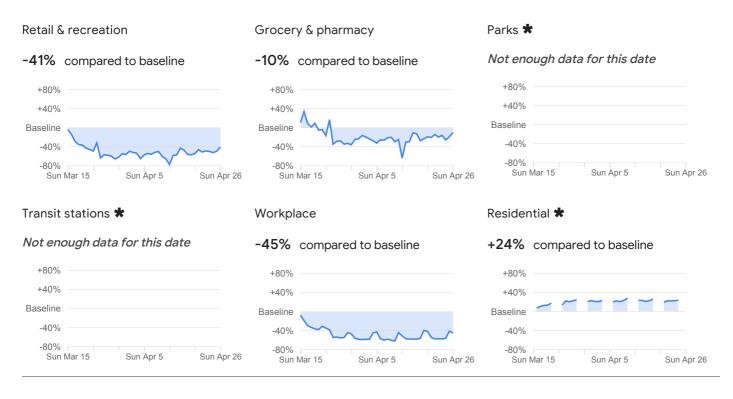


Iron County

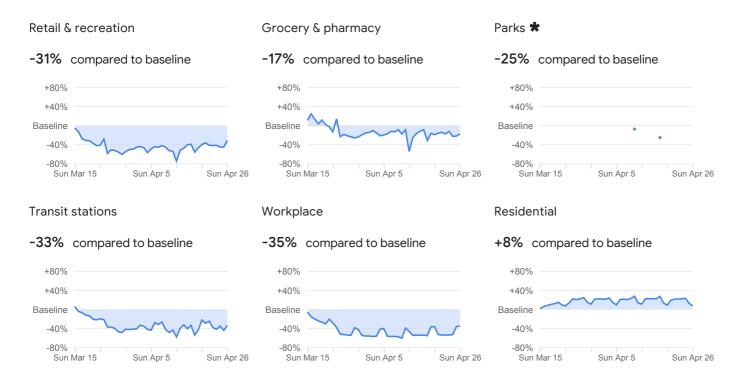


^{*} **Not enough data for this date**: Currently, there is not enough data to provide a complete analysis of this place. Google needs a significant volume of data to generate an aggregated and anonymous view of trends.

Isabella County

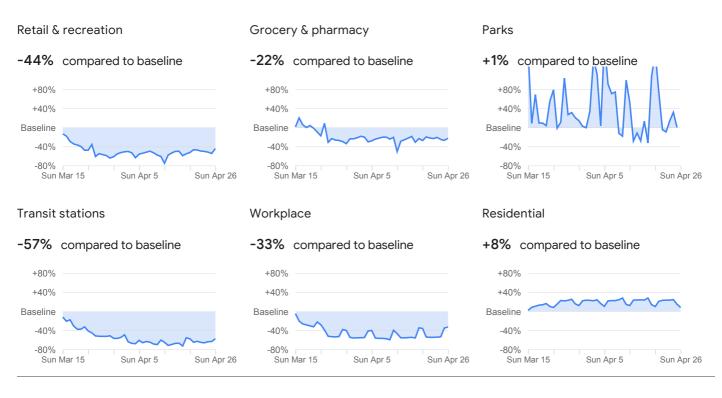


Jackson County

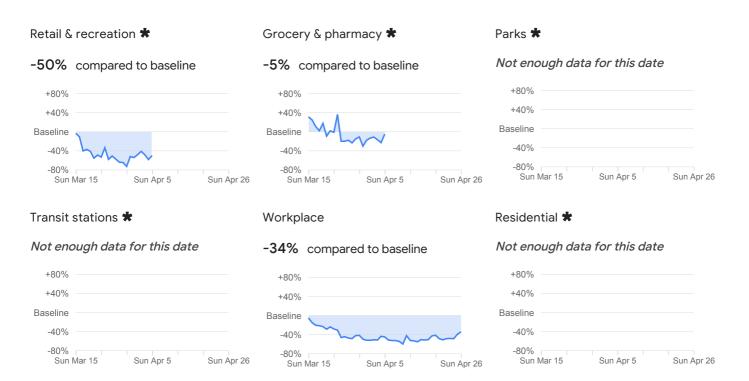


^{*} **Not enough data for this date**: Currently, there is not enough data to provide a complete analysis of this place. Google needs a significant volume of data to generate an aggregated and anonymous view of trends.

Kalamazoo County

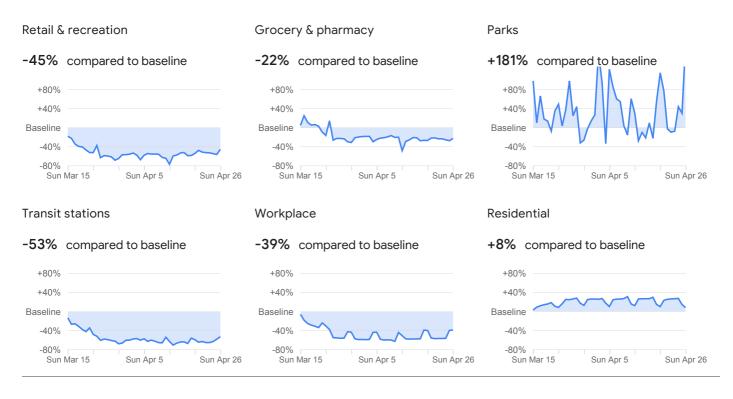


Kalkaska County

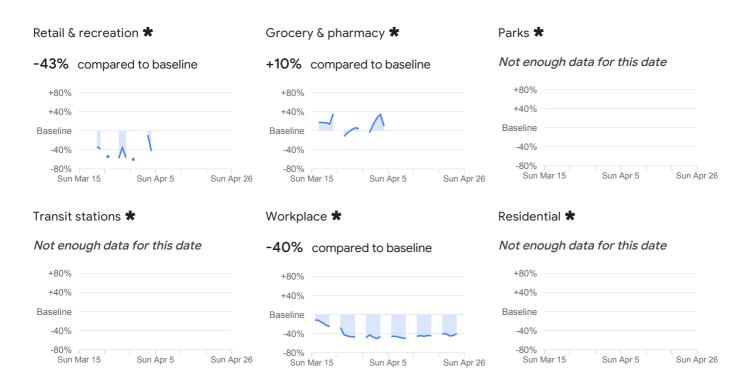


^{*} **Not enough data for this date**: Currently, there is not enough data to provide a complete analysis of this place. Google needs a significant volume of data to generate an aggregated and anonymous view of trends.

Kent County

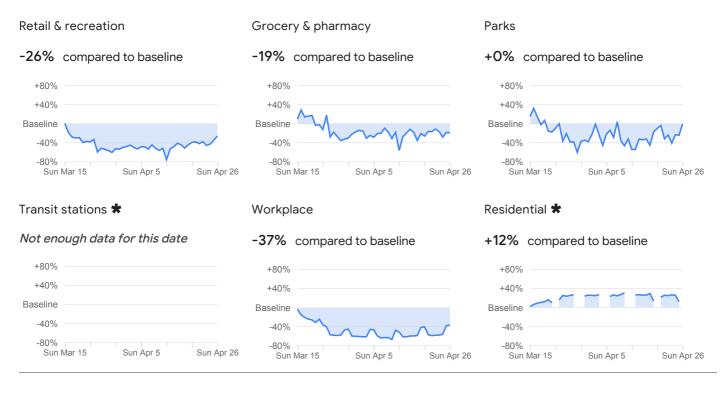


Lake County

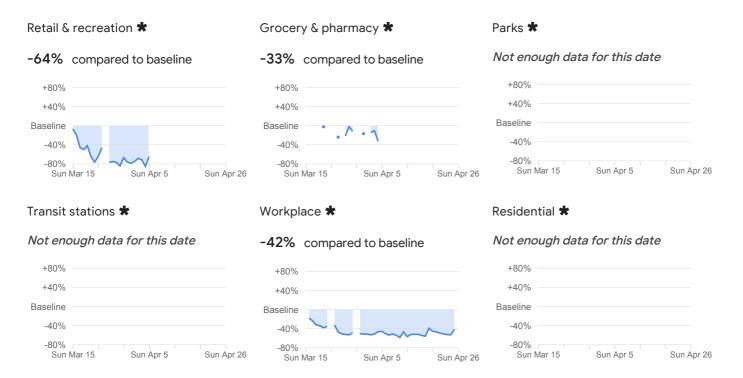


^{*} **Not enough data for this date**: Currently, there is not enough data to provide a complete analysis of this place. Google needs a significant volume of data to generate an aggregated and anonymous view of trends.

Lapeer County

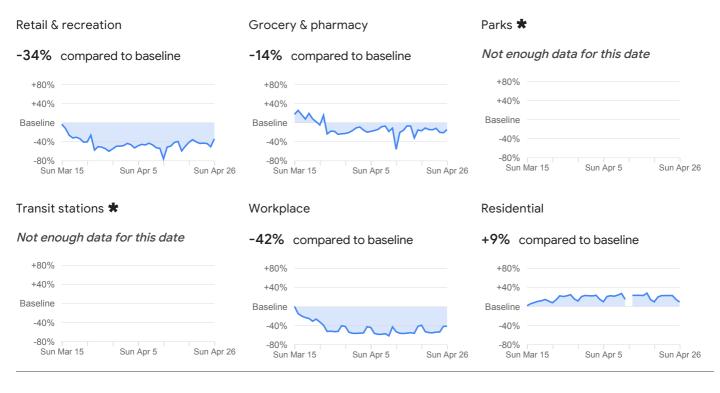


Leelanau County

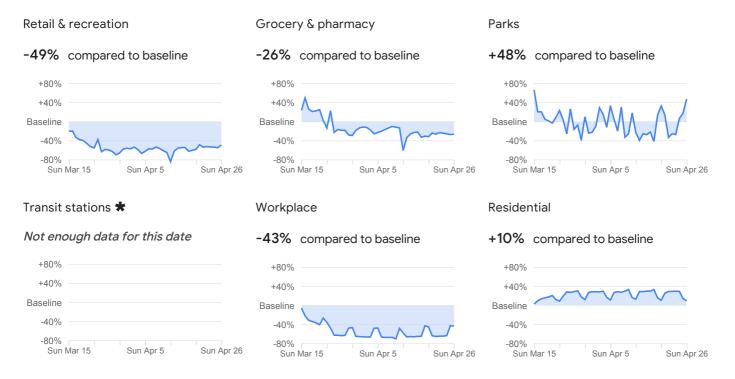


^{*} **Not enough data for this date**: Currently, there is not enough data to provide a complete analysis of this place. Google needs a significant volume of data to generate an aggregated and anonymous view of trends.

Lenawee County

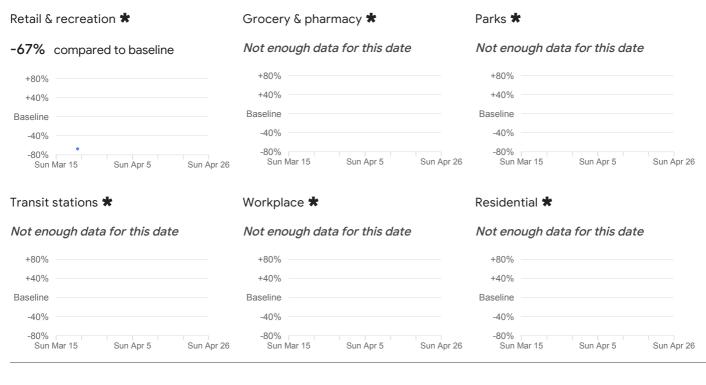


Livingston County

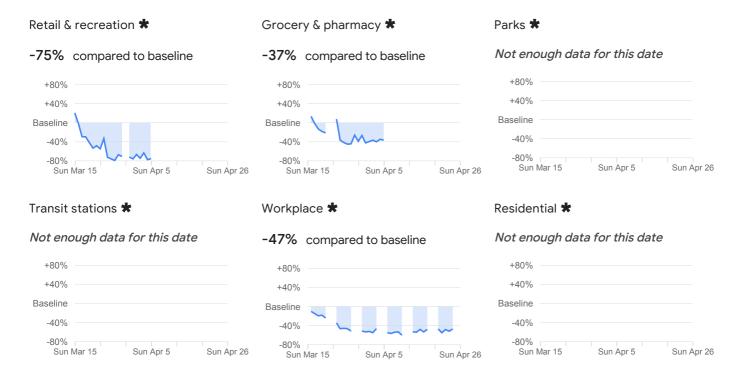


^{*} **Not enough data for this date**: Currently, there is not enough data to provide a complete analysis of this place. Google needs a significant volume of data to generate an aggregated and anonymous view of trends.

Luce County

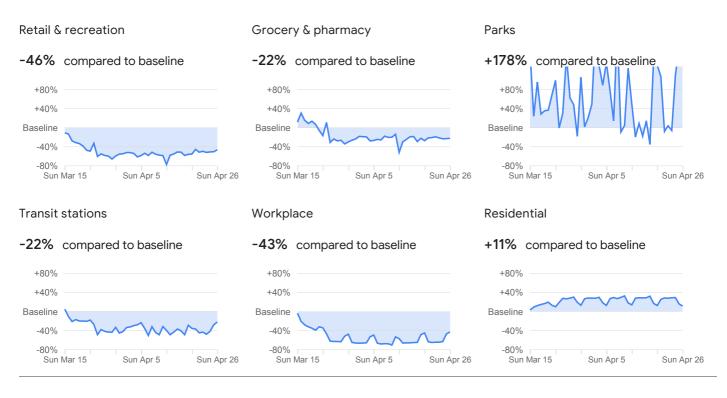


Mackinac County

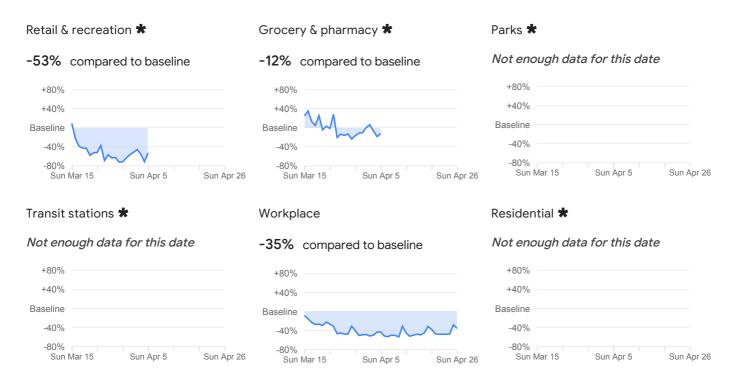


^{*} **Not enough data for this date**: Currently, there is not enough data to provide a complete analysis of this place. Google needs a significant volume of data to generate an aggregated and anonymous view of trends.

Macomb County

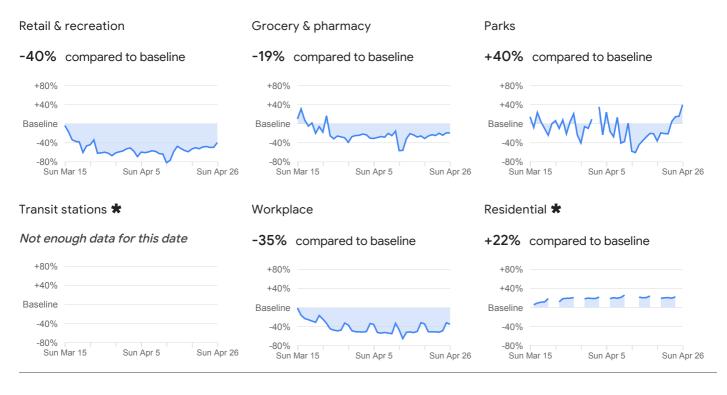


Manistee County

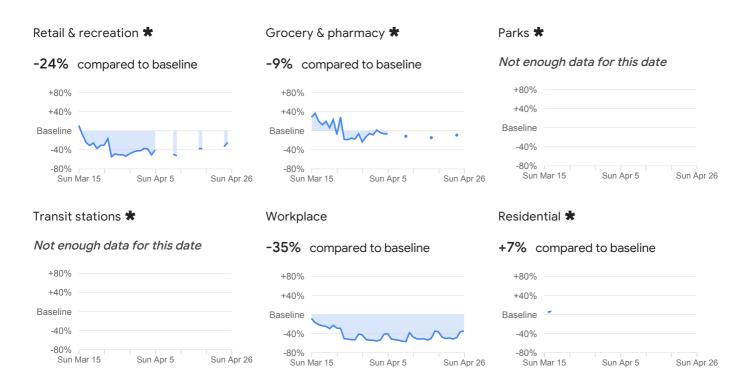


^{*} **Not enough data for this date**: Currently, there is not enough data to provide a complete analysis of this place. Google needs a significant volume of data to generate an aggregated and anonymous view of trends.

Marquette County

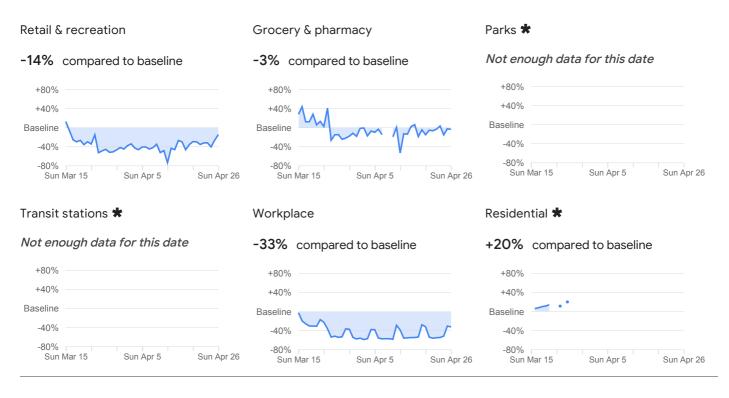


Mason County

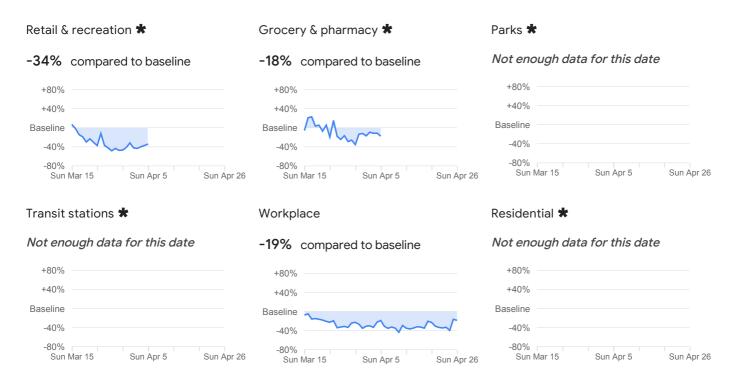


^{*} **Not enough data for this date**: Currently, there is not enough data to provide a complete analysis of this place. Google needs a significant volume of data to generate an aggregated and anonymous view of trends.

Mecosta County

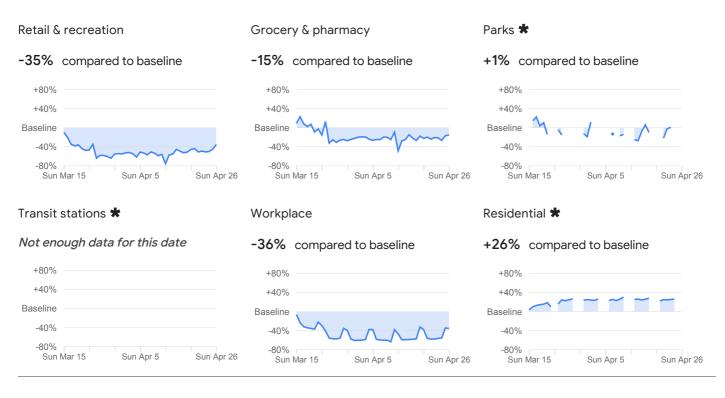


Menominee County

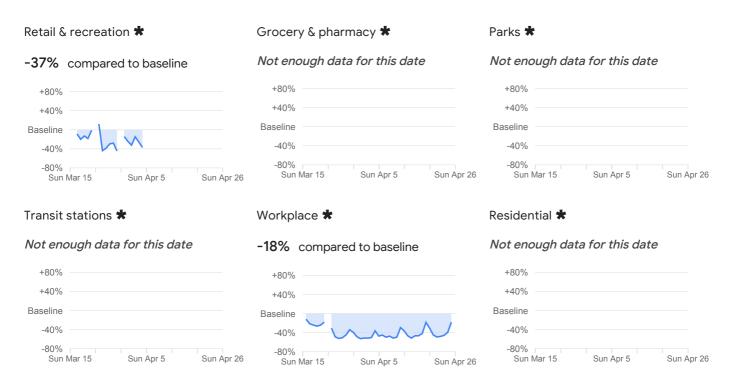


^{*} **Not enough data for this date**: Currently, there is not enough data to provide a complete analysis of this place. Google needs a significant volume of data to generate an aggregated and anonymous view of trends.

Midland County



Missaukee County

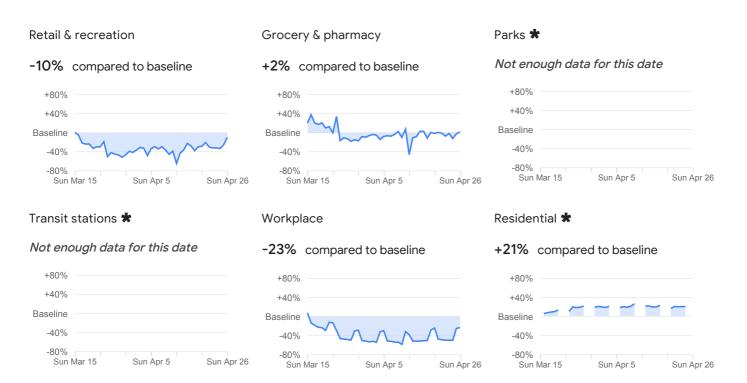


^{*} **Not enough data for this date**: Currently, there is not enough data to provide a complete analysis of this place. Google needs a significant volume of data to generate an aggregated and anonymous view of trends.

Monroe County

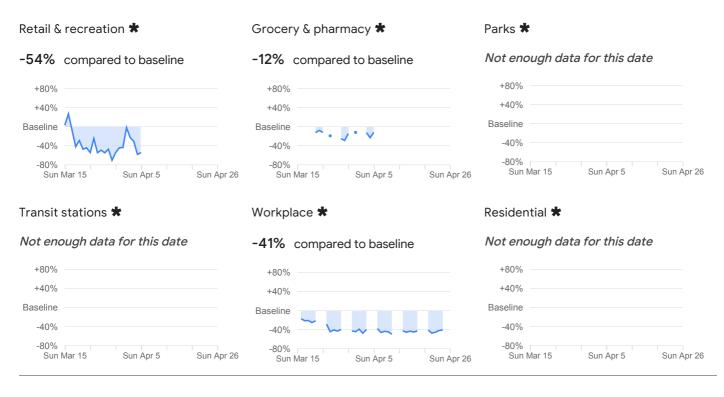


Montcalm County

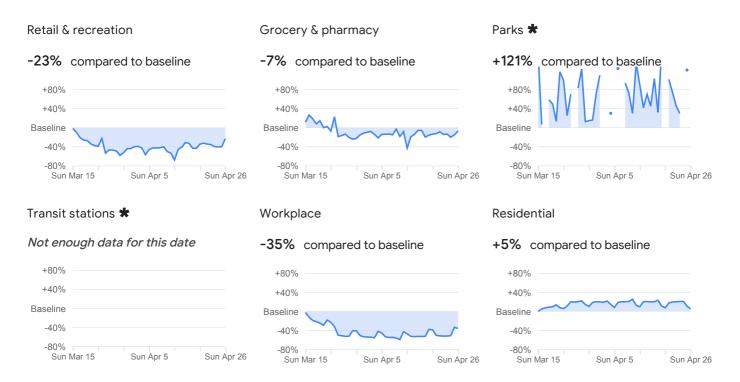


^{*} **Not enough data for this date**: Currently, there is not enough data to provide a complete analysis of this place. Google needs a significant volume of data to generate an aggregated and anonymous view of trends.

Montmorency County

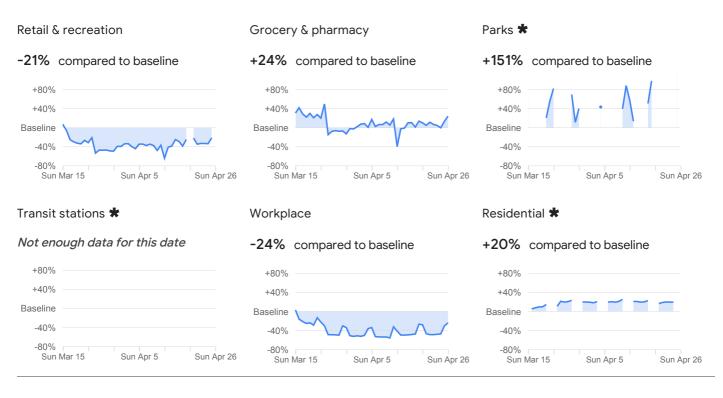


Muskegon County

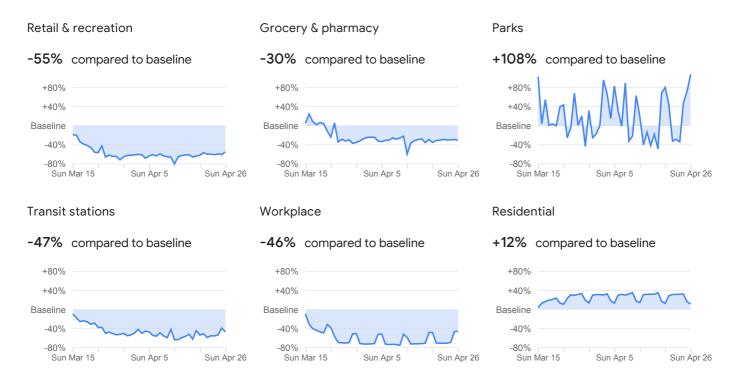


^{*} **Not enough data for this date**: Currently, there is not enough data to provide a complete analysis of this place. Google needs a significant volume of data to generate an aggregated and anonymous view of trends.

Newaygo County

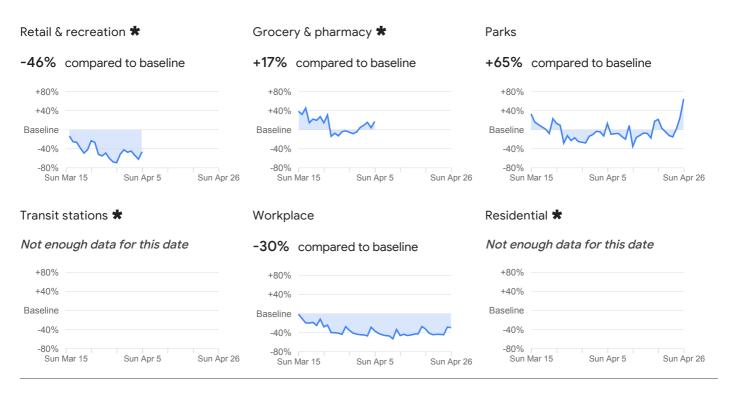


Oakland County

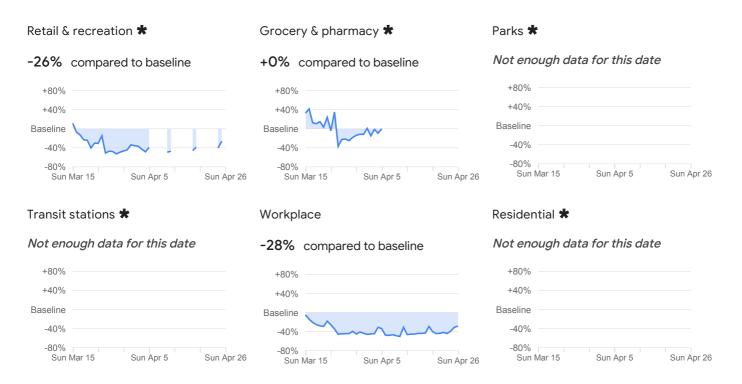


^{*} **Not enough data for this date**: Currently, there is not enough data to provide a complete analysis of this place. Google needs a significant volume of data to generate an aggregated and anonymous view of trends.

Oceana County

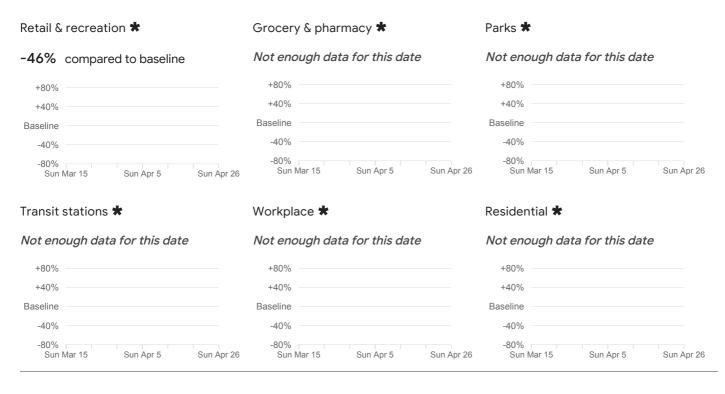


Ogemaw County

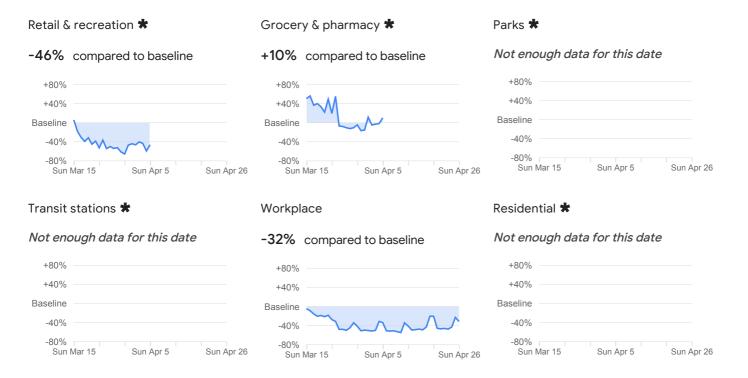


^{*} **Not enough data for this date**: Currently, there is not enough data to provide a complete analysis of this place. Google needs a significant volume of data to generate an aggregated and anonymous view of trends.

Ontonagon County

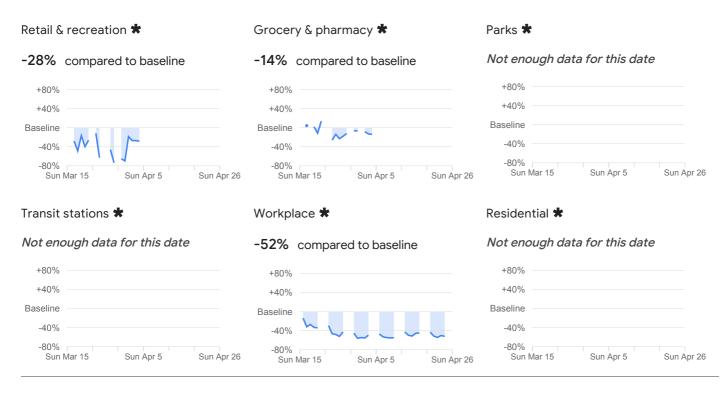


Osceola County

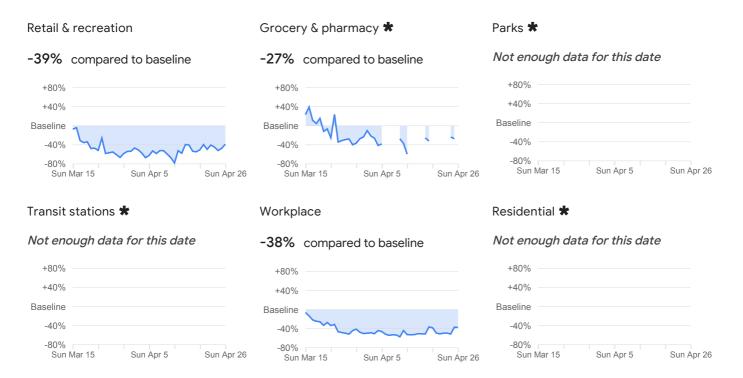


^{*} **Not enough data for this date**: Currently, there is not enough data to provide a complete analysis of this place. Google needs a significant volume of data to generate an aggregated and anonymous view of trends.

Oscoda County

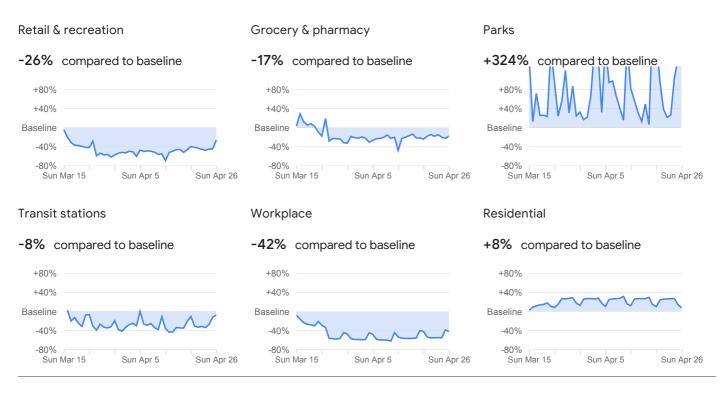


Otsego County

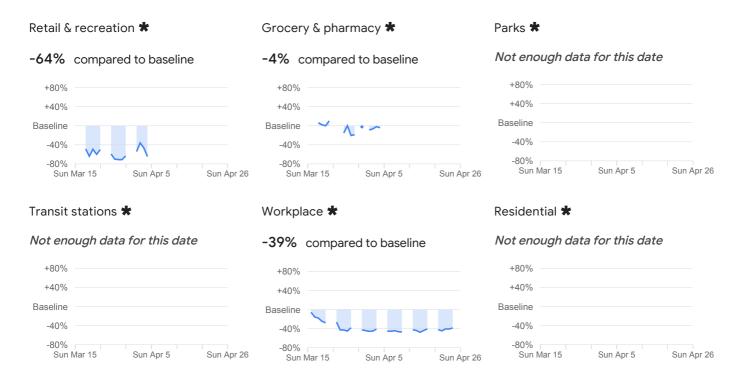


^{*} **Not enough data for this date**: Currently, there is not enough data to provide a complete analysis of this place. Google needs a significant volume of data to generate an aggregated and anonymous view of trends.

Ottawa County

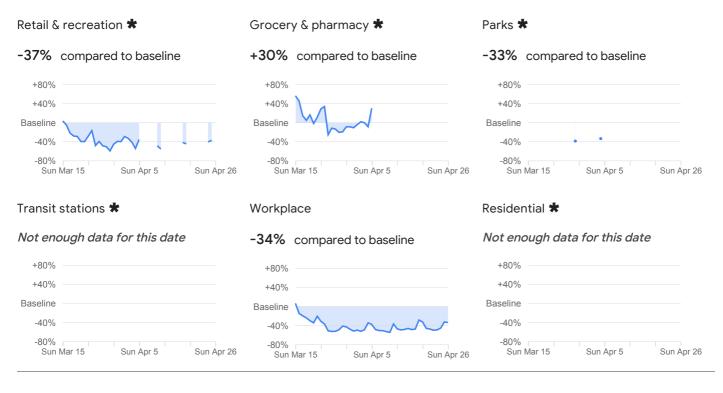


Presque Isle County

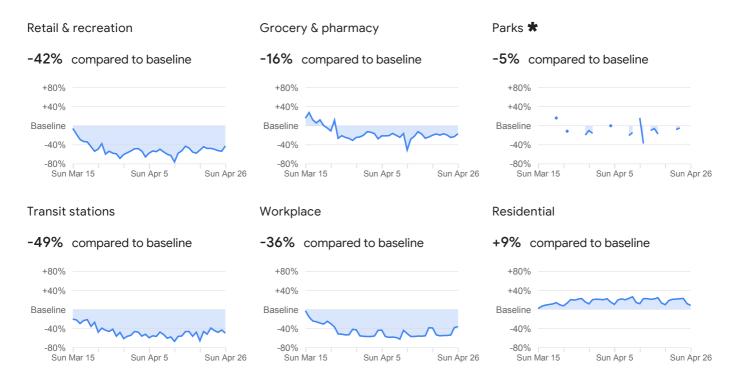


^{*} **Not enough data for this date**: Currently, there is not enough data to provide a complete analysis of this place. Google needs a significant volume of data to generate an aggregated and anonymous view of trends.

Roscommon County

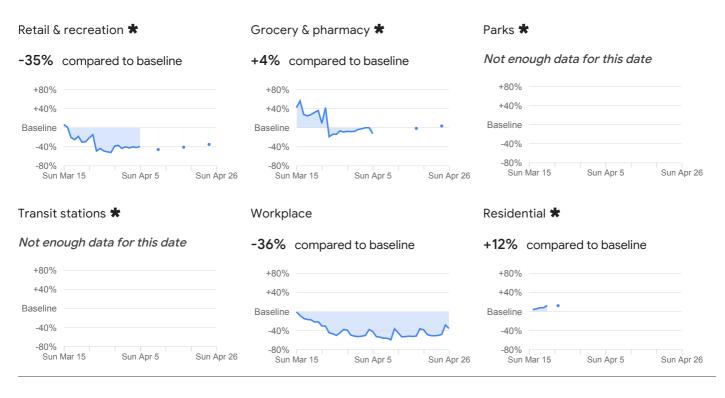


Saginaw County

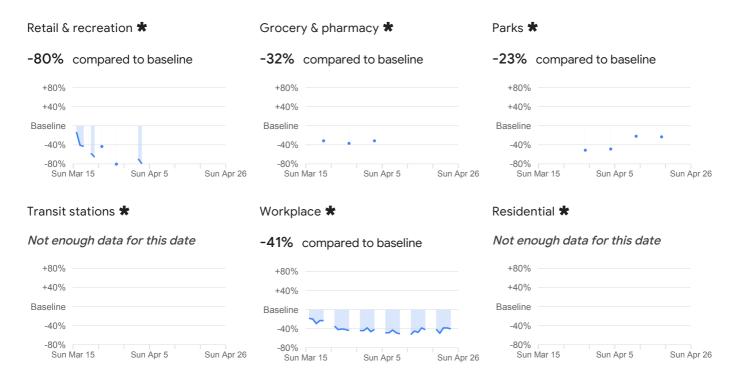


^{*} **Not enough data for this date**: Currently, there is not enough data to provide a complete analysis of this place. Google needs a significant volume of data to generate an aggregated and anonymous view of trends.

Sanilac County

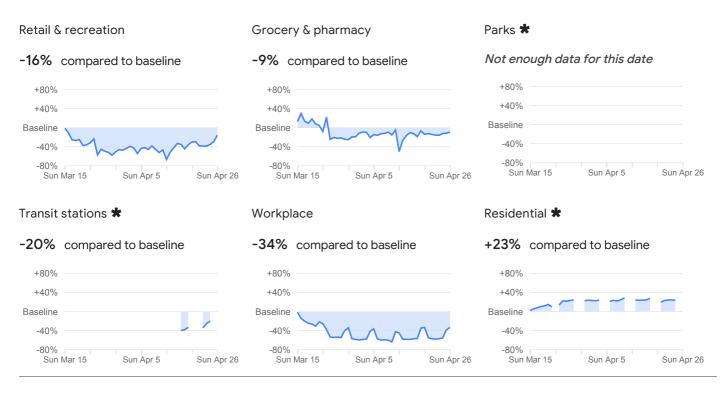


Schoolcraft County

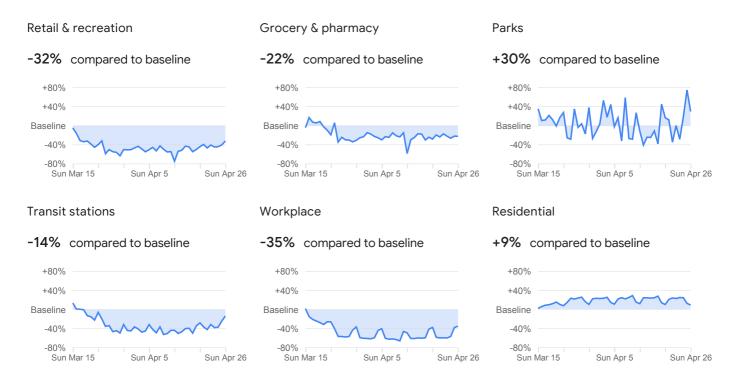


^{*} **Not enough data for this date**: Currently, there is not enough data to provide a complete analysis of this place. Google needs a significant volume of data to generate an aggregated and anonymous view of trends.

Shiawassee County

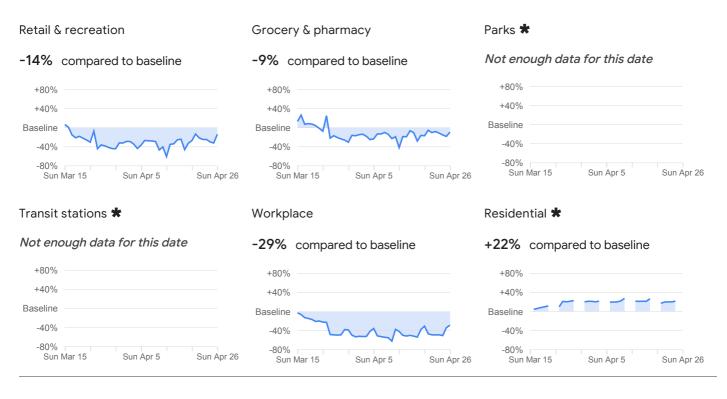


St. Clair County

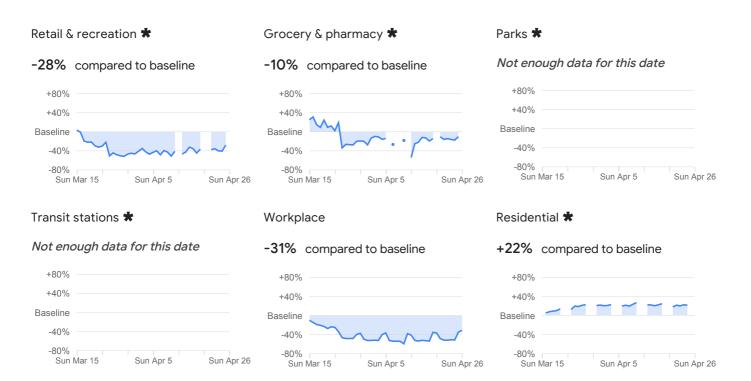


^{*} **Not enough data for this date**: Currently, there is not enough data to provide a complete analysis of this place. Google needs a significant volume of data to generate an aggregated and anonymous view of trends.

St. Joseph County

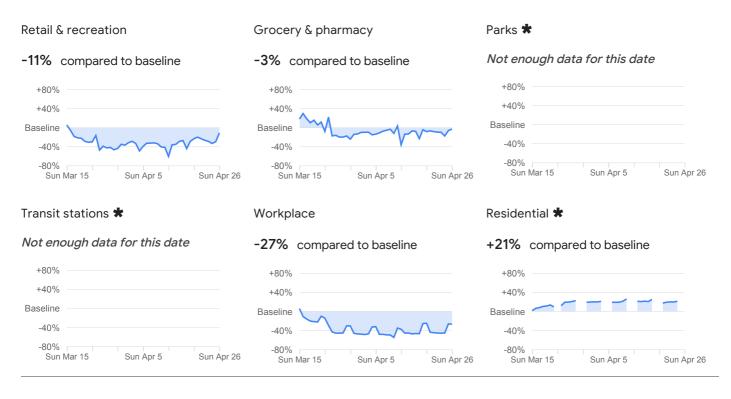


Tuscola County

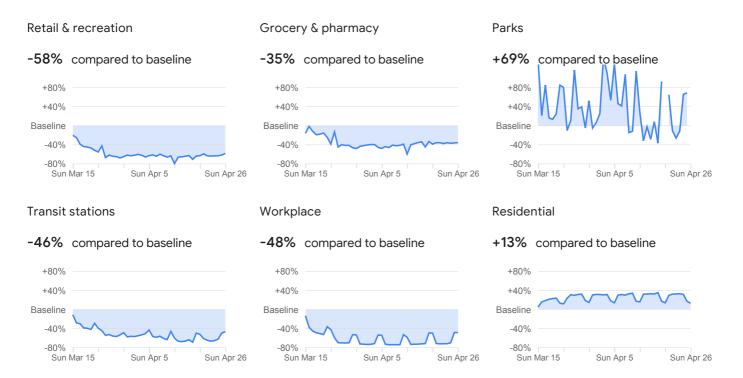


^{*} **Not enough data for this date**: Currently, there is not enough data to provide a complete analysis of this place. Google needs a significant volume of data to generate an aggregated and anonymous view of trends.

Van Buren County

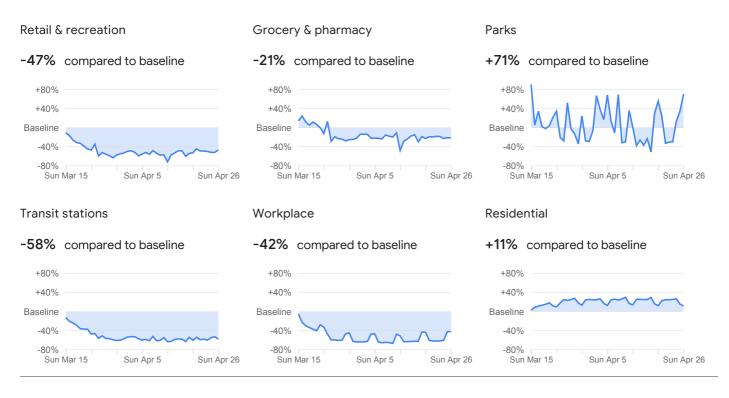


Washtenaw County

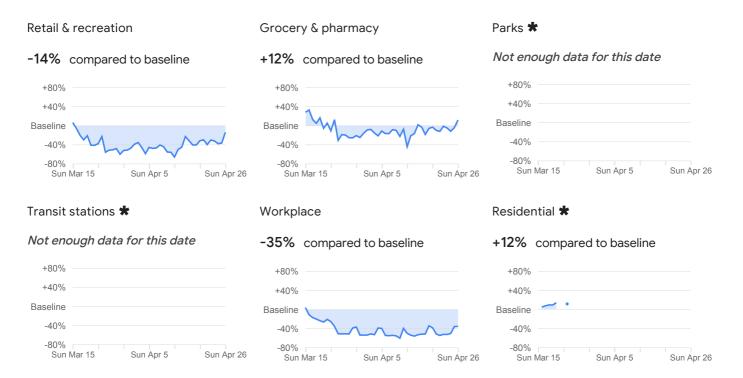


^{*} **Not enough data for this date**: Currently, there is not enough data to provide a complete analysis of this place. Google needs a significant volume of data to generate an aggregated and anonymous view of trends.

Wayne County



Wexford County



^{*} **Not enough data for this date**: Currently, there is not enough data to provide a complete analysis of this place. Google needs a significant volume of data to generate an aggregated and anonymous view of trends.

About this data

These reports show how visits and length of stay at different places change compared to a baseline. We calculate these changes using the same kind of aggregated and anonymized data used to show popular times for places in Google Maps.

Changes for each day are compared to a baseline value for that day of the week:

- The baseline is the *median* value, for the corresponding day of the week, during the 5-week period Jan 3-Feb 6, 2020.
- The reports show trends over several weeks with the most recent data representing approximately 2-3 days ago—this is how long it takes to produce the reports.

What data is included in the calculation depends on user settings, connectivity, and whether it meets our privacy threshold. If the privacy threshold isn't met (when somewhere isn't busy enough to ensure anonymity) we don't show a change for the day.

We include categories that are useful to social distancing efforts as well as access to essential services.

We calculate these insights based on data from users who have opted-in to Location History for their Google Account, so the data represents a sample of our users. As with all samples, this may or may not represent the exact behavior of a wider population.

Preserving privacy

These reports were developed to be helpful while adhering to our stringent privacy protocols and protecting people's privacy. No personally identifiable information, like an individual's location, contacts or movement, is made available at any point.

Insights in these reports are created with aggregated, anonymized sets of data from users who have turned on the Location History setting, which is off by default. People who have Location History turned on can choose to turn it off at any time from their Google Account and can always delete Location History data directly from their Timeline.

These reports are powered by the same world-class anonymization technology that we use in our products every day and that keep your activity data private and secure. These reports use differential privacy, which adds artificial noise to our datasets enabling high quality results without identifying any individual person. These privacy-preserving protections also ensure that the absolute number of visits isn't shared.

To get the latest report, visit google.com/covid19/mobility